APPENDIX C

CULTURAL RESOURCES

DUDEK-A

Cultural Resource Assessment

Cultural Resources Technical Report

5261 Arlington Avenue, Riverside, California

JUNE 2023

Prepared for:

RIVERSIDE PROPERTY OWNER LLC.

136 Calle de Los Molinos San Clemente, CA 92672 Contact: Jamie Chapman

Prepared by:



38 N Marengo Ave Pasadena, CA 91101 Heather McDaniel McDevitt, MA, RPA; Adrian Gusick, BA; Caitlin Greeley, MA; Claire Cancilla, MSHP; and Sarah Corder, MFA



Table of Contents

SEC	CTION		PAGE NO.			
Exec	cutive Sur	mmary	1			
1	Intro	Introduction				
	1.1	Project Location				
	1.2	Current Setting	4			
	1.3	Project Description	5			
	1.4	Project Personnel	6			
2	Regu	Regulatory Setting				
	2.1	Federal	11			
	2.2	State	12			
	2.3	Local	16			
3	Envir	onmental Setting	19			
4	Rese	arch and Field Methodology	23			
	4.1	CHRIS Records Search	23			
	4.2.	Review of Academic Literature	26			
	4.3	Native American Coordination	27			
	4.4	Building Development and Archival Background Research	28			
	4.5	Pedestrian Survey	33			
5	Archi	tectural Description	35			
6	Defin	ition of Area History	41			
	6.1	Prehistoric Overview	41			
	6.2	Ethnographic Overview	43			
	6.3	Historic Period Overview	48			
7	State	ment of Significance	55			
	7.1	Architectural Style: Mid-Century Modern (1940-1975)	55			
	7.2	Postwar Department Store Typology	56			
	7.3	Sears Building Architect: Charles Luckman	57			
8	Evalu	ation of Significance	59			
	8.1	NRHP/CRHR Statement of Significance	59			
9	Discu	ssion of Potential Impacts	64			
	9.1	Archaeological Impacts Assessment	65			
	9.2	Built Environment Impacts Assessment	66			
	9.3	Management Recommendations	66			



10	Summary of Findings	71
11	Sources	73
TABL	LES	
Table 2	1. Summary of Subsurface Exploratory Borings — Alta California Geotechnical, Inc	. 202021
Table 2	2. Previously Conducted Cultural Resources Investigations Within 0.5-Mile of the	Project Site23
Table 3	3. Previously Recorded Cultural Resources Within 0.5-Mile of the Project Site	25
Table 4	4. Building Permits for 5261 Arlington Avenue	29
Table 5	5. Historical Topographic Map Review of the Project Site	31
Table 6	6. Historical Aerial Photograph Review of the Project Site	33
EXHI	IBITS	
Exhibit	it 1. Subsurface exploratory boring locations	20
Exhibit	it 2. 1938 Kirkman-Harriman Historical Map	27
Exhibit	it 3. Primary (south) elevation, view looking northwest	36
Exhibit	it 4. Rear (north) and side (west) elevations, view looking southeast	37
Exhibit	it 5. Primary (south) elevation of Auto Center, view looking north	38
Exhibit	it 6. Side (west) and primary (south) elevations of Auto Center, view looking northe	ast39
Exhibit	it 7. 1963 architect's rendering of the subject property	54
FIGU	JRES	
Figure	e 1. Project Location	7
Figure	e 2. Project Site	9
APPE	ENDICES	
Α	Confidential CHRIS Records Search Results	
В	Confidential NAHC SLF Search Results	
С	Previous Evaluation	



D

DPR Form for 5261 Arlington Avenue

Executive Summary

Dudek was retained by Riverside Property Owner LLC to conduct a cultural resources inventory and evaluation report for the 5261 Arlington Avenue Project (Project) located in the City of Riverside, California. The Project involves the demolition of the Sears department store and auto center building located at 5261 Arlington Avenue, Assessor's Parcel Number (APN) 226-180-015, and the redevelopment of the parcel for a mixed-use commercial residential property including offsite improvements. This report includes the results of a California Historical Resources Information System (CHRIS) records search; a search of the Native American Heritage Commission's (NAHC) Sacred Lands File (SLF); a pedestrian survey of the Project site by qualified architectural historians and a qualified archaeologist; building development and archival research; background research and historic map and aerial review; development of an appropriate prehistoric, ethnographic and historic context for the Project site; recordation and evaluation of one property over 45 years old located within the Project site; and management recommendations. This report was prepared in conformance with California Environmental Quality Act (CEQA) Guidelines Section 15064.5 for historical resources and 21083.2 for archaeological resources. The City of Riverside (City) is the lead agency responsible for compliance with the CEQA.

Results of the CHRIS records search conducted at the Eastern Information Center (EIC) revealed that no cultural resources have been previously identified within the Project site, and nine (9) cultural resources have been previously identified within 0.5-mile of the Project site. Surrounding resources include one (1) historic-period archaeological resource and eight (8) built environment resources. No prehistoric sites or resources documented to be of specific Native American origin have been previously recorded within the records search area or the Project site. No prior cultural resources investigations have occurred within the Project site. At the time the CHRIS records search was requested, the 1.5 miles utility line had not been added to the study area and only approximately one-half of the utility line was captured in the record search results. A supplemental records search request has been submitted to capture the project area west of Phoenix Avenue. To date, Dudek has not received the supplemental records search results and due to limitations incurred by COVID and reduced staff at the EIC, the arrival of the results are unknown. The report will be updated once Dudek receives the supplemental results from the EIC. A search of the NAHC's SLF of the Project site was requested on February 8, 2023; the result of that search was negative. A review of historical aerial photos indicates that the Project site has been subjected to consistent ground disturbance, shifting from agricultural land in the early twentieth century, and transforming steadily to include the development and removal of buildings/structures until the late twentieth century.

The geotechnical report prepared for the Project identified undocumented artificial fill soils throughout the Project site to depths ranging from 2 feet to 7 feet below ground surface (Alta California Geotechnical, Inc. 2020). Fill material is underlain by native alluvial deposits that have the potential to contain intact archaeological resources. Current Project designs indicate that depth of ground disturbance may exceed eight (8) feet below ground surface, suggesting that excavations will occur within native soils. The City of Riverside General Plan (City of Riverside 2007) indicates that the Project site is within an area ranked as "Unknown" sensitivity for archaeological and prehistoric resources. This ranking refers to areas within the City that were developed in the early twentieth century and were therefore not subject to cultural resources investigations. "Unknown" areas do have the potential to contain intact subsurface cultural deposits. The Project site was surveyed for archaeological resources by a Dudek staff archaeologist on February 3, 2023. Existing conditions within the Project site include developed land with little to no exposed ground surface; thus, the negative findings of the archaeological survey are an unreliable indicator of the archaeological sensitivity of the Project site.



In consideration of the background research and archaeological field survey, the potential for intact cultural deposits to exist within native soils (encountered from 2 feet below ground surface in some areas) to the depths of proposed ground disturbance (approximately 8 feet below ground surface) is considered moderate. There is a potential for an inadvertent discovery of unknown archaeological resources and human remains to occur during Project implementation. With implementation of the archaeological mitigation measures recommended in this report, the potential impact to archaeological resources is considered to be less then significant. NOTE: since the portion of the utility line not yet addressed by the records search is proposed to be installed primarily within previously disturbed soils, results for this section of the proposed Project are assumed negative and subject to the same findings as those areas addressed by the records search. All other background and archival research were conducted for the utility line footprint with negative results. This report will be updated once the results of the supplemental records search are received.

The built environment pedestrian survey conducted by Dudek Architectural Historians on May 11, 2022, resulted in the identification of one property over 45 years old located within the Project site: the property associated with the address 5261 Arlington Avenue (APN 226-180-015) (subject property). The subject property is a large commercial property that is currently developed with a Sears department store building and auto center constructed in 1964 and surrounded by surface parking. The subject property was previously determined eligible for listing in the California Register of Historical Resources (CRHR) under Criterion 3 as part of the Riverside Modernism historical resources survey completed in 2009. The subject property was assigned status codes 3CS and 5S3 as part of the evaluation completed for the survey. The Riverside Modernism Context further found the subject property to be "significant at the local level in the context of modern architecture in Riverside as a good example of the Mid-Century Modern style" (Grimes and Chiang 2009: 70). The subject property was not found eligible for National Register listing at the time of the Riverside Modernism Context's completion as it was not yet 50 years of age and did not meet NRHP eligibility criterion considerations. As this survey is now more than five years old, the subject property needed re-evaluation for eligibility under National Register of Historic Places (NRHP), CRHR, and City of Riverside designation criteria to determine whether or not the proposed redevelopment project would impact historical resources.

As a result of the background research, field survey, and property significance evaluation, Dudek found that 5261 Arlington Avenue appears eligible for listing under Criterion C on the NRHP, Criterion 3 on CRHR, and as a City of Riverside Cultural Heritage Landmark under Criterion 1, 3, 5, and 7 due to its architectural merit and high degree of integrity.. Therefore, the subject property is considered a historical resource for the purposes of CEQA. Therefore, its demolition would result in a significant unavoidable direct impact to a historical resource and would be considered a substantial adverse change under CEQA. For the demolition of a historical resource, CEQA requires that all feasible mitigation be undertaken even if a project cannot reduce impacts below a level of significance.



1 Introduction

Dudek was retained by Riverside Property Owner LLC. to prepare a cultural resources inventory and evaluation report for the 5261 Arlington Avenue Project (Project), located in the City of Riverside, California. The purpose of this report was to determine if the Project would directly or indirectly impact any historical resources subject to the California Environmental Quality Act (CEQA). This report was prepared in conformance with CEQA Guidelines Section 15064.5 for historical resources and 21083.2 for archaeological resources. The City of Riverside (City) is the lead agency responsible for compliance with the CEQA.

The proposed Project involves the demolition of the Sears department store and auto center building located at 5261 Arlington Avenue, Assessor's Parcel Number (APN) 226-180-015, and the redevelopment of the parcel for a mixed-use commercial residential property including offsite improvements. For the purposes of this report, all mentions of "Project site" refer to the entirety of the Project including the one parcel (APN 226-180-015) and offsite improvement areas. All mentions of "Project parcel" refer exclusively to the one parcel (APN 226-180-015). All mentions of "subject property" are in reference to the built environment study of the Sears department store building and auto center.

The Sears department store and auto center building were previously identified as a historical resource in a historical resources survey completed in 2009 as part of the City of Riverside Modernism Context Statement. As this survey is now more than five years old, Dudek re- evaluated the subject property for eligibility under the National Register of Historic Places (NRHP), California Register of Historical Resources (CRHR), and City of Riverside designation criteria to determine whether or not a proposed redevelopment project on the subject property would impact historical resources. This report also considers the potential impacts of the Project and whether it would result in a substantial adverse change to the integrity of historical resources to the degree that they would no longer be eligible for listing as historical resources defined by CEQA.

This report includes the results of a California Historical Resources Information System (CHRIS) records search; a search of the Native American Heritage Commission's (NAHC) Sacred Lands File (SLF); a pedestrian survey of the Project site by qualified architectural historians and a qualified archaeologist; building development and archival research; background research and historic map and aerial review; development of an appropriate prehistoric, ethnographic and historic context for the Project site; recordation and evaluation of one property over 45 years old located within the Project site; and management recommendations.

1.1 Project Location

The Project is located in a fully developed area surrounded by residential and commercial businesses within the City of Riverside, California. The Project site falls on public land survey system Section 33 of Township 2 South, Range 5 West and Section 4 of Township 3 South, Range 5 West on the *Riverside West*, CA 7.5-minute United States Geological Survey (USGS) Quadrangle. The Project site includes one parcel, 5261 Arlington Avenue (APN 226-180-015), and approximately 1.5 miles of offsite impacts along Streeter Avenue, Central Avenue, and Hillside Avenue right-of-way (ROW). The Project parcel is bound by Streeter Avenue to the west, Arlington Avenue to the south, Capistrano Way to the east, and Sierra Street to the north (Figures 1 and 2).



Built Environment Study Area

The boundaries of the subject property form the Built Environment Study Area for the purposes of this study. The Built Environment Study Area includes one (1) parcel: APN 226-180-015. Parcels beyond this study area were not included because the Project would have no potential to impact historical resources directly or indirectly on parcels beyond the Project site. The buildings and streets immediately surrounding the Project site create a geographic and visual separation between the parcels beyond the Built Environment Study Area and the Project site. The Project site cannot be reasonably considered part of the environmental setting of historical resources beyond the Built Environment Study Area due to this intervening space. Defining the Built Environment Study Area as the limits of the property boundary also takes into consideration the maximum extent of potential visual and vibration-related impacts that the near-term projects could have on historic built environment resources.

Archaeological Study Area

The Archaeological Study Area encompasses all areas that may be affected by the proposed Project. This includes the entirety of the Project site: APN 226-180-015 and the 1.5 linear miles of offsite improvements (Figure 2, Project Site).

1.2 Current Setting

The Project parcel is located at the intersection of Arlington Avenue and Streeter Avenue in Riverside. Commercial properties are located throughout the city but are generally concentrated in shopping plazas and strip malls along major east-west and north-south boulevards along Van Buren Boulevard, Magnolia Avenue, and Arlington Avenue. Arlington Avenue is a major thoroughfare running east-west through Riverside. In the vicinity of the Project parcel, Arlington Avenue is characterized by one- and two-story commercial buildings and strip malls of various styles, setbacks, and configurations. To the east and west of the Project parcel are residential streets developed with single-family homes.

The Project parcel includes two existing commercial buildings located on the 17.43 gross acre parcel that are associated with the former Sears Department Store and Automotive Service Center (subject property). The former department store was located in the central building, now a vacant structure. The interior of the vacant department store building includes retail areas, warehouse and supply storage areas, sub-grade basement areas, public and freight hydraulic elevators, and restrooms. The basement area contains a disconnected boiler, trash compactor, and emergency generator. A smaller automotive service center structure is located on the western portion of the property. This building includes six bay doors opening to a concrete-paved former service area with secondary containment structures, nine hydraulic hoists, and a sub-grade oil/water separator. The parcel formerly contained a vehicle fueling island with three 10,000-gallon gasoline USTs which were removed in 1985 and seven 1,000 to 2,000-gallon oil and waste oil USTs removed in 1987; the fueling station island and distribution lines were removed in 1994. The balance of the remaining parcel comprises asphalt-paved parking areas, driveways, and minor landscaping including 72 ornamental, non-native trees located throughout the parcel.

The eastern portion of the parcel is composed of a surface parking area with ornamental trees and security lighting. The eastern boundary abuts existing residential development where a 6-foot block wall divides the parcel from the neighboring properties. Access from Streeter Avenue consists of two full-access driveways, leading to the existing Auto Center area, Sears building loading dock, and includes additional surface parking with ornamental trees and

security lighting. The northern boundary abuts existing residential development, commercial offices, and a vacant parcel where a 6-foot block wall divides the site from neighboring properties.

1.3 Project Description

The Project proposes development of approximately 576,203 square feet of residential and commercial-retail uses and several amenities including: onsite leasing office, tuck-under garages, carports, public dog park, outdoor resort style pool and spa, fitness area, clubhouse, shade structures with barbeques and tables, multi-use turf areas, outdoor gaming and play spaces. The Project also proposes a variety of rooftop and carport solar panels with a fixed tilt of 10 degrees with no rotation, and an orientation of 90 degrees. The Project entails an approximately 17.43 gross acre and 17.37 net acre site (after dedication of 0.05 acres along Arlington Avenue for road right-of-way) and approximately 1.5 miles of offsite impacts.

The residential portion of the Project will be surrounded by a 6 foot high tubular steel fence, 6 foot high block wall, or combination block wall/steel fence. The Project includes details for walls and fences within the site and around the perimeter of the site as well as sign plans, fountain wall, dog park gates, vehicular gates, and access gates for residential access.

The Project will also be required to trench approximately 1.5 miles offsite to connect to existing Riverside Public Utilities electric facilities. Trenching will occur within existing ROW and will include approximately 0.5 miles in Streeter Avenue from Arlington Avenue to Central Avenue; approximately 0.5 miles in Central Avenue from Streeter Avenue to Hillside Avenue; and approximately 0.5 miles in Hillside Avenue Central Avenue to Mountain View Avenue.

Demolition

The proposed Project would include the demolition of the existing vacant 192,139 square foot former Sears buildings (Sears building and all appurtenances) and remove existing vegetation including trees. Sears Auto Center is a 13,713 square foot structure. The 178,426 square foot Sears structure consists of a 90,526 square foot basement and 87,900 square foot ground level. A protection fence with windscreen material will be installed around the site during demolition to obscure views of the site. The Project will utilize crushed materials from the Project site as engineered fill material.

Construction

Grading of the site would be accomplished with scrapers, motor graders, water trucks, dozers, and compaction equipment. It is anticipated building materials would be off-loaded and installed using small cranes, boom trucks, forklifts, rubber-tired loaders, rubber-tired backhoes, and other small- to medium-sized construction equipment as needed.

It is anticipated that trenching for offsite improvements may be as deep as 7 to 8 feet below ground. There is some existing conduit and vaults within this alignment, but in order to connect to existing facilities, the Project will be required to provide areas of new 6.5-inch conduit and approximately 10 electric vaults sized at 8 feet by 14 feet.

Construction is anticipated to take approximately 27 months and will be built in two phases with the first phase being commercial parcel, and the second phase being the residential parcel. The earthwork is anticipated to balance with 28,000 cubic feet (cf) of cut and 28,000 cf of fill.



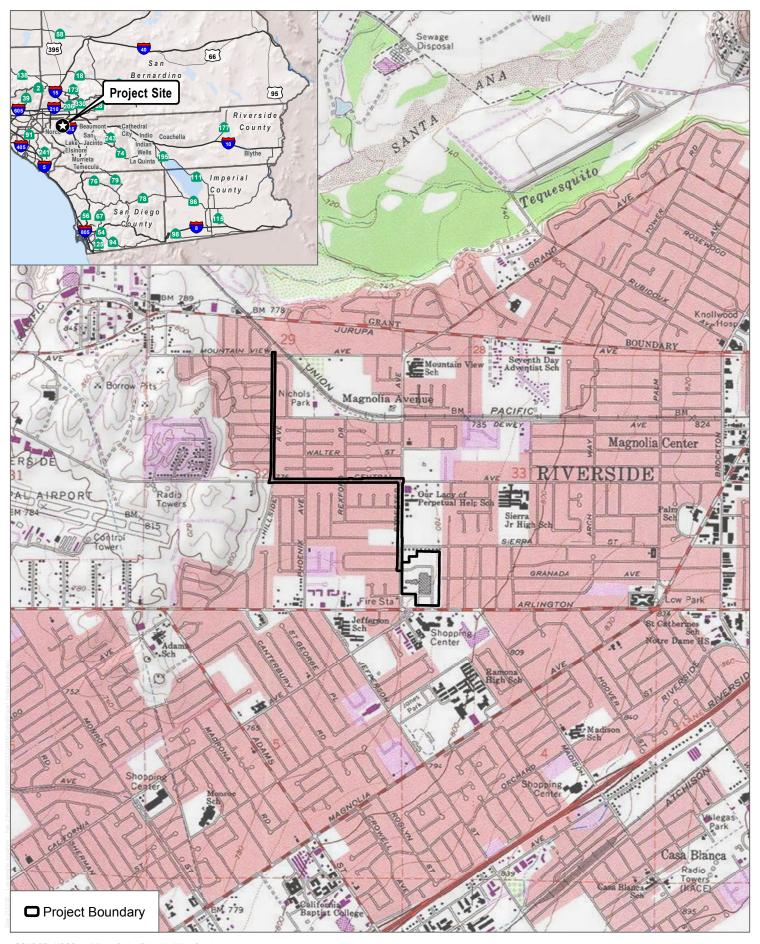
1.4 Project Personnel

This report was prepared by the following Dudek Built Environment and Archaeological Staff personnel:

This associated property significance evaluation was prepared by Dudek Architectural Historian Caitlin Greeley, MA. Ms. Greeley also completed the built environment fieldwork with Allison Lyons, MSHP. Dudek Architectural Historian Claire Cancilla also contributed to this report. This report was reviewed for quality assurance/quality control by Dudek Historic Built Environment Lead Sarah Corder, MFA.

Archaeological resources assessment was prepared by Heather McDaniel McDevitt, MA, RPA, who served as Principal Investigator and provided general oversight of the study, developed the investigative approach and portions of the background context, is primary author of the archaeological components of the report and responsible for quality control and assurance. Ms. McDaniel McDevitt meets the Secretary of the Interior standards. Dudek staff archaeologists and technicians Jennifer De Alba, BA, Adriane Gusick, BA, and Brenda Rogers, BA, conducted the pedestrian survey, archival research and wrote portions of the report. Loukas Barton, PhD, RPA contributed to portions of the background context, specifically the prehistoric and ethnographic settings.



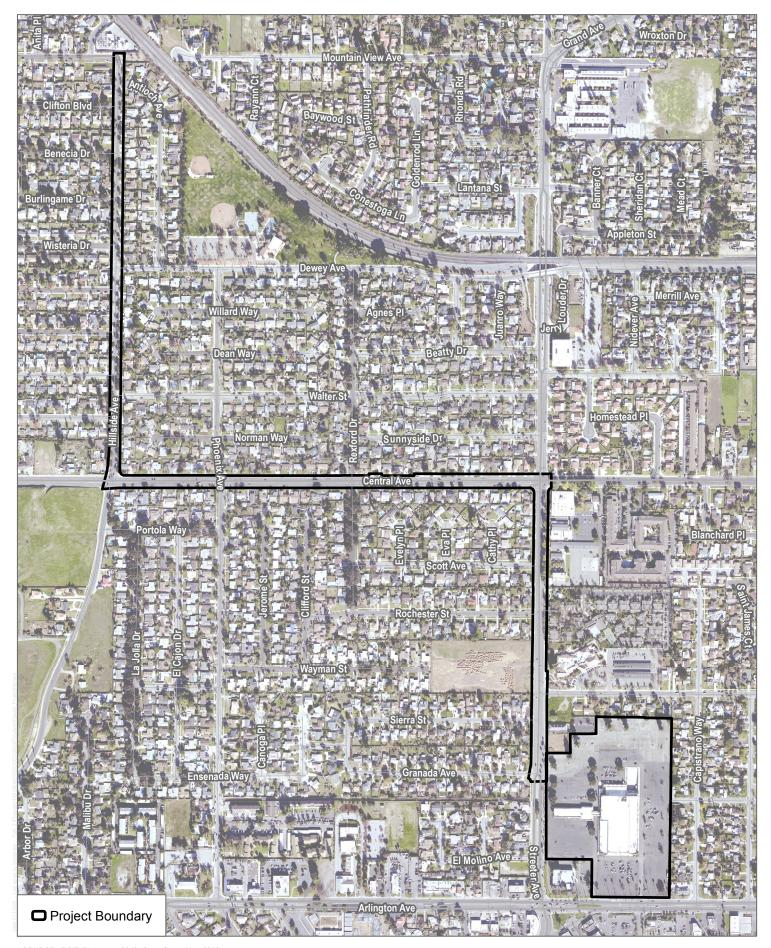


SOURCE: USGS 7.5-Minute Series Riverside West Quadrangle Township 2S; Range 5W; Sections 33, Township 3S; Range 5W; Sections 04

DUDEK 6 0 1,000 2,000 Feet

FIGURE 1 Project Location INTENTIONALLY LEFT BLANK





SOURCE: RCIT, Pictometry 2019, Open Street Map 2019 Township 2S; Range 5W; Sections 33, Township 3S; Range 5W; Sections 04

DUDEK &

0 300 600

FIGURE 2
Project Site

INTENTIONALLY LEFT BLANK



2 Regulatory Setting

2.1 Federal

National Register of Historic Places

While there is no federal nexus for this Project, the subject property was evaluated in consideration of NRHP designation criteria. The NRHP is the United States' official list of districts, sites, buildings, structures, and objects worthy of preservation. Overseen by the National Park Service, under the U.S. Department of the Interior, the NRHP was authorized under the National Historic Preservation Act, as amended. Its listings encompass all National Historic Landmarks, as well as historic areas administered by the National Park Service.

NRHP guidelines for the evaluation of historic significance were developed to be flexible and to recognize the accomplishments of all who have made significant contributions to the nation's history and heritage. Its criteria are designed to guide state and local governments, federal agencies, and others in evaluating potential entries in the NRHP. For a property to be listed in or determined eligible for listing, it must be demonstrated to possess integrity and to meet at least one of the following criteria:

The quality of significance in American history, architecture, archaeology, engineering, and culture is present in districts, sites, buildings, structures, and objects that possess integrity of location, design, setting, materials, workmanship, feeling, and association, and:

- A. That are associated with events that have made a significant contribution to the broad patterns of our history; or
- B. That are associated with the lives of persons significant in our past; or
- C. That embody the distinctive characteristics of a type, period, or method of construction, or that represent the work of a master, or that possess high artistic values, or that represent a significant and distinguishable entity whose components may lack individual distinction; or
- D. That have yielded, or may be likely to yield, information important in prehistory or history.

In addition to these basic evaluation criteria, the NRHP outlines further criteria considerations for significance. Moved properties; birthplaces; cemeteries; reconstructed buildings, structures, or objects; commemorative properties; and properties that have achieved significance within the past 50 years are generally not eligible for the NRHP. The criteria considerations are exceptions to these rules, and they allow for the following types of resources to be NRHP eligible (NPS 1995, p. 25):

- A a religious property deriving primary significance from architectural or artistic distinction or historical importance;
- B a building or structure removed from its original location, but which is significant primarily for architectural value, or which is the surviving structure most importantly associated with a historic person or event;
- C a birthplace or grave of a historical figure of outstanding importance if there is no appropriate site or building directly associated with his or her productive life;
- D a cemetery which derives its primary significance from graves of persons of transcendent importance, from age, from distinctive design features, from association with historic events;



- E a reconstructed building when accurately executed in a suitable environment and presented in a dignified manner as part of a restoration master plan, and when no other building or structure with the same association has survived:
- F a property primarily commemorative in intent if design, age, tradition, or symbolic value has invested it with its own exceptional significance; or
- G a property achieving significance within the past 50 years if it is of exceptional importance.

Once the significance of a resource has been determined, the resource then must be assessed for integrity. Integrity is 1) the ability of a property to illustrate history and 2) possession of the physical features necessary to convey the aspect of history with which it is associated (NPS 1995, p. 44). The evaluation of integrity is grounded in an understanding of a property's physical features and how they relate to the property's significance. Historic properties either retain integrity (that is, convey their significance) or they do not. To retain integrity, a property will always possess several, and usually most, of the seven aspects of integrity (NPS 1997, pp. 44–45):

- Location is the place where the historic property was constructed or the place where the historic event occurred.
- Design is the combination of elements that create the form, plan, space, structure, and style of a property.
- Setting is the physical environment of a historic property.
- Materials are the physical elements that were combined or deposited during a particular period and in a particular pattern or configuration to form a historic property.
- Workmanship is the physical evidence of crafts of a particular culture or people during any given period in history or prehistory.
- Feeling is the property's expression of the aesthetic or historic sense of a particular period.
- Association is the direct link between an important historic event or person and a historic property.

2.2 State

California Register of Historical Resources

In California, the term "historical resource" includes but is not limited to "any object, building, structure, site, area, place, record, or manuscript which is historically or archaeologically significant, or is significant in the architectural, engineering, scientific, economic, agricultural, educational, social, political, military, or cultural annals of California" (California Public Resources Code Section 5020.1(j)). In 1992, the California legislature established the CRHR "to be used by state and local agencies, private groups, and citizens to identify the state's historical resources and to indicate what properties are to be protected, to the extent prudent and feasible, from substantial adverse change" (California Public Resources Code Section 5024.1(a)). The criteria for listing resources on the CRHR were expressly developed to be in accordance with previously established criteria developed for listing in the NRHP, enumerated below. According to California Public Resources Code Section 5024.1(c) (1–4), a resource is considered historically significant if it (i) retains "substantial integrity," and (ii) meets at least one of the following criteria:

- 1. Is associated with events that have made a significant contribution to the broad patterns of California's history and cultural heritage.
- 2. Is associated with the lives of persons important in our past.



- 3. Embodies the distinctive characteristics of a type, period, region, or method of construction, or represents the work of an important creative individual, or possesses high artistic values.
- 4. Has yielded, or may be likely to yield, information important in prehistory or history.

In order to understand the historic importance of a resource, sufficient time must have passed to obtain a scholarly perspective on the events or individuals associated with the resource. A resource less than 50 years old may be considered for listing in the CRHR if it can be demonstrated that sufficient time has passed to understand its historical importance (see 14 CCR 4852(d)(2)).

The CRHR protects cultural resources by requiring evaluations of the significance of prehistoric and historic resources. The criteria for the CRHR are nearly identical to those for the NRHP, and properties listed or formally designated as eligible for listing in the NRHP are automatically listed in the CRHR, as are the state landmarks and points of interest. The CRHR also includes properties designated under local ordinances or identified through local historical resource surveys.

California Environmental Quality Act

As described further below, the following CEQA statutes and CEQA Guidelines are of relevance to the analysis of archaeological, historical, and tribal cultural resources:

- California Public Resources Code Section 21083.2(g) defines "unique archaeological resource."
- California Public Resources Code Section 21084.1 and CEQA Guidelines Section 15064.5(a) define "historical resources." In addition, CEQA Guidelines Section 15064.5(b) defines the phrase "substantial adverse change in the significance of an historical resource." It also defines the circumstances when a project would materially impair the significance of an historical resource.
- California Public Resources Code Section 21074(a) defines "tribal cultural resources."
- California Public Resources Code Section 5097.98 and CEQA Guidelines Section 15064.5(e) set forth standards and steps to be employed following the accidental discovery of human remains in any location other than a dedicated ceremony.

California Public Resources Code Sections 21083.2(b)-(c) and CEQA Guidelines Section 15126.4 provide information regarding the mitigation framework for archaeological and historic resources, including examples of preservation-in-place mitigation measures; preservation-in-place is the preferred manner of mitigating impacts to significant archaeological sites because it maintains the relationship between artifacts and the archaeological context and may also help avoid conflict with religious or cultural values of groups associated with the archaeological site(s).

Under CEQA, a project may have a significant effect on the environment if it may cause "a substantial adverse change in the significance of an historical resource" (California Public Resources Code Section 21084.1; CEQA Guidelines Section 15064.5(b)). An "historical resource" is any site listed or eligible for listing in the CRHR. The CRHR listing criteria are intended to examine whether the resource in question: (a) is associated with events that have made a significant contribution to the broad patterns of California's history and cultural heritage; (b) is associated with the lives of persons important in our past; (c) embodies the distinctive characteristics of a type, period, region, or method of construction, or represents the work of an important creative individual, or possesses high artistic values; or (d) has yielded, or may be likely to yield, information important in pre-history or history.



The term "historical resource" also includes any site described in a local register of historic resources or identified as significant in a historical resources survey (meeting the requirements of California Public Resources Code Section 5024.1(q)).

CEQA also applies to "unique archaeological resources." California Public Resources Code Section 21083.2(g) defines a "unique archaeological resource" as any archaeological artifact, object, or site about which it can be clearly demonstrated that, without merely adding to the current body of knowledge, there is a high probability that it meets any of the following criteria:

- 1. Contains information needed to answer important scientific research questions and that there is a demonstrable public interest in that information.
- 2. Has a special and particular quality such as being the oldest of its type or the best available example of its type.
- 3. Is directly associated with a scientifically recognized important prehistoric or historic event or person.

All historical resources and unique archaeological resources – as defined by statute – are presumed to be historically or culturally significant for purposes of CEQA (California Public Resources Code Section 21084.1; CEQA Guidelines Section 15064.5(a)). The lead agency is not precluded from determining that a resource is a historical resource even if it does not fall within this presumption (California Public Resources Code Section 21084.1; CEQA Guidelines Section 15064.5(a)). A site or resource that does not meet the definition of "historical resource" or "unique archaeological resource" is not considered significant under CEQA and need not be analyzed further (California Public Resources Code Section 21083.2(a); CEQA Guidelines Section 15064.5(c)(4)).

Under CEQA a significant cultural impact results from a "substantial adverse change in the significance of an historical resource [including a unique archaeological resource]" due to the "physical demolition, destruction, relocation, or alteration of the resource or its immediate surroundings such that the significance of an historical resource would be materially impaired" (CEQA Guidelines Section 15064.5(b)(1); California Public Resources Code Section 5020.1(q)). In turn, the significance of a historical resource is materially impaired when a project:

- 1. Demolishes or materially alters in an adverse manner those physical characteristics of an historical resource that convey its historical significance and that justify its inclusion in, or eligibility for, inclusion in the California Register; or
- 2. Demolishes or materially alters in an adverse manner those physical characteristics that account for its inclusion in a local register of historical resources pursuant to section 5020.1(k) of the Public Resources Code or its identification in an historical resources survey meeting the requirements of section 5024.1(g) of the Public Resources Code, unless the public agency reviewing the effects of the project establishes by a preponderance of evidence that the resource is not historically or culturally significant; or
- 3. Demolishes or materially alters in an adverse manner those physical characteristics of a historical resource that convey its historical significance and that justify its eligibility for inclusion in the California Register as determined by a lead agency for purposes of CEQA.

California State Assembly Bill 52

Assembly Bill (AB) 52 of 2014 amended PRC Section 5097.94 and added PRC Sections 21073, 21074, 21080.3.1, 21080.3.2, 21082.3, 21083.09, 21084.2, and 21084.3. AB 52 established that TCRs must be considered under



CEQA and also provided for additional Native American consultation requirements for the lead agency. Section 21074 describes a TCR as a site, feature, place, cultural landscape, sacred place, or object that is considered of cultural value to a California Native American Tribe and that is either:

On or determined to be eligible for the California Register of Historical Resources or a local historic register; or

A resource determined by the lead agency, in its discretion and supported by substantial evidence, to be significant pursuant to criteria set forth in subdivision (c) of Section 5024.1.

AB 52 formalizes the lead agency-tribal consultation process, requiring the lead agency to initiate consultation with California Native American groups that are traditionally and culturally affiliated with the project site, including tribes that may not be federally recognized. Lead agencies are required to begin consultation prior to the release of a negative declaration, mitigated negative declaration, or environmental impact report.

Section 1 (a)(9) of AB 52 establishes that "a substantial adverse change to a tribal cultural resource has a significant effect on the environment." Effects on TCRs should be considered under CEQA. Section 6 of AB 52 adds Section 21080.3.2 to the PRC, which states that parties may propose mitigation measures "capable of avoiding or substantially lessening potential significant impacts to a tribal cultural resource or alternatives that would avoid significant impacts to a tribal cultural resource." Further, if a California Native American tribe requests consultation regarding project alternatives, mitigation measures, or significant effects to tribal cultural resources, the consultation shall include those topics (PRC Section 21080.3.2[a]). The environmental document and the mitigation monitoring and reporting program (where applicable) shall include any mitigation measures that are adopted (PRC Section 21082.3[a]).

California Health and Safety Code Section 7050.5

California law protects Native American burials, skeletal remains, and associated grave goods, regardless of their antiquity, and provides for the sensitive treatment and disposition of those remains. California Health and Safety Code Section 7050.5 requires that if human remains are discovered in any place other than a dedicated cemetery, no further disturbance or excavation of the site or nearby area reasonably suspected to contain human remains shall occur until the county coroner has examined the remains (Section 7050.5(b)). PRC Section 5097.98 also outlines the process to be followed in the event that remains are discovered. If the coroner determines or has reason to believe the remains are those of a Native American, the coroner must contact NAHC within 24 hours (Section 7050.5(c)). NAHC will notify the "most likely descendant." With the permission of the landowner, the most likely descendant may inspect the site of discovery. The inspection must be completed within 48 hours of notification of the most likely descendant by NAHC. The most likely descendant may recommend means of treating or disposing of, with appropriate dignity, the human remains, and items associated with Native Americans.



2.3 Local

City of Riverside

City of Riverside Municipal Code Title 20 - Cultural Resources

Preservation of Riverside's cultural resources fosters civic and neighborhood pride, forms the basis for identifying and maintaining community character, and enhances livability within the City. Title 20 of the City Municipal Code provides for the "identification, protection, enhancement, perpetuation and use of improvements, buildings, structures, signs, objects, features, sites, places, areas, districts, neighborhoods, streets, works of art, natural features and significant permanent landscaping having special historical, archaeological, cultural, architectural, community, aesthetic or artistic value in the City" (City of Riverside 20.05.010 Purpose; Ord. 7108 Section 1, 2010; Ord. 6263 Section 1 (part), 1996).

20.20.010 Designation criteria (Ord. 7108 Section 1, 2010; Ord. 6263 Section 1 (part), 1996)

The criteria to designate, modify the status of, or dedesignate Landmarks, Structures or Resources of Merit and Historic Districts, and to modify or dedesignate Neighborhood Conservation Areas, are set forth in their definitions in Chapter 20.50.

20.50.010 Definitions (Ord. 7248 Section 5, 2014; Ord. 7206 Section 24, 2013; Ord. 7108 Section 1, 2010)

- O. Historic District means an area which contains:
- A. A concentration, linkage, or continuity of cultural resources, where at least 50 percent of the structures or elements retain significant historic integrity, (a "geographic Historic District") or
- B. A thematically-related grouping of cultural resources which contribute to each other and are unified aesthetically by plan or physical development, and which have been designated or determined eligible for designation as a Historic District by the Historic Preservation Officer or Qualified Designee, Board, or City Council or is listed in the National Register of Historic Places or the California Register of Historical Resources, or is a California Historical Landmark or a California Point of Historical Interest (a "thematic Historic District").

In addition to either A. or B. above, the area also:

- 1. Exemplifies or reflects special elements of the City's cultural, social, economic, political, aesthetic, engineering, architectural, or natural history;
- 2. Is identified with persons or events significant in local, State, or national history;
- 3. Embodies distinctive characteristics of a style, type, period, or method of construction, or is a valuable example of the use of indigenous materials or craftsmanship;
- 4. Represents the work of notable builders, designers, or architects;
- 5. Embodies a collection of elements of architectural design, detail, materials or craftsmanship that represent a significant structural or architectural achievement or innovation;



- Reflects significant geographical patterns, including those associated with different eras
 of settlement and growth, particular transportation modes, or distinctive examples of park
 or community planning;
- 7. Conveys a sense of historic and architectural cohesiveness through its design, setting, materials, workmanship or association; or
- 8. Has yielded or may be likely to yield, information important in history or prehistory.
- U. Landmark means any improvement or natural feature that is an exceptional example of a historical, archaeological, cultural, architectural, community, aesthetic or artistic heritage of the City, retains a high degree of integrity, and meets one or more of the following criteria:
 - 1. Exemplifies or reflects special elements of the City's cultural, social, economic, political, aesthetic, engineering, architectural, or natural history;
 - 2. Is identified with persons or events significant in local, state or national history;
 - 3. Embodies distinctive characteristics of a style, type, period or method of construction, or is a valuable example of the use of indigenous materials or craftsmanship;
 - 4. Represents the work of a notable builder, designer, or architect, or important creative individual;
 - 5. Embodies elements that possess high artistic values or represents a significant structural or architectural achievement or innovation;
 - 6. Reflects significant geographical patterns, including those associated with different eras of settlement and growth, particular transportation modes, or distinctive examples of park or community planning, or cultural landscape;
 - 7. Is one of the last remaining examples in the City, region, State, or nation possessing distinguishing characteristics of an architectural or historical type or specimen; or
 - 8. Has yielded or may be likely to yield, information important in history or prehistory.

An improvement or natural feature meeting one or more of the above criteria, yet not having the high degree of integrity to qualify as a landmark, may qualify as a structure or resource of merit (see subsection "Secretary of Interior's Standards for the Treatment of Historic Properties," below).

An improvement or natural feature meeting one or more of the above criteria, yet not formally designated as a landmark by the City Council, may be an eligible landmark.

FF. Structure or resource of merit means any improvement or natural feature which contributes to the broader understanding of the historical, archaeological, cultural, architectural, community, aesthetic or artistic heritage of the City, retains sufficient integrity, and:

- 1. Has a unique location or singular physical characteristics or is a view or vista representing an established and familiar visual feature of a neighborhood community or of the City
- 2. Is an example of a type of building which was once common but is now rare in its neighborhood, community or area;
- 3. Is connected with a business or use which was once common but is now rare;



- 4. A cultural resource that could be eligible under landmark criteria no longer exhibiting a high level of integrity, however, retaining sufficient integrity to convey significance under one or more of the landmark criteria:
- 5. Has yielded or may be likely to yield, information important in history or prehistory; or
- 6. An improvement or resource that no longer exhibits the high degree of integrity sufficient for landmark designation, yet still retains sufficient integrity under one or more of the landmark criteria to convey cultural resource significance as a structure or resource of merit.

Historic Preservation Element of the City of Riverside General Plan 2025

In 1994, the City's General Plan was adopted and included historical preservation goals and policies that addressed preserving the City's historical and architecturally significant structures and neighborhoods and supporting and enhancing its arts and cultural institutions. In 2007, with the General Plan 2025, the City adopted a new General Plan, while still maintaining a Historic Preservation Element. The proposed project would be consistent with the following objectives and policies from the City's General Plan 2025 Historic Preservation Element (City of Riverside 2007):

- Objective HP-1: To use historic preservation principles as an equal component in the planning and development process.
 - Policy HP-1.3: The City shall protect sites of archaeological and paleontological significance and ensure compliance with all applicable State and federal cultural resources protection and management laws in its planning and project review process.
 - Policy HP-1.4: The City shall protect natural resources such as geological features, heritage trees, and landscapes in the planning and development review process and in park and open space planning.
- Objective HP-5: To ensure compatibility between new development and existing cultural resources.
 - Policy HP-5.1: The City shall use its design and plot plan review processes to encourage new construction to be compatible in scale and character with cultural resources and historic districts.
 - Policy HP-5.2: The City shall use its design and plot plan review processes to encourage the compatibility
 of street design, public improvements, and utility infrastructure with cultural resources and historic districts.



3 Environmental Setting

The Project site is within California's Peninsular Range geomorphic province, which is a prominent natural region that extends from the tip of the Baja California Peninsula to the Transverse Ranges (the San Gabriel and San Bernardino Mountains) and includes the Los Angeles Basin, offshore islands (Santa Catalina, Santa Barbara, San Nicholas, and San Clemente), and continental shelf. The eastern boundary is the Colorado Desert Geomorphic Province (California Geological Survey 2002; Morton and Miller 2006). The City of Riverside is surrounded by a series of hills and small mountains. These hills and mountains are between the two dominant San Jacinto and Santa Ana mountain ranges. They include La Sierra/Norco Hills, Mount Rubidoux, Box Springs Mountains, and the many smaller ranges south of the City (City of Riverside 2007). Two major waterways converge less than 1-mile north of the Project vicinity: the Santa Ana River and Tequesquite Arroyo. The natural vegetation within the Project vicinity prior to European colonization would have consisted of annual and perennial herbs, such as various species of sand verbena, thorn mint, and yarrow, as well as annual grasses, shrubs, and trees such as goldenhead, maple, broom, and fir (Calflora, 2022). The Project site is relatively flat with an average elevation of approximately 787 feet above mean sea level gently sloping to the northwest (Google 2023).

Review of Soils

According to the United States Department of Agriculture (USDA) Natural Resources Conservation Service (NRCS) Web Soil Survey (USDA 2022a), the Project site is comprised of two soil types: Buchenau loam, slightly saline-alkali, 0 to 2 percent slopes (57.1 percent) within the northern portion of the Project site, and Hanford coarse sandy loam, 0 to 2 percent slopes (42.9 percent) within the southern portion. The Buchenau series is characterized by moderately well drained soils formed on alluvial fans derived from mixed sources. The Hanford series is characterized as very deep, well drained soils formed in alluvium derived from granitic sources. Typical pedons for the Buchenau and Hanford series extend approximately 5 feet below ground surface (USDA 2022b).

A review of the USGS mineral resources (USGS 2022) online spatial data for geology indicates that existing development is underlain by Older Quaternary alluvium and marine deposits, generally dating to the Pleistocene geologic age. Terminal Pleistocene-era alluvial formations do have the potential to support the presence of buried archaeological resources. These soils are associated with the period of prehistoric human use and represent ongoing processes of development that have the potential to preserve cultural material in context.

Geotechnical Report Review

Alta California Geotechnical, Inc. (Alta) prepared the geotechnical report Geotechnical Investigation, 5261 Arlington Avenue, City of Riverside, California (2020), to evaluate the subsurface conditions of the Project parcel prior to construction. The report provides the results of nine (9) subsurface exploratory borings (B-01 through B-09) and three (3) infiltration tests (P-01 through P-03), collectively referred to as subsurface borings. The subsurface borings were dispersed evenly throughout the Project parcel (Exhibit 1) and were completed to a maximum depth of 51.5 feet below ground surface. Groundwater was encountered between 41 feet and 43 feet below ground surface within four (4) borings (B-02, B-04, B-07, and B-08).





Exhibit 1. Subsurface exploratory boring locations

Source: Alta California Geotechnical, Inc. 2020

Subsurface exploratory borings revealed relatively uniform soil characteristics throughout the Project parcel consisting of undocumented artificial fill soils underlain by natural undisturbed alluvial fan deposits. Table 1 below provides a summary of the individual subsurface exploratory borings. In general, undocumented artificial fill was encountered across the site to a depth of 2 feet to 7 feet below ground surface trending deeper within the west half of the Project parcel. Within the northern portion of the Project parcel, which contains five (5) exploratory borings (B-04, B-05, B-06, P-01, and P-02), old alluvial fan deposits were observed directly underlying artificial fill

from depths as shallow as 2.5 feet below ground surface. The remaining seven (7) exploratory borings within the southern half of the Project parcel (B-01, B-02, B-03, B-07, B-08, B-09, and P-03), encountered artificial fill underlain by young alluvial fan deposits underlain by older alluvial fan deposits. Soils were defined by the following characteristics:

- Undocumented artificial fill: encountered to depths ranging from 2 feet to 7 feet below ground surface and mainly consisting of brown silt, clayey silt, and sandy silt in a dry to slightly moist, moderately firm to very stiff condition.
- Young alluvial fan deposits: encountered to a depth of 20 feet below ground surface and mainly consisting
 of light brown, brown, and tannish brown silty clay, clayey silt, sandy silt, and sand, in a dry to slightly moist,
 firm to very stiff/dense condition.
- Old alluvial fan deposits: encountered to a depth of 51.5 feet at termination of boring and mainly consisting
 of gray, tan, light brown, and brown clayey sand, silty sandy, sand, and gravelly sand in a dry to wet, medium
 dense to very dense condition.

Table 1. Summary of Subsurface Exploratory Borings – Alta California Geotechnical, Inc. 2020

Boring Number	Artificial Fill- Undocumented	Young Alluvial Fan Deposits	Old Alluvial Fan Deposits	Groundwater
B-01	6 inches* - 5 feet	5 feet - 20 feet	20 feet - 26 feet**	None encountered
B-02	8 inches* - 3.5 feet	3.5 feet - 15 feet	15 feet - 51.5 feet**	42 feet
B-03	6 inches* - 5 feet	5 feet - 10 feet	10 feet - 26 feet**	None encountered
B-04	6 inches* - 4 feet	None encountered	4 feet - 51.5 feet**	43 feet
B-05	7 inches* - 2.5 feet	None encountered	2.5 feet - 26 feet**	None encountered
B-06	5 inches* - 5 feet	None encountered	5 feet - 26 feet**	None encountered
B-07	7 inches* - 5 feet	5 feet - 10 feet	10 feet - 51.5 feet**	42.5 feet
B-08	6 inches* - 5 feet	5 feet - 15 feet	15 feet - 51.5 feet**	41 feet
B-09	8 inches* - 7 feet	7 feet - 20 feet	20 feet - 26 feet**	None encountered
P-01	8 inches* - 2 feet	None encountered	2 feet - 5 feet**	None encountered
P-02	7 inches* - 2 feet	None encountered	2 feet - 5 feet**	None encountered
P-03	Surface - 6.5 feet	6.5 feet - 10 feet**		

^{*}Top inches composed of asphaltic concrete over base



^{**}Denotes terminated depth of subsurface exploratory boring and not a change in soil designation

INTENTIONALLY LEFT BLANK



4 Research and Field Methodology

4.1 CHRIS Records Search

On September 3, 2020, Eastern Information Center (EIC) completed a records search of the CHRIS database for the Project site and a 0.5-mile radius. At the time the CHRIS records search was requested, the 1.5 miles utility line had not been added to the study area and only approximately one-half of the utility line was captured in the record search results.. A supplemental records search request was submitted on February 9, 2023 to capture the project area west of Phoenix Avenue. To date, Dudek has not received the supplemental records search results and due to limitations incurred by COVID and reduced staff at the EIC, the arrival of the results are unknown. Dudek reviewed the EIC records to determine whether the implementation of the Project would have the potential to impact known and unknown cultural resources. The search identified and collected the records for any previously recorded cultural resources and cultural resource studies and reviewed the following lists in an effort to identify resources meeting the respective criteria for the NRHP, the CRHR, the California Points of Historical Interest list, the California Historical Landmarks list, the Archaeological Determinations of Eligibility list, and the California State Historic Resources Inventory list. With respect to built environment resources, Dudek also reviewed the Built Environment Resources Database, California Inventory of Historical Resources (1976); Historical Maps; Local Inventories; and General Land Office and/or rancho plat maps. The records search results of maps, records, reports and a bibliography of all resources and prior cultural resource studies identified within 0.5-mile of the Project site are included in Confidential Appendix A.

Previously Conducted Cultural Resources Investigations

The CHRIS records indicate that five (5) previous cultural resources investigations have been conducted within the 0.5-mile radius of the Project site. These investigations were conducted between 1980 and 2010. None of these studies directly address the Project site. This suggests that the Project site has not been subject to evaluation for the presence of cultural resources prior to its current development. Table 2, below, provides reference information for the five (5) previously conducted cultural resources investigations within 0.5-mile of the Project site.

Table 2. Previously Conducted Cultural Resources Investigations Within 0.5-Mile of the Project Site

EIC ID	Author	Year	Report Title	Proximity to Project Site
RI-00939	Swenson, James D.	1980	Letter Report: SW 1/4 of the NW 1/4 of the SW 1/4 of Section 33, City of Riverside for Senior Citizens Center	Outside
RI-05899	Love, Bruce and Bai "Tom" Tang	2002	Historic Building Evaluation, 4922 and 4948 Arlington Avenue, City of Riverside, Riverside County, California	Outside
RI-06006	Tang, Bai "Tom", Michael Hogan, Josh Smallwood, and Daniel Ballester	2003	Historical/Archaeological Resources Survey Report, Tentative Tract Map No. 31333, 4928, & 4962, Dewey Avenue, City of Riverside, Riverside County, California	Outside

Table 2. Previously Conducted Cultural Resources Investigations Within 0.5-Mile of the Project Site

EIC ID	Author	Year	Report Title	Proximity to Project Site
RI-08229	McKenna, Jeanette, A.	2009	A Summary Report on the Proposed Improvements for the Ramona High School Campus in the City of Riverside, Riverside County, California	Outside
RI-08600	McKenna, Jeanette, A.	2010	Addendum Studies: A Summary Report on the Proposed Improvements for the Ramona High School Campus in the City of Riverside, Riverside County, California	Outside

Previously Recorded Cultural Resources

The CHRIS records indicate that no previously recorded cultural resources have been identified within or adjacent to the Project site. Nine (9) resources have been recorded within the surrounding 0.5-mile records search area. The identified cultural resources include one (1) historic-period archaeological site (CA-RIV-6403H/P-33-009544) and eight (8) historic-period built environment resources (P-33-011634, P-33-011635, P-33-012177, P-33-012178, P-33-012179, P-33-012180, P-33-012181, and P-33-012182). No prehistoric sites or resources documented to be of specific Native American origin have been previously recorded within the records search area or the Project site.

The eight (8) built environment resources consist of single-family residential properties built between the early to mid-twentieth century. All are either listed locally or eligible for local listing. The historic-period archaeological site is discussed in the following paragraph. Table 3, below, provides further details on all previously recorded cultural resources within the records search area.

CA-RIV-6403H/P-33-009544. The historic-period archaeological site measures 85 feet by 10 feet at an elevation of 775 feet above mean sea level. The site is located approximately 0.1 mile (528 feet) northwest of the Project parcel and within approximately 200 feet east of the offsite improvement along Streeter Avenue. M. Hogan and N. Johnson originally formally recorded CA-RIV-6403H/P-33-009544 in 1999. The site is documented as consisting of three (3) deteriorating concrete slabs and a light scatter of smokey glass fragments identified within a heavily disturbed and vacant property. Hogan posits that the slabs and artifact scatter are related to a structure depicted on a 1942 historical map that is in the same location as the site. The resource feature was determined not significant under CEQA and ineligible for listing on the CRHR. The desktop survey of aerial images conducted for the current study indicates that this resource has since been destroyed and the property redeveloped with a community complex. No subsurface excavations were conducted, and as a result, the horizontal and vertical extent of the resource is unknown.



Table 3. Previously Recorded Cultural Resources Within 0.5-Mile of the Project Site

Designation	Resource Description	Recorded By	NRHP/CRHR Eligibility	Approximate Distance from Site
CA-RIV- 6403H/P-33- 009544	Historic-period archaeological site: remnants of concrete slabs associated with a previously extant structure noted on 1942 historical map	1999 (Johnson, N. and M. Hogan)	6Z: Found ineligible for NRHP, CRHR, or Local designation through survey evaluation	0.1 mile northwest
P-33-011634	Built Environment: single- family property at 4922 Arlington Avenue built 1936	2002 (Tang, Bai "Tom")	5S1: Listed or designated locally City of Riverside "Structure of Merit"	0.3 mile east
P-33-011635	Built Environment: single- family property at 4948 Arlington Avenue built 1937	2002 (Tang, Bai "Tom")	5S1: Listed or designated locally City of Riverside "Structure of Merit"	0.3 mile east
P-33-012177	Built Environment: single- family property at 6735 Capistrano Way built ca. 1950	2000 (Tibbet,C.)	5D3: Appears to be a contributor to a district that appears eligible for local listing or designation through survey evaluation Contributor to Hardman Tracts Historic District, an eligible but not formally designated historic district.	<0.1 mile north
P-33-012178	Built Environment: single- family property at 6755 Capistrano Way built ca. 1950	2000 (Tibbet,C.)	5D3: Appears to be a contributor to a district that appears eligible for local listing or designation through survey evaluation Contributor to Hardman Tracts Historic District, an eligible but not formally designated historic district.	<0.1 mile north



Table 3. Previously Recorded Cultural Resources Within 0.5-Mile of the Project Site

Designation	Resource Description	Recorded By	NRHP/CRHR Eligibility	Approximate Distance from Site
P-33-012179	Built Environment: single- family property at 6765 Capistrano Way built ca. 1949	2000 (Tibbet,C.)	5D3: Appears to be a contributor to a district that appears eligible for local listing or designation through survey evaluation Contributor to Hardman Tracts Historic District, an eligible but not formally designated historic district.	<0.1 mile north
P-33-012180	Built Environment: single- family property at 6710 Streeter Avenue built ca. 1927	2000 (Tibbet,C.)	5S3: Appears to be individually eligible for local listing or designation through survey evaluation	0.1 mile north
P-33-012181	Built Environment: single- family property at 5218 Central Avenue built 1927	2000 (Tibbet,C.)	5S3: Appears to be individually eligible for local listing or designation through survey evaluation	0.1 mile north
P-33-012182	Built Environment: single- family property at 5181 Sierra Street built ca. 1948	2000 (Tibbet,C.)	5S3: Appears to be individually eligible for local listing or designation through survey evaluation	<0.1 mile north

4.2. Review of Academic Literature

1938 Kirkman-Harriman Historical Map

Dudek cultural resources specialists reviewed sources commonly identified though Tribal consultation, notably the 1938 Kirkman-Harriman Historical Map (Exhibit 2). Based on this map, the Project site is approximately 15 miles southwest of the San Bernardino Mountains, approximately 10 miles northeast of the Santa Ana Mountains, and approximately 5 miles south of the Jurupa Hills. The Project parcel is mapped 0.2-mile south of the historical route of the Santa Ana River and the utility line terminates adjacent to the southern bank of the Santa Ana River's historical route. In this portion of the map, the Santa Ana River and the Project site are encircled by two roadways. Approximately 1.5 miles to the north of the Project parcel and 1.3 miles north of the proposed utility line is an unnamed northeast southwest trending road. To the south, the northeast southwest trending "Spanish Town Road" intersects the Project site. Within the land between the roadways are two (2) unnamed Native American villages. The villages are north of the Santa Ana River and equidistant from the Project site, approximately 4.5 miles to the east and west.

While the "Spanish Town Road" as mapped intersects the Project site, no archaeological evidence of this feature was provided in the CHRIS records search results or review of other archaeological information. Additionally, the CHRIS results contained no archaeological evidence of the Native American villages within proximity to the Project site. This is likely because the nearest mapped villages are located outside the Project's 0.5-mile records search radius.



It should be noted that this map is highly generalized due to scale and age and may be somewhat inaccurate with regards to distance and location of mapped features. Additionally, this map was prepared based on review of historic documents and notes more than 100 years following secularization of the missions (in 1833). Although the map contains no specific primary references, it matches with the details documented by the Portolá expedition (circa 1769–1770). The map is a valuable representation of post-colonization mission history; however, it is limited to a specific period of Native American history and substantiation of the specific location and uses of the represented individual features should be verified by archaeological records and/or other primary documentation.

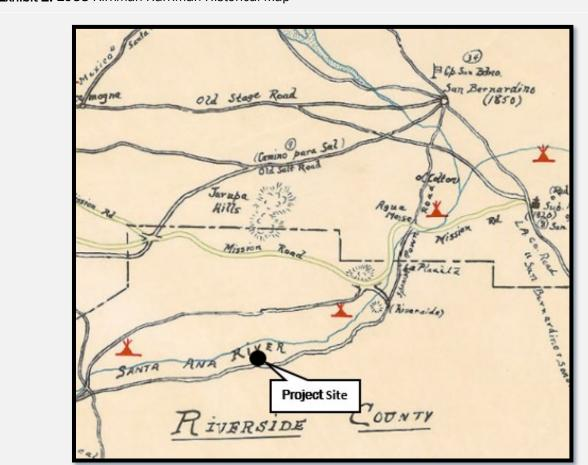


Exhibit 2. 1938 Kirkman-Harriman Historical Map

Source: Kirkman-Harriman 1937 Pictorial and Historical Map of San Bernardino: 1860-1937 AD

4.3 Native American Coordination

Native American Heritage Commission Sacred Land File

As part of the process of identifying cultural resources within or near the Project, on February 8, 2023, Dudek requested a search of the SLF maintained by the NAHC. The results of the SLF are negative. In compliance with AB 52, the City of Riverside has contacted all NAHC-listed traditionally geographically affiliated tribal representatives

that have requested project notification. Documents related to the NAHC SLF search are included in Confidential Appendix B.

It should be noted that Sacred Land Files maintained by the NAHC represent a curation of "ancient places of special religious or social significance to Native Americans and known ancient graves and cemeteries of Native Americans on private and public lands in California" (NAHC 2021) provided by Tribal entities and Native American representatives. For various reasons, Tribal entities and Native American representatives do no not always report sacred lands or tribal cultural resources (TCRs) to the NAHC; as such, the NAHC's SLF is not necessarily a comprehensive list of known TCRs, and searches of the SLF must be considered in concert with other research and not used as a sole source of information regarding the presence of TCRs. Additionally, results of the SLF provided relate to the general regional area within and surrounding the Project site and do not necessarily equate to the existence of resources within the specific area occupied by the Project site.

Assembly Bill 52

The Project is subject to compliance with AB 52 (PRC 21074), which requires consideration of impacts to TCRs as part of the CEQA process, and that the lead agency notify California Native American Tribal representatives that have requested notification who are traditionally or culturally affiliated with the geographic area of the Project site. All records of correspondence related to AB 52 notification and any subsequent consultation are on file with the City. A summary of the consultation record is provided and addressed in the tribal cultural resources section of the CEQA document developed for the Project.

4.4 Building Development and Archival Background Research

Previous Studies

City of Riverside General Plan 2025 Program, Section 5.5 Cultural Resources

Recirculated Draft Program Environmental Impact Report, City of Riverside General Plan 2025 Program (certified 2007), Section 5.5 Cultural Resources (City of Riverside 2007), documents cultural resources impacts related to the adoption and implementation of the General Plan. Included are sensitivity maps for archaeological and prehistoric cultural resources. The Project site falls within an area classified as "Unknown." Unknown areas are defined as follows:

- Primarily areas urbanized prior to the mid-1970s, as well as extant citrus groves surrounding the urbanized, built environment.
- Areas confined to the City's downtown area that were urbanized during the early and mid-1900s where the current environmental conditions may not reflect the original environmental conditions.
- Areas may contain buried archaeological deposits dating to the City's prehistoric and historical periods.
- Historical archaeological resources, such as buried hollow features containing historical refused deposits, are often associated with standing historical structures or the former location of historical structures.



City of Riverside Modernism Historic Context Statement

In 2009, the City of Riverside completed a Historic Context Statement and Survey addressing Modernism. This context is:

 2009, Teresa Grimes and Christina Chiang. City of Riverside Modernism Context Statement. Prepared for the City of Riverside Historic Preservation Program.

The Sears department store and auto center building at 5231 Arlington Avenue was identified, recorded, and evaluated as a historical resource as part of this study. The subject property was assigned status codes of 3CS: Appears eligible for CR as an individual property through survey evaluation and 5S3: Appears to be individually eligible for local listing or designation through survey evaluation. The subject property was not found eligible for the National Register as it was not yet 50 years of age at the time of the Riverside Modernism Historic Context Statement's completion and did not meet NRHP eligibility criterion considerations. The corresponding DPR form is included in Appendix C: Previous Evaluation.

Building Development and Archival Research

Building development and archival research were conducted for the subject property in an effort to establish a thorough and accurate historic context for the significance evaluations and to confirm the building development history of the subject property.

City of Riverside Building Permits

Dudek obtained building permits from the City of Riverside website. The permits received included building, plumbing, and electrical. Table 4 summarizes the building permits for the subject property. Illegible permits were excluded.

Table 4. Building Permits for 5261 Arlington Avenue

Permit Number	Year	Description of Work	Owner	Architect (A) / Builder (B) / Contractor (C)	Cost
4534	1963	Construct commercial building	Sears Roebuck & Co	Charles Luckman Associates (A); Lingrerot S M. C (B)	\$2,300,000
7528	1964	Construction of new building for key shop	Sears Roebuck & Co	Owner (C)	\$900
7146	1964	Signs	Sears Roebuck & Co	Crown Signs + Neon Company (C)	\$5,000
5825	1968	Extend roof	Sears Roebuck & Co	Illegible	\$300
3908	1968	60' x 12' patio cover	Sears Roebuck & Co	Illegible	\$1,440



Table 4. Building Permits for 5261 Arlington Avenue

Permit Number	Year	Description of Work	Owner	Architect (A) / Builder (B) / Contractor (C)	Cost
53975	1989	Interior demolition only	Sears Roebuck & Co	Illegible	None listed
C63964	1991	Tenant improvement (not specified)	Sears Roebuck & Co	Illegible	\$26,000
924714	1992	Four exterior illuminated signs: two Sears signs, and two auto center signs	Sears Roebuck & Co	Swain Sign Inc (C)	\$12,000
942426	1994	Demolition of 2,100 square foot canopy and slab	Sears Roebuck & Co	RAS Builders Inc (C)	\$4,500
991829	1999	Mechanical	Sears Roebuck & Co	DSG Mechanical Corporation (C)	\$125,000
991963	1999	Interior remodel	Sears Roebuck & Co	Industrial Contracting Engineers (C)	\$115,000
000198	2000	Resurface existing four signs and one new wall sign (merchandise pickup)	Sears Roebuck & Co	Certified Sign (C)	\$2,700
021431	2002	Chiller replacement; pump; electrical; mechanical; plumbing	Sears Roebuck & Co (tenant)	Peterson Hydraulics Inc (C)	\$8,000
012438	2002	Above ground oil storage tank	Attn D	PRC Mechanical (C)	\$65,000
041900	2004	Tear off and reroof	Attn D	Western Single Ply (C)	\$157,500
056075	2005	Electrical work for Avis Rental Counter and external sign	Attn D	William R. Meixner & Sons (C))	\$2,500

Museum of Riverside

Dudek contacted the Museum of Riverside for information about the subject property on May 10, 2022. As of October 4, 2022, Dudek has not received a reply from the Museum of Riverside.

Riverside Archives

Dudek contacted the Riverside Archives on May 10, 2022, and again on June 7, 2022, for information pertaining to the subject property. As of June 13, 2022, there was no response from the Riverside Archives.



Riverside Historical Society

Dudek contacted the Riverside Historical Society for information about the subject property on May 10, 2022. Dudek emailed the Riverside Historical Society on June 7, 2022, for more information pertaining to the history of the subject property. On June 9, 2022, Glenn Wenzel emailed to say they have no staff, but they have forwarded the request of information to several of their members. As of June 13, 2022, Dudek has not received a reply from members of the Riverside Historical Society.

Historical Newspaper Search

Dudek reviewed historical newspapers covering the subject property history and general Riverside history to understand the history and development of the area surrounding the subject property. All information obtained from the historical newspaper search was incorporated into the Definition of Area History (section 6 of this report).

Historical Topographic Maps

Dudek consulted historical topographic maps through the Nationwide Environmental Title Research, LLC (NETR) to better understand any natural or human-made changes to the Project site and surrounding area over time. Topographic maps depict elevation of the study area as well as the areas surrounding it and illustrate the location of roads and some buildings. Although topographic maps are not comprehensive, they are another tool in determining whether a study area has been disturbed and at times to what approximate depth. The review of available topographic maps includes the following years: 1901, 1905, 1911, 1927, 1939, 1942, 1955, 1960, 1962, 1969, 1975, 1981, 2012, 2015, and 2018 (NETR 2022a). Table 5, below, summarizes the results of the topographic maps review of the proposed Project site and surrounding properties for all available years.

While topographic maps are informative, they do not illustrate the minute changes that can occur to a landscape overtime and at times, are inconsistent with what is depicted year to year. Most often, structures depicted in topographical maps are limited to those with community or social significance (e.g., Firehouses or Hospitals), including additions or changes to roads and/or waterways. Nonetheless, the information gathered contributes to the understanding of the chronological development of a study area.

Table 5. Historical Topographic Map Review of the Project Site

Map Date	Observations and Findings
1901, 1905, 1911, 1927, 1939, 1942	The Project site is within the developing city grid. An east west trending road bisects the northern portion of the Project parcel. A single structure is within the Project parcel just north of the unnamed road.
1955, 1960, 1962	The map has been updated significantly by this time. The grid is expanding in all directions and infilling with single-family neighborhoods. The Project site is bordered by Arlington Avenue to the south, Streeter Street to the west, Sierra Street to the north, and residential neighborhood to the east. Directly north, west, and south is minorly developed with a few clusters of residential housing interspersed among orchards. Within the Project parcel are approximately five (5) structures along the eastern and southern boundaries.
1969, 1975, 1981	All structures aside from one along Streeter Avenue have been removed and replaced by the subject property. The Project parcel is fully developed at this time.
2012, 2015, 2018	The maps during these years no longer plot buildings, though buildings and structures are still extant on the Project site.



Historical Aerial Photographs

A review of historical aerial photographs for the Project site was conducted as part of the archival research effort from the following years: 1931, 1938, 1948, 1954, 1963, 1966, 1967, 1985, 1994, 2002, 2004, 2005, 2009, 2010, 2012, 2014, 2016, 2018. Through careful comparative review of historical aerials, changes to the landscape of a study area may be revealed. Disturbance to the study area is specifically important as it helps determine if soils within the study area are capable of sustaining intact archaeological deposits. Additionally, historical aerials have the potential to reveal whether a study area was subjected to alluvial deposits by way of flooding, debris flows or mudslides, as well as placement of artificial or foreign fill soils that may have buried intact archaeological deposits. Table 6, below, summarizes the results of the aerial photograph review of the Project site and surrounding properties for all available years (NETR 2022b; UCSB 2022).



Table 6. Historical Aerial Photograph Review of the Project Site

Photograph Year	Observations and Findings
1931	The first available aerial of the Project site is a 1931 photograph that shows the subject property and the surrounding area as farmland with small residences. The Project parcel is developed with one small residence surrounded by farmland. The land surrounding the Project parcel is divided into rectangles with a series of roads running north to south and east to west.
1938	The 1938 aerial photograph shows the Project parcel divided into four areas with a single residence located at the south end of the parcel. The surrounding area is partially developed with residences.
1948	The 1948 aerial photograph shows the Project parcel and surrounding area as farmland. Three residences are within the Project parcel. Residential development continues in the surrounding area.
1954	The Project parcel has four residences on site. The surrounding area is developed with residential tracts.
1963	The subject property has changed considerably between 1954 and 1963. Demolition of three residences on site has taken place. One residence remains on site, with the construction of a foundation for the future Sears department store and auto center building. The majority of the Project parcel has been stripped and graded.
1966	By 1966, the entire property has redeveloped from farmland and small residences to a commercial property with large sections of surface parking and ornamental trees that dot the perimeter of the buildings and parcel. The subject property displays the Sears department store and auto center building. The cross streets of the Project parcel, Arlington Avenue and Streeter Street, are widened. The area surrounding the Project parcel has developed with residential tracts to the north, west, and east, and with commercial development to the south.
1967	No discernible changes to the Project parcel.
1985	There are no discernible changes to the Project parcel. The parcel adjacent to the southwest corner of the Project was developed with a small commercial building, current Bank of America.
1994	No discernible changes to the Project parcel.
2002	The single remaining residence on site has been razed and replaced with parking.
2005,2009, 2010, 2012, 2014, 2016, 2018	There are no discernible changes to the subject property. North and south of the subject property is fully developed with residential tracts.

4.5 Pedestrian Survey

Field Methods

Dudek staff archaeologist Brenda Lee Rogers, BA, conducted an archaeological pedestrian survey of the Project site on February 7, 2023. Based on the existing Project site conditions, survey techniques were adjusted in accordance with the various levels of development and observable ground surface. Dudek employed an opportunistic survey approach due to the heavily developed nature of the Project site. The survey focused on identifying exposed ground surface within landscaped areas and edges of pavement. All available ground surface was inspected for prehistoric artifacts (e.g., flaked stone tools, tool-making debris, groundstone tools, ceramics,



fire-affected rock), soil discoloration that might indicate the presence of a cultural midden, soil depressions, features indicative of structures and/or buildings (e.g., standing exterior walls, post holes, foundations), and historical artifacts (e.g., metal, glass, ceramics, building materials).

Dudek Architectural Historian Caitlin Greeley, MA, and Allison Lyons, MSHP, conducted an intensive level survey of 5261 Arlington Avenue for historic built environment resources on May 11, 2022. The survey entailed walking only the exterior of the buildings on the subject property, documenting the property with notes and photographs, specifically noting character-defining features, spatial relationships, observed alterations, and examining any historic landscape features on the property.

All fieldwork was documented using field notes and an Apple Generation 6 iPad (iPad) equipped with ESRI Collector and Avenza PDF Maps software with close-scale georeferenced field maps of the Project site. Location-specific photographs were taken using the iPad's 8-mega-pixel resolution camera. All field notes, photographs, and records related to the current study are on file at Dudek's Pasadena, California office. All field practices met the Secretary of Interior's standards and guidelines for a cultural resources inventory.

Field Results

The archaeological survey was confined to the edges of the Project site, along the sidewalks on Arlington Avenue and Streeter Avenue, as well as within landscaped features that remain within the Project parcel. The exposed ground along the exterior edges provided fair to good visibility, but comprised approximately 1 percent of the Project site. Areas that contained observable exposed ground surface showed heavily disturbed fill soils. The remainder of the Project site is developed land consisting of asphalt parking lot and vacant buildings. Dudek did not conduct an archaeological pedestrian survey of this portion of the Project site given the lack of available exposed ground surface. No historic-period archaeological material or material of Native American origin was identified during the survey.

Dudek identified one building over 45 years old. The following sections provide a detailed physical description of the entire property and the associated significance evaluation of the Sears department store building and auto center under all applicable national and state designation criteria and integrity requirements.



5 Architectural Description

The subject property is comprised of a large commercial building connected to an auto center surrounded by a paved parking lot (See Figure 2. Project site). The Sears department store building is positioned in the middle of the parcel with the Sears auto center building is to the west.

Sears (1964)

The Sears department store building is a two-story Mid-Century Modern commercial building completed in 1964 (Exhibit 3). The two-story department store is rectangular in plan with a flat roof and is clad in concrete, brick, tile, and stone. The primary (south) elevation faces Arlington Avenue. It features an asymmetrical massing, horizontal planes, and contrasting materials of stone and tile with rectangular roof overhangs that wrap around the building. Palm trees are integrated into the overhangs located at the corners of the elevation. Above the horizontal plane is textured tile and an outline of a Sears sign that has been removed. The elevation features two entrances which have been boarded up with plywood. The entrances flank a rock wall and have no windows. The rear (north) elevation features a folded plate canopy supported by six posts and a breezeblock patio that wraps around to the side (west) elevation (Exhibit 4). The elevation has an asymmetrical arrangement of two doors and no windows. At the left of the elevation is a sloping loading area with five cargo bays. The side (west) elevation is clad in brick and concrete. The elevation is flat plane with a recessed alcove. The horizonal canopy bisecting the elevation has trees integrated at the corners of the elevation. It features an asymmetrical fenestration of one entrance that has been boarded up and no windows. An awning on the side (west) elevation of the building extends to the Auto Center. The side (east) elevation is clad in brick and has two entrances which have been covered with plywood. The entrances flank a rock wall with a horizontal canopy running along the elevation with rectangular canopies at the corners with palm trees incorporated into the design. Above the horizontal plane of the canopy is blank brickwork.

Sears Auto Center (1964)

Located to the west of the Sears department store building is the Auto Center. It has a rectangular plan, a flat roof, and is clad in metal sheet and brick. The primary (south) elevation features an asymmetrical arrangement of six garage doors next to a recessed alcove which has been boarded up (Exhibit 5). A horizontal plane extends along the elevation above the garage doors. The side (west) elevation features a rock-clad wall which forms a parapet with palm trees in front of it (Exhibit 6). The side (east) elevation has a recessed entrance which has been boarded up, with brick at the base of the elevation. The rear (north) elevation features a recessed alcove with a brick base, six bays of garage doors, and a horizontal canopy that extends along the elevation above.

Paved parking lots with landscaped meridians surround the buildings. Palm trees line the perimeter of the buildings and property, lining the edge of the subject property along Arlington Avenue and Streeter Avenue.

Identified Alterations

The following alterations to the Sears department store building were observed during the intensive-level survey. Unless indicated, the dates of these alterations are unknown:

Original SEARS signage has been moved, replaced, then removed





Exhibit 3. Primary (south) elevation, view looking northwest

Source: Dudek 2022, IMG_0566.



Exhibit 4. Rear (north) and side (west) elevations, view looking southeast



Source: Dudek 2022, IMG_0535

Exhibit 5. Primary (south) elevation of Auto Center, view looking north



Source: Dudek 2022, IMG_0522





Exhibit 6. Side (west) and primary (south) elevations of Auto Center, view looking northeast

Source: Dudek 2022, IMG_0527

INTENTIONALLY LEFT BLANK



6 Definition of Area History

6.1 Prehistoric Overview

Evidence for continuous human occupation in Southern California spans the last 10,000 years. Various attempts to parse out variability in archaeological assemblages over this broad period have led to the development of several cultural chronologies; some of these are based on geologic time, most are based on temporal trends in archaeological assemblages, and others are interpretive reconstructions. To be more inclusive, this research employs a common set of generalized terms used to describe chronological trends in assemblage composition: Paleoindian (pre-5500 BC), Archaic (8000 BC-AD 500), Late Prehistoric (AD 500–1769), and Ethnohistoric (post-AD 1769).

Paleoindian Period (pre-5500 BC)

Evidence for Paleoindian occupation in the region is tenuous. Our knowledge of associated cultural pattern(s) is informed by a relatively sparse body of data that has been collected from within an area extending from coastal San Diego, through the Mojave Desert, and beyond. One of the earliest dated archaeological assemblages in the region is located in coastal Southern California (though contemporaneous sites are present in the Channel Islands) derives from SDI-4669/W-12 in La Jolla. A human burial from SDI-4669 was radiocarbon dated to 9,590–9,920 years before present (95.4% probability) (Hector 2006). The burial is part of a larger site complex that contained more than 29 human burials associated with an assemblage that fits the Archaic profile (i.e., large amounts of ground stone, battered cobbles, and expedient flake tools). In contrast, typical Paleoindian assemblages include large stemmed projectile points, high proportions of formal lithic tools, bifacial lithic reduction strategies, and relatively small proportions of ground stone tools. Prime examples of this pattern are sites that were studied by Emma Lou Davis (1978) on Naval Air Weapons Station China Lake near Ridgecrest, California. These sites contained fluted and unfluted stemmed points and large numbers of formal flake tools (e.g., shaped scrapers, blades). Other typical Paleoindian sites include the Komodo site (MNO-679)—a multi-component fluted point site, and MNO-680—a single component Great Basined Stemmed point site (see Basgall et al. 2002). At MNO-679 and -680, ground stone tools were rare while finely made projectile points were common.

Warren et al. (2004) claimed that a biface manufacturing tradition present at the Harris site complex (SDI-149) is representative of typical Paleoindian occupation in the San Diego region that possibly dates between 10,365 and 8200 BC (Warren et al. 2004). Termed San Dieguito (see also Rogers 1945), assemblages at the Harris site are qualitatively distinct from most others in region because the site has large numbers of finely made bifaces (including projectile points), formal flake tools, a biface reduction trajectory, and relatively small amounts of processing tools (see also Warren 1968). Despite the unique assemblage composition, the definition of San Dieguito as a separate cultural tradition is hotly debated. Gallegos (1987) suggested that the San Dieguito pattern is simply an inland manifestation of a broader economic pattern. Gallegos's interpretation of San Dieguito has been widely accepted in recent years, in part because of the difficulty in distinguishing San Dieguito components from other assemblage constituents. In other words, it is easier to ignore San Dieguito as a distinct socioeconomic pattern than it is to draw it out of mixed assemblages.

The large number of finished bifaces (i.e., projectile points and non-projectile blades), along with large numbers of formal flake tools at the Harris site complex, is very different than nearly all other assemblages throughout the

region, regardless of age. Warren et al. (2004) made this point, tabulating basic assemblage constituents for key early Holocene sites. Producing finely made bifaces and formal flake tools implies that relatively large amounts of time were spent for tool manufacture. Such a strategy contrasts with the expedient flake-based tools and cobblecore reduction strategy that typifies non-San Dieguito Archaic sites. It can be inferred from the uniquely high degree of San Dieguito assemblage formality that the Harris site complex represents a distinct economic strategy from non-San Dieguito assemblages.

San Dieguito sites are rare in the inland valleys, with one possible candidate, RIV-2798/H, located on the shore of Lake Elsinore. Excavations at Locus B at RIV-2798/H produced a toolkit consisting predominately of flaked stone tools, including crescents, points, and bifaces, and lesser amounts of groundstone tools, among other items (Grenda 1997). A calibrated and reservoir-corrected radiocarbon date from a shell produced a date of 6630 BC. Grenda (1997) suggested this site represents seasonal exploitation of lacustrine resources and small game and resembles coastal San Dieguito assemblages and spatial patterning.

If San Dieguito truly represents a distinct socioeconomic strategy from the non-San Dieguito Archaic processing regime, its rarity implies that it was not only short-lived, but that it was not as economically successful as the Archaic strategy. Such a conclusion would fit with other trends in Southern California deserts, where hunting-related tools were replaced by processing tools during the early Holocene (see Basgall and Hall 1990).

Archaic Period (8000 BC - AD 500)

The more than 2,500-year overlap between the presumed age of Paleoindian occupations and the Archaic period highlights the difficulty in defining a cultural chronology in Southern California. If San Dieguito is the only recognized Paleoindian component in the coastal Southern California, then the dominance of hunting tools implies that it derives from Great Basin adaptive strategies and is not necessarily a local adaptation. Warren et al. (2004) admitted as much, citing strong desert connections with San Dieguito. Thus, the Archaic pattern is the earliest local socioeconomic adaptation in the region (see Hale 2001, 2009).

The Archaic pattern, which has also been termed the Millingstone Horizon (among others), is relatively easy to define with assemblages that consist primarily of processing tools, such as millingstones, handstones, battered cobbles, heavy crude scrapers, incipient flake-based tools, and cobble-core reduction. These assemblages occur in all environments across the region with little variability in tool composition. Low assemblage variability over time and space among Archaic sites has been equated with cultural conservatism (see Basgall and Hall 1990; Byrd and Reddy 2002; Warren 1968; Warren et al. 2004). Despite enormous amounts of archaeological work at Archaic sites, little change in assemblage composition occurred until the bow and arrow was adopted around AD 500, as well as ceramics at approximately the same time (Griset 1996; Hale 2009). Even then, assemblage formality remained low. After adoption of the bow, small arrow points appear in large quantities and already low amounts of formal flake tools are replaced by increasing amounts of expedient flake tools. Similarly, shaped millingstones and handstones decreased in proportion relative to expedient, unshaped ground stone tools (Hale 2009). Thus, the terminus of the Archaic period is equally as hard to define as its beginning because basic assemblage constituents and patterns of manufacturing investment remain stable, complemented only by the addition of the bow and ceramics.



Late Prehistoric Period (AD 500-1769)

The period of time following the Archaic and before Ethnohistoric times (AD 1769) is commonly referred to as the Late Prehistoric (Rogers 1945; Wallace 1955; Warren et al. 2004); however, several other subdivisions continue to be used to describe various shifts in assemblage composition. In general, this period is defined by the addition of arrow points and ceramics, as well as the widespread use of bedrock mortars. The fundamental Late Prehistoric assemblage is very similar to the Archaic pattern, but includes arrow points and large quantities of fine debitage from producing arrow points, ceramics, and cremations. The appearance of mortars and pestles is difficult to place in time because most mortars are on bedrock surfaces. Some argue that the Ethnohistoric intensive acorn economy extends as far back as AD 500 (Bean and Shipek 1978). However, there is no substantial evidence that reliance on acorns, and the accompanying use of mortars and pestles, occurred before AD 1400. Millingstones and handstones persisted in higher frequencies than mortars and pestles until the last 500 years (Basgall and Hall 1990); even then, weighing the economic significance of millingstone-handstone versus mortar-pestle technology is tenuous due to incomplete information on archaeological assemblages.

6.2 Ethnographic Overview

The history of the Native American communities prior to the mid-1700s largely relies on later mission-period and early ethnographic accounts. The first records of the Native American inhabitants of the region come predominantly from European merchants, missionaries, military personnel, and explorers. These brief, and generally peripheral, accounts were prepared with the intent of furthering respective colonial and economic aims, often combined with observations of the landscape. They were not intended to be unbiased accounts regarding the cultural structures and community practices of the newly encountered cultural groups. The establishment of the missions in the region brought more extensive documentation of Native American communities, though these groups did not become the focus of formal and in-depth ethnographic study until the early twentieth century (Bean and Shipek 1978; Boscana 1846; Geiger and Meighan 1976; Harrington 1934; Laylander 2000; Sparkman 1908; White 1963). The principal intent of these researchers was to record the precontact, culturally specific practices, ideologies, and languages that had survived the destabilizing effects of missionization and colonialism. This research, often understood as "salvage ethnography," was driven by the understanding that traditional knowledge was being lost due to the impacts of modernization and cultural assimilation. Alfred Kroeber applied his "memory culture" approach (Lightfoot 2005, p. 32) by recording languages and oral histories within the region. Ethnographic research by Dubois, Kroeber, Harrington, Spier, and others during the early twentieth century seemed to indicate that traditional cultural practices and beliefs survived among local Native American communities.

It is important to note that even though there were many informants for these early ethnographies who were able to provide information from personal experiences about native life before the Europeans, a significantly large proportion of these informants were born after 1850 (Heizer and Nissen 1973); therefore, the documentation of pre-contact, aboriginal culture was being increasingly supplied by individuals born in California after considerable contact with Europeans. As Robert F. Heizer (1978) stated, this is an important issue to note when examining these ethnographies, since considerable culture change had undoubtedly occurred by 1850 among the Native American survivors of California. This is also a particularly important consideration for studies focused on TCRs, where concepts of "cultural resource" and the importance of traditional cultural places are intended to be interpreted based on the values expressed by present-day Native American representatives and may vary from archaeological values (Giacinto 2012).

Based on ethnographic information, it is believed that at least 88 different languages were spoken from Baja California Sur to the southern Oregon state border at the time of Spanish contact (Johnson and Lorenz 2006, p. 34). The distribution of recorded Native American languages has been dispersed as a geographic mosaic across California through six primary language families (Golla 2007).

Victor Golla has contended that one can interpret the amount of variability within specific language groups as being associated with the relative "time depth" of the speaking populations (Golla 2007, p. 80) A large amount of variation within the language of a group represents a greater time depth then a group's language with less internal diversity. One method that he has employed is by drawing comparisons with historically documented changes in Germanic and Romantic language groups. Golla has observed that the "absolute chronology of the internal diversification within a language family" can be correlated with archaeological dates (2007, p. 71). This type of interpretation is modeled on concepts of genetic drift and gene flows that are associated with migration and population isolation in the biological sciences.

The tribes of this area have traditionally spoken Takic languages that may be assigned to the larger Uto-Aztecan family (Golla 2007, p. 74). These groups include the Gabrielino, Cahuilla, and Luiseño Golla has interpreted the amount of internal diversity within these language-speaking communities to reflect a time depth of approximately 2,000 years. Other researchers have contended that Takic may have diverged from Uto-Aztecan ca. 2600 BC-AD 1, which was later followed by the diversification within the Takic speaking tribes, occurring approximately 1500 BC-AD 1000 (Laylander 2010).

Gabrielino (Gabrieleño)/Tongva

The archaeological record indicates that the Gabrielino arrived in the Los Angeles Basin around 500 B.C. Surrounding native groups included the Chumash and Tataviam to the northwest, the Serrano and Cahuilla to the northeast, and the Juaneño and Luiseño to the southeast.

The names by which Native Americans identified themselves have, for the most part, been lost and replaced by those derived by the Spanish people administering the local Missions. These names were not necessarily representative of a specific ethnic or tribal group, and traditional tribal names are unknown in the post-Contact period. The name "Gabrielino" was first established by the Spanish from the San Gabriel Mission and included people from the established Gabrielino area as well as other social groups (Bean and Smith 1978; Kroeber 1925). Many modern Native Americans commonly referred to as Gabrielino identify themselves as descendants of the indigenous people living across the plains of the Los Angeles Basin and refer to themselves as the Tongva (King 1994). This term is used here in reference to the pre-Contact inhabitants of the Los Angeles Basin and their descendants.

The Tongva established large, permanent villages along rivers and streams, and lived in sheltered areas along the coast. Tongva lands included the greater Los Angeles Basin and three Channel Islands, San Clemente, San Nicolas, and Santa Catalina and stretched from the foothills of the San Gabriel Mountains to the Pacific Ocean. Tribal population has been estimated to be at least 5,000 (Bean and Smith 1978), but recent ethnohistoric work suggests a much larger population, approaching 10,000 (O'Neil 2002). Archaeological sites composed of villages with various sized structures have been identified through the Los Angeles Basin. Within the permanent village sites, the Tongva constructed large, circular, domed houses made of willow poles thatched with tule, each of which could hold upwards of 50 people (Bean and Smith 1978). Other structures constructed throughout the villages probably



served as sweathouses, menstrual huts, ceremonial enclosures, and communal granaries. Cleared fields for races and games, such as lacrosse and pole throwing, were created adjacent to Tongva villages (McCawley 1996).

The largest, and best documented, ethnographic Tongva village in the Gabrieleño territory was likely that of Yanga (also known as Yaangna, Janga, and Yabit), which was in the vicinity of the downtown Los Angeles (McCawley 1996: 56-57; NEA and King 2004). This village was reportedly first encountered by the Portola expedition in 1769. In 1771, Mission San Gabriel was established. Yanga provided a large number of the individuals to this mission; however, following the founding of the Pueblo of Los Angeles in 1781, opportunities for local paid work became increasingly common, which had the result of reducing the number of Native American neophytes from the immediately surrounding area (NEA and King 2004). Mission records indicate that 179 Gabrieleno inhabitants of Yanga became members of San Gabriel Mission (NEA and King 2004: 104). Based on this information, Yanga may have been the most populated village in the Western Gabrieleno territory. Second in size, and less thoroughly documented, the village of Cahuenga was located just north of the Cahuenga Pass.

The Tongva subsistence economy was centered on gathering and hunting. The surrounding environment was rich and varied, and the tribe exploited mountains, foothills, valleys, deserts, riparian, estuarine, and open and rocky coastal eco-niches. Like that of most native Californians, acorns were the staple food (an established industry by the time of the early Intermediate Period). Acorns were supplemented by the roots, leaves, seeds, and fruits of a wide variety of flora (e.g., islay, cactus, yucca, sages, and agave). Fresh water and saltwater fish, shellfish, birds, reptiles, and insects, as well as large and small mammals, were also consumed (Bean and Smith 1978:546; Kroeber 1925; McCawley 1996).

Tools and implements used by the Tongva to gather and collect food resources included the bow and arrow, traps, nets, blinds, throwing sticks and slings, spears, harpoons, and hooks. Trade between the mainland and the Channel Islands Groups was conducted using plank canoes as well as tule balsa canoes. These canoes were also used for general fishing and travel (McCawley 1996). The collected food resources were processed food with hammerstones and anvils, mortars and pestles, manos and metates, strainers, leaching baskets and bowls, knives, bone saws, and wooden drying racks. Catalina Island steatite was used to make ollas and cooking vessels (Blackburn 1963; Kroeber 1925; McCawley 1996).

The Chinigchinich religion, centered on the last of a series of heroic mythological figures, was the basis of religious life at the time of Spanish contact. The Chinigchinich religion not only provided laws and institutions, but it also taught people how to dance, which was the primary religious act for this society. The Chinigchinich religion seems to have been relatively new when the Spanish arrived. It was spreading south into the Southern Takic groups even as Christian missions were being built. This religion may be the result of a mixture of native and Christian belief systems and practices (McCawley 1996).

Inhumation of deceased Tongva was the more common method of burial on the Channel Islands while neighboring mainland coast people performed cremation (Harrington 1942; McCawley 1996). Cremation ashes have been found buried within stone bowls and in shell dishes (Ashby and Winterbourne 1966), as well as scattered among broken ground stone implements (Cleland et al. 2007). Supporting this finding in the archaeological record, ethnographic descriptions have provided an elaborate mourning ceremony. Offerings varied with the sex and status of the deceased (Johnston 1962; McCawley 1996; Reid 1926). At the behest of the Spanish missionaries, cremation essentially ceased during the post-Contact period (McCawley 1996).



Cahuilla

The name "Cahuilla" is possibly derived from a native word meaning a "master, boss" (Bean 1978: 575). 'Ivi'lyu'atam is the traditional term for the linguistically and culturally defined Cahuilla cultural nationality, and "refers to persons speaking the Cahuilla language and recognizing a commonly shared cultural heritage" (Bean 1972: 85). Some scholars (e.g., Moratto 1984: 559) suggest that the Cahuilla migrated to southern California about 2,000 to 3,000 years ago, most likely from southern Sierra Nevada ranges of east-central California with other related socio-linguistic groups (i.e. the Takic speakers). The Cahuilla then settled in a territory that extended west to east from the present-day City of Riverside to the central portion of the Salton Sea in the Colorado Desert, and south to north from Lake Elsinore to the San Bernardino Mountains. While 60% of Cahuilla territory was located in the Lower Sonoran Desert environment, 75% of their diet from plant resources was acquired in the Upper Sonoran and Transition environmental zones (Bean 1978: 576).

The Cahuilla had three primary levels of socio-political organization (Bean 1978). The highest level was the cultural nationality, encompassing everyone speaking a common language. Next were the two patrimoieties of the Wildcats (*tuktum*) and the Coyotes (*'istam*). Every clan of the Cahuilla fell into one or the other of these moieties. The third basic level consisted of the numerous political-ritual-corporate units called sibs, or patrilineal clans (Bean 1978). While anthropologists have designated groups of Cahuilla clans by their geographical location into Pass, Desert, and Mountain, suggesting dialectic and ceremonial differences between these groupings, these social and linguistic areas were more a result of proximity than actual social connections. In reality, there was a continuum of minor differences from one clan to the next. Lineages within a clan cooperated in defense, in community subsistence activities, and in religious ceremonies. While most lineages owned their own village site and particular resource area, much of the territory was open to all Cahuilla people.

Cahuilla villages were usually located in canyons or on alluvial fans near a source of accessible water, such as springs or where large wells could be dug. Each family and lineage had their houses (*kish*) and granaries for the storage of food, and ramadas for work and cooking. There would often be sweat houses and song houses (for non-religious music). Each community also had a separate house for the lineage or clan leader. There was a ceremonial house, or *kis ?ámnawet*, associated with the clan leader, where major religious ceremonies were held. Houses and ancillary structures were often spaced apart, and a "village" could spread out over a mile or two.

A wide variety of tools and implements were employed by the Cahuilla to gather and collect food resources. For the hunt, these included the bow and arrow, traps, nets, slings and blinds for hunting land mammals and birds, and nets for fish in Holocene-epoch Lake Cahuilla. Rabbits and hares were commonly taken with the throwing stick, but communal hunts for these animals utilized tremendously large nets and clubs for mass-capture. Foods were processed with a variety of tools, including portable stone mortars, bedrock mortars and pestles, basket hopper mortars, manos and metates, bedrock grinding slicks, hammerstones and anvils, woven strainers and winnowers, leaching baskets and bowls, woven parching trays, knives, bone saws, and wooden drying racks. Food was consumed from a number of woven and carved wood vessels and pottery vessels. The ground meal and unprocessed hard seeds were stored in large finely woven baskets, and the unprocessed mesquite beans were stored in large granaries woven of willow branches and raised off the ground on platforms to keep it from vermin. Pottery vessels were made by the Cahuilla, and also traded from the Yuman-speaking groups across the Colorado River and to the south.

By 1819, several Spanish mission outposts, known as asistencias, were established near Cahuilla territory at San Bernardino and San Jacinto, but interaction with Europeans was not as intense in the interior Cahuilla region as it

was for coastal groups. The topography and lack of water also made the area less attractive to colonists than the coastal valley regions. By the 1820s, however, the Pass Cahuilla were experiencing consistent contact with the ranchos of Mission San Gabriel, while the individuals and families of the Mountain branch of the Cahuilla were frequently employed by private rancheros and were also recruited to Mission San Luis Rey.

By the 1830s, Mexican ranchos were located near Cahuilla territory along the upper Santa Ana and San Jacinto rivers, thus introducing the Cahuilla to ranching and an extension of traditional agricultural techniques. The Bradshaw Trail was established in 1862 and was the first major east-west stage and freight route through the Coachella Valley. Traversing San Gorgonio Pass, the trail connected gold mines on the Colorado River with the coast. Bradshaw based his trail on the Cocomaricopa Trail, with maps and guidance provided by local Native Americans. Journals by early travelers along the Bradshaw Trail told of encountering Cahuilla villages and walk-in wells during their journey through the Coachella Valley.

The continuing expansion of immigrants into the region introduced the Cahuilla to European diseases. The single worst recorded event was a smallpox epidemic in 1862–63. By 1891, only 1,160 Cahuilla remained in their traditional territory, down from a population of 6,000–10,000 (Bean 1978). By 1974, approximately 900 people claimed Cahuilla descent, most living on reservations.

Between 1875 and 1891, the United States established ten reservations for the Cahuilla within their territory (Agua Caliente, Augustine, Cabazon, Cahuilla, Los Coyotes, Morongo, Ramona, Santa Rosa, Soboba, and Torres-Martinez). Four of the reservations are shared with other groups, including the Chemehuevi, Cupeño, and Serrano (Bean 1978).

Luiseño

The Luiseño language belongs to the Cupan group of the Takic language branch of the Uto-Aztecan language family. Luiseño is a term given to Native Americans under the administration of Mission San Luis Rey, and later applied specifically to the Payomkawichum ethnic nation who were present in the region where the mission was founded. Meaning the "western people," the name Payomkawichum can also be applied to the closely related coastal Luiseño who lived north of the mission.

Luiseño territory was situated in the north half of San Diego County and the western edge of Riverside County. Their lands encompassed the southern Santa Margarita Mountains and the Palomar Mountains, and their foothills to the Pacific Ocean. The territory extended eastward into the San Jacinto Valley and the western foothills of the San Jacinto Mountains. Their neighbors to the southwest were the Juaneño (Acjachemen) who spoke a Luiseño dialect; the Cahuilla and Cupeño to the east who spoke other Takic Cupan languages; and the Ipai (Kumeyaay) to the south who spoke a California-Delta Yuman language. Today, many contemporary Juaneño and coastal Luiseño identify themselves as descendants of the indigenous people living in the local area, termed the Acjachemen Nation.

The Luiseño resided in permanent villages and associated seasonal camps. Village population ranged from 50–400 with social structure based on lineages and clans. A single lineage was generally represented in smaller villages, while multiple lineages and a dominant clan presided in larger villages. Each clan/village owned a resource territory and was politically independent, yet maintained ties to others through economic, religious, and social networks in the immediate region. There were contact period villages in the vicinity of this segment, near the towns of Vista, San Marcos, and Escondido, but researchers have been unable to place rancheria names from the mission registers with these locations.



Like other Indigenous California groups, the primary food staple was the acorn (Bean and Shipek 1978), supplemented by other plant resources, fish, shellfish, waterfowl, and marine and terrestrial mammals. Villages were situated near reliable sources of water, needed for the daily leaching of milled acorn flour. Other plant foods included pine nuts and grass seeds, manzanita, sunflower, sage, chia, lemonade berry, wild rose, holly-leaf cherry, prickly pear, and lamb's quarter. Large and small prey included deer, antelope, rabbit, jackrabbit, wood rat, mice, and ground squirrel, as well as quail, ducks, and other birds. Fish, such as trout, were caught in rivers and creeks.

The first direct European contact with the Luiseño occurred in July 1769 with the Spanish expedition led by Gaspar de Portolá. During the next six years, eight missions and forts were founded north and south of Luiseño territory. In 1776, Mission San Juan Capistrano was founded less than 10 miles north, and the populations of five northern Luiseño villages had been halved within 15 years. In 1798, Mission San Luis Rey was established within Luiseño territory, and the proselytizing among the Payomkawichum began in earnest. The Luiseño were not forcibly removed to the mission and consequently, the disruption of traditional lifeways and deaths from introduced diseases were not as devastating as they were for many other Indigenous Californian groups.

Several Luiseño leaders signed the statewide 1852 treaty, locally known as the Treaty of Temecula (an interior Luiseño village), but the U.S. Congress never ratified it. By 1875, however, reservations for the Luiseño were established in the Palomar Mountains and nearby valleys, including Pala, Pauma, Rincon, Pechanga, La Jolla, and San Pasqual. No reservations were established for the remaining coastal people, whose lands had already been usurped by the Mexican ranchos.

6.3 Historic Period Overview

The written history of the State of California is generally divided into three periods: the Spanish Period (1769–1821), Mexican Period (1821–1846), and American Period (1846–present). Although Spanish, Russian, and British explorers visited the area for brief periods between 1529 and 1769, the Spanish Period in California begins with the establishment in 1769 of a settlement at San Diego and the founding of Mission San Diego de Alcalá, the first of 21 missions constructed between 1769 and 1823. Independence from Spain in 1821 marks the beginning of the Mexican Period, and the signing of the Treaty of Guadalupe Hidalgo in 1848, ending the Mexican–American War, signals the beginning of the American Period when California became a territory of the United States.

Spanish Period (1769-1821)

Spanish explorers made sailing expeditions along the coast of southern California between the mid-1500s and mid-1700s. In search of the legendary Northwest Passage, Juan Rodríquez Cabríllo stopped in 1542 at present-day San Diego Bay. With his crew, Cabríllo explored the shorelines of present Catalina Island as well as San Pedro and Santa Monica Bays. Much of the present California and Oregon coastline was mapped and recorded in the next half-century by Spanish naval officer Sebastián Vizcaíno. Vizcaíno's crew also landed on Santa Catalina Island and at San Pedro and Santa Monica Bays, giving each location its long-standing name. The Spanish crown laid claim to California based on the surveys conducted by Cabríllo and Vizcaíno (Bancroft 1885; Gumprecht 1999).

More than 200 years passed before Spain began the colonization and inland exploration of Alta California. The 1769 overland expedition by Captain Gaspar de Portolá marks the beginning of California's Historic period, occurring just after the King of Spain installed the Franciscan Order to direct religious and colonization matters in assigned territories of the Americas. With a band of 64 soldiers, missionaries, Baja (lower) California Native Americans, and Mexican civilians, Portolá established the Presidio of San Diego, a fortified military outpost, as the

first Spanish settlement in Alta California. In July of 1769, while Portolá was exploring southern California, Franciscan Fr. Junípero Serra founded Mission San Diego de Alcalá at Presidio Hill, the first of the 21 missions that would be established in Alta California by the Spanish and the Franciscan Order between 1769 and 1823.

The Portolá expedition first reached the present-day boundaries of Los Angeles in August 1769, thereby becoming the first Europeans to visit the area. Father Crespi named "the campsite by the river Nuestra Señora la Reina de los Angeles de la Porciúncula" or "Our Lady the Queen of the Angeles of the Porciúncula." Two years later, Friar Junípero Serra returned to the valley to establish a Catholic mission, the Mission San Gabriel Arcángel, on September 8, 1771 (Kyle 2002). In 1795, Father Fermin de Lasuén ordered a report to identify potential new mission sites. As a result, the Francisco Reyes Rancho was proposed as the site for the new Mission San Fernando Rey de España (Perkins 1957). Mission San Fernando Rey de España was established nearly 30 years later on September 8, 1797. The mission, founded in 1797, was ultimately located elsewhere; however, Mission San Fernando Rey de España acquired the headwaters of the Santa Clara River east from Piru and named the land Rancho San Francisco. Shortly thereafter, many of the local Tataviam people were removed from their homeland and relocated to the mission where many of their traditional lifeways were no longer feasible.

Mexican Period (1821–1846)

A major emphasis during the Spanish Period in California was the construction of missions and associated presidios to integrate the Native American population into Christianity and communal enterprise. Incentives were also provided to bring settlers to pueblos or towns, but just three pueblos were established during the Spanish Period, only two of which were successful and remain as California cities (San José and Los Angeles). Several factors kept growth within Alta California to a minimum, including the threat of foreign invasion, political dissatisfaction, and unrest among the indigenous population. After more than a decade of intermittent rebellion and warfare, New Spain (Mexico and the California territory) won independence from Spain in 1821. In 1822, the Mexican legislative body in California ended isolationist policies designed to protect the Spanish monopoly on trade, and decreed California ports open to foreign merchants (Dallas 1955).

Extensive land grants were established in the interior during the Mexican Period, in part to increase the population inland from the more settled coastal areas where the Spanish had first concentrated their colonization efforts. The secularization of the missions (enacted 1833) following Mexico's independence from Spain resulted in the subdivision of former mission lands and establishment of many additional ranchos.

During the supremacy of the ranchos (1834–1848), landowners largely focused on the cattle industry and devoted large tracts to grazing. Cattle hides became a primary southern California export, providing a commodity to trade for goods from the east and other areas in the United States and Mexico. The number of nonnative inhabitants increased during this period because of the influx of explorers, trappers, and ranchers associated with the land grants. The rising California population contributed to the introduction and rise of diseases foreign to the Native American population, who had no associated immunities.

American Period (1846-Present)

War in 1846 between Mexico and the United States precipitated the Battle of Chino, a clash between resident Californios and Americans in the San Bernardino area. The Mexican-American War ended with the Treaty of Guadalupe Hidalgo in 1848, ushering California into its American Period. The tenth article of the Treaty of Guadalupe Hidalgo addressed the status of the titles to private land grants in the territories that were acquired by



the United States from the Mexican government. An excerpt of the response from the commissioners of the United States regarding the tenth article, signed on May 26, 1948, is provided here:

...with full powers from their Government to make to the Mexican Republic suitable explanations in regard to the amendments which the Senate and Government of the said United States have made in the treaty of peace...The American Government by suppressing the Xth article of the treaty of Guadelupe did not in any way intend to annul the grants of lands made by Mexico in the ceded territories. ***Conformably to the law of the United States, legitimate titles to every description of property, personal and real, existing in the ceded territories are those which are legitimate titles under the Mexican law in California *** up to the 13th of May, 1846 *** [Baker 1914: 236]

Following the Treaty of Guadalupe Hidalgo and subsequently, the admission of California as a state in 1850 with the Compromise of 1850, which also designated Utah and New Mexico (with present-day Arizona) as U.S. Territories (Waugh 2003), the Congress of the United States established the Board of Land Commissioners, to determine which private lands granted by the Mexican government prior to the Treaty of Guadalupe Hidalgo, would be honored. The California Land Act of 1851 became law on March 3, 1851. The California Land Act of 1851 was comprised of a three-member Board of Land Commission, an entity responsible for determining the validity of prior Spanish and Mexican land grants (State Lands Commission 1982). Essentially, under this Act, private landowners or grantees of land granted by the Spanish and Mexican government had the burden of proving their claim of ownership by presenting their titles for confirmation before the Board of Land Commissioners (State Lands Commission 1982). Following the initial confirmation of a private land claim by the Board of Land Commissioners, the claims were subjected to appeals to the District Court and Supreme Court until the Board of Land Commissioners confirmation was either upheld or reversed (State Lands Commission 1982). In addition to this process, a survey of the land was to be performed at the expense of the claimant and once this step was completed, the claimant would petition the General Land Office for a final patent; however, given the time and expenses involved with seeing a claim through to the end, some claimants would be forced to sell the land (State Lands Commission 1982).

The California State Surveyor-General, James T. Stratton, documented the list of private land claims within California in his incomplete report for August 1, 1879 to August 1, 1880 titled "Report of Spanish or Mexican Grants in California." The California State Lands Commission took over the role of updating and completing the list following the shutdown of the Surveyor-General's office in August 1929. The format for the listing involves: county names in alphabetical order; the patented private land claim (ranchos); the name of the final patentee (claimant or confirmee); date of patent or date the rancho was confirmed; acreage; and the public land survey system area (Township, Range, and Meridian). Records held by the Bureau of Land Management (BLM), the final authority confirming ownership, were referenced to address conflicts with the list information (State Lands Commission 1982). Ultimately, a total of 71 patents recorded in Los Angeles County between 1858 and 1923 are associated with entries issued by the United States confirming the titles to the private land grants (State Lands Commission 1982: 49-58). The largest patented grant was the Ex-Mission San Fernando, which was granted to Eulogio F. de Celis on January 8, 1873 as number 410 on the Rancho Plat assigned by the BLM, and encompassed a total area of 116,858.46 acres (State Lands Commission 1982: 46).

Horticulture and livestock, based primarily on cattle as the currency and staple of the rancho system, continued to dominate the southern California economy through 1850s. The Gold Rush began in 1848, and with the influx of people seeking gold, cattle were no longer desired mainly for their hides but also as a source of meat and other goods. During the 1850s cattle boom, rancho vaqueros drove large herds from southern to northern California to feed that region's burgeoning mining and commercial boom. Cattle were at first driven along major trails or roads

such as the Gila Trail or Southern Overland Trail, then were transported by trains when available. The cattle boom ended for southern California as neighbor states and territories drove herds to northern California at reduced prices. Operation of the huge ranchos became increasingly difficult, and droughts severely reduced their productivity (Cleland 2005).

Development of Riverside

In March of 1870, John Wesley North issued a circular entitled "A Colony for California" to promote the idea of founding an agriculture-based colony in California. Prospective investors met in Chicago on May 18, 1870, forming the Southern California Colony Association. This success prompted North to head to Los Angeles, where he arrived on May 26, 1870, with the intention of settling the colony near Los Angeles. However, the Association directors decided on the Jurupa Rancho along the banks of the Santa Ana River, purchasing it from the California Silk Association in August 1870. By the end of the year, present-day Riverside was surveyed and platted with 10-acre parcels and a one-square-mile townsite. North then assumed residence on site for the purpose of surveying and developing the colony. He envisioned small-scale farmers growing fruits appropriate to paradise: oranges, lemons, figs, walnuts, olives, almonds, grapes, sweet potatoes, sorghum, and sugar beets. The community was originally called "Yurupa" but the name was changed to "Riverside" in December of 1870. The town grew quickly after 1870, reaching over 1,000 residents in its first decade. Between 1880 and 1890, the City's population grew from approximately 1,350 to 4,600 residents and grew from its original one-square-mile town center to nearly 56 square miles by 1883. In 1883, the City of Riverside was incorporated (Grimes and Chiang 2009; Howell-Ardila 2018; Stonehouse 1965; Patterson 1971).

The citrus industry increased dramatically during the 1880s, with the promotion of the area emphasizing the potential profitability of agriculture. Of particular note was the introduction of the navel orange to the budding California citrus industry. Two navel orange trees from Brazil's Bahia Province were gifted to Eliza Tibbets by William Saunders, horticulturist at the U.S. Department of Agriculture. Eliza and her husband, Luther, brought the trees to the Riverside colony and planted them in 1873. These parent trees produced sweet-tasting seedless fruits, sparking the interest of local farmers and becoming so popular that the fruits from these trees eventually became known as "Riverside Navel." The fruit's popularity helped establish Riverside as a national leader in cultivating oranges and within Riverside created a new economic class: the "orchard aristocrats" (Howell-Ardila 2018: 23) One of the two original parent navel orange trees is still extant, growing near the intersection of Arlington and Magnolia Avenue, and is "mother to millions of navel orange trees the world over"; the tree is designated as California Historical Landmark No. 20 (Caltrans 2007; Howell-Ardila 2018; Hurt 2014).

North originally intended that the colony would build, own, and operate its own irrigation system, but the desert mesa location made such a venture prohibitively expensive. Thus, the Southern California Company Association joined forces with the Silk Center Association to develop the irrigation project. After completing a canal survey, work began in October 1870 to construct the Upper Riverside Canal. This was in direct conflict with the water rights of farmers and ranchers in San Salvator, renamed by white Riverside settlers as "Spanishtown." Shortly after, by 1878, a second canal was constructed and the Riverside Canal Company was formed, only to be superseded by the Riverside Water Company in 1886. Further growth in the region led to the construction of a third major canal, called the "Gage Canal," built by 1888. The development of a stable water supply bolstered the booming citrus industry in Riverside. By 1895, around 20,000 acres of navel orange groves had been planted, and the citrus industry became the primary economic influence for the region well into the turn of the century. This rapid growth of such a vibrant citrus industry led to Riverside becoming the wealthiest city per capita in the United States by 1895. The growing citrus industry was in turn stimulated by another major factor that would strongly influence the cultural



development of Riverside: the advent of the railroad in Southern California (Bailey 1961; Howell-Ardila 2018; Stonehouse 1965).

The initial rail line developed in the region around 1882 was the California Southern Railroad, which then connected with the Atchison, Topeka and Santa Fe (ATSF) transcontinental line in 1885. In 1887, C.W. Smith and Fred Perris of the California Southern Railroad and J.A. Green incorporated the Valley Railway as a regional line for Riverside. The San Jacinto Valley Railroad was constructed the next year, in 1888; it traveled southeast from Perris, then east across the valley to San Jacinto. With the combination of rail transportation, the packing industry, and cold storage facilities, Riverside was able to yield over one-half million boxes of oranges by 1890 (George and Hamilton 2009; Patterson 1971).

At the end of the nineteenth century, counties were established, and the area today known as Riverside County was divided between Los Angeles County and San Diego County. In 1853, the eastern part of Los Angeles County was used to create San Bernardino County. Between 1891 and 1893, several proposals and legislative attempts were put forth to form new counties in Southern California. These proposals included one for a Pomona County and one for a San Jacinto County; however, no proposals were adopted to create Riverside County until the California Board of Commissioners filed the final canvas of the votes, and the measure was signed by Governor Henry H. Markham on March 11, 1893 (Brown and Boyd 1922).

In 1917, the U.S. War Department began building up its strength in anticipation of involvement in World War I and announced plans for several new military bases. A group of local Riverside business owners and investors received approval to construct the Alessandro Flying Training Field, which opened on March 1, 1918. March Field served as a base for primary flight training courses. While initial demobilization began after World War I, March Field remained an active Army Air Service station, and then as a U.S. Army Air Corps installation throughout the interwar period. However, with the United States' entrance into World War II, March Field quickly became a major training installation of the U.S. Army Air Forces for the Pacific Theater. Following the end of World War II in 1945 and the establishment of the U.S. Air Force in 1947, March Field was renamed March Air Force Base (Grimes and Chiang 2009; Patterson 1971).

After World War II, Riverside diversified its economy, developing a significant manufacturing sector. Largely light industry, the manufacturing sector generated a range of products, including aircraft components, automotive parts, gas cylinders, electronic equipment, food products, and medical devices. As the county seat and largest city in the region, Riverside also houses numerous legal, accounting, brokerage, architectural, engineering, and technology firms, as well as banking institutions. In 1953, the Press Enterprise reported that Riverside was 14th among the fastest-growing cities in the western United States. The City of Riverside, which had not expanded since its original limits were established in 1883, began annexing new areas to the city in 1954 (Grimes and Chiang 2009).

In 1947, a group of citrus growers and Riverside community organizers lobbied the University of California (UC) Regents to establish a liberal arts college at the UC Citrus Experimentation Station. As a result, the University of California Riverside campus opened in 1954 and was added to the UC system in 1959. The neighborhood surrounding UC Riverside was annexed just a few years later in 1961.

New highway development also marked the post-war years. Prior to World War II, U.S. Route 395 and State Routes (SR-) 60 and 18 were the only highways through Riverside. In 1957, U.S. 395 was part of an interstate improvement project and became Interstate 215, and the Riverside Freeway (CA Route 91) was added in 1961 connecting Riverside and Gardena. The Pomona Freeway (CA Route 60) was also improved into a four-to-six-lane highway, also opening in 1961. Riverside's interconnectivity of both rail and highway, coupled with inexpensive real estate, also



attracted more manufacturing industries to Riverside after World War II. Examples of such post-war industries were the Loma Linda Food Company, Food Machinery Corporation, Hunter-Douglas Corporation, Rohr Aircraft Company, Bourns Incorporated, and Lily-Tulip Cup Corporation. These included electronic and aerospace industries as well as industrial agribusiness and food shipping (Grimes and Chiang 2009).

During the post-World War II era, shifts in commercial development occurred due to automobile culture and sprawling residential development. Downtown centers became deserted as the focus moved to shopping centers to serve sprawl. Companies in Riverside that developed residential tracts also developed early shopping centers, in the 1950s. Large department stores were developed away from the downtown area to be closer to residential areas. Riverside had branches of national department store chains including J. C. Penny, Montgomery Ward, and Sears, Roebuck, and Company that accommodated shoppers in residential areas.

In recent years, Riverside has given much attention to diversifying its economy beyond the citrus industry, creating a sustainable community encompassing an area of nearly 7,200 square miles and boasting a population of 1.3 million people (2010 Census). Despite changes in the regional economic focus and the general shifts in social movements in California over the last decade, Riverside has consistently been one of the, if not the, fastest-growing areas in the country (Grimes and Chiang 2009).

History of the Subject Property

Historic aerial images show the subject property was primarily citrus orchards and farmland between 1931 and 1963, with small residences on site. The residences on site were demolished to make way for the construction of a Mid-Century Modern department store designed by architect Charles Luckman. The general contracting firm was Los Angeles based Lindgren & Swinerton. In 1963, groundbreaking ceremonies for the subject property, the Sears department store building, took place with special guests including building's architect, Charles Luckman, Riverside store manager T.C. Hujar, Sears California zone manager H.E. Rademacher, and Mayor Dales of Riverside in attendance. The project would include a 184,754 square-foot department store and 24,294-square-foot auto service station accommodating 24 cars for service and 1,722 parking spaces (Exhibit 5). On May 6, 1964, Sears opened its new department store at 5261 Arlington Avenue, moving its storefront from its former downtown Riverside location (Grimes and Chiang 2009; NETR 1931, 1963; Daily Record 1964; Colton Courier 1963a, Colton Courier 1963b).



Exhibit 7. 1963 architect's rendering of the subject property



Source: The Colton Courier 1963

The period after World War II until the 1970s was one of expansion for the Sears department store chain. The subject property is typical of post-World War II Sears stores and features a large, functional, windowless, free-standing building with twelve entrances, surrounded by a generous parking lot on all sides. All incoming and outgoing truck traffic was managed via a large ramp leading directly to the building's basement level, located at the north elevation of the department store. The Sears department store building in Riverside included an automobile service center. Building materials included concrete, brick, stone, stainless steel, aluminum, and glass. Sears stopped installing windows in their stores after the 1930s to control lighting of merchandise from the interior. The functional design of the building was replicated after World War II for department stores. By the mid-1950s, the number of Sears stores in the United States had passed 700. By 1968, there were two Sears stores in the general area of the subject property: 5261 Arlington Avenue in Riverside (subject property) and 100 Inland Center in San Bernardino.

Sears, Roebuck, and Company maintained ownership of the subject property until the mid-2010s. The department store building property has not undergone changes over time, with the exception of the replacement and removal of Sears signage. In the 1990s, the parking lot of the subject property functioned as a driving school. In 2019, Sears closed operations at the store, and the department store building remains vacant and unoccupied in 2022 (Katzanek 2019; San Bernardino County Sun 1990; San Bernardino County Sun 1968; Colton Courier 1963b; Grimes and Chiang 2009; Howard 2017).

7 Statement of Significance

7.1 Architectural Style: Mid-Century Modern (1940-1975)

Mid-Century Modern style is reflective of International and Bauhaus styles popular in Europe in the early twentieth century. Early Modernists, including Rudolph Schindler, Richard Neutra, and Frank Lloyd Wright brought many elements of these design aesthetics and material experimentation to Southern California in the 1920s. The development of the Mid-Century Modern style in the United States was largely fostered by World War II. Prominent European practitioners of the International and Bauhaus styles, namely architects Ludwig Mies Van der Rohe and Walter Gropius, fled to the United States during World War II. The United States became a manufacturing and industrial leader. Materials and aesthetics evolved to reflect modern innovations that dominated design and construction following the war.

Mid-Century Modern design was embraced intellectually as a departure from the past, but it was economically appealing for its ability to be mass-produced with standardized, affordable, and replicable designs that could accommodate many programmatic needs and site requirements. There was a need for a style that could meet the demand for mass construction of many property types – from residences to schools to offices – and convey the modern sensibility of an era that valued a departure from the past; middle-class growth; economic efficiency; and new material technology. Practitioners of the style were focused on the most innovative materials and techniques.

The Mid-Century Modern style was widely adopted in the building boom that followed World War II, particularly in the newly sprawling developments radiating from Southern California's major urban centers. The Case Study House program made Los Angeles a center of experimentation within the style, and the influence of new modern designs radiated outwards to communities outside of Los Angeles such as Riverside, where the characteristics of Mid-Century Modern design could be appropriated for massive scale production. Mass-produced Mid-Century Modern building materials like concrete, wood, steel, and glass made it the perfect style for growing cities.

In Riverside, the Mid-Century Modern style was applied to commercial, civic, educational, and residential buildings. Examples of the style in the city include many of the buildings in the Magnolia Center area, as well as Brockton Square (1960), a complex of professional offices. Post and beam construction was common for residential buildings in Riverside, an example of which is the 1960 Clinton Mar house located at 6816 Hawarden Drive, an area that also contains other custom designed Mid-Century Homes. Many Modernist architects worked in Riverside, including early modernist Irving Gill, William Pereira, Charles Luckman, Clinton Marr, Bob Brown, William Lee Gates, Jack Burg, and Herman Ruhnau, who had the largest architectural practice in Riverside.

Mid-Century Modern is characterized by more solid wall surfaces as opposed to large planes of glass and steel that characterize the International Style (and its successors, including Corporate Modern). Stacked bond brick walls are a common feature of commercial and institutional (primarily educational) buildings in the Mid-Century Modern style. While Mid-Century Modern architecture uses industrial materials and geometric forms, the style often references local vernacular traditions, particularly in the use of wood and the relationship between indoor and outdoor spaces. In residential buildings, post-and-beam construction with exposed wood structural systems is a common design



element. Residential and low-scale commercial buildings exhibit flat roofs, deep overhangs, open floor plans, extensive use of glass, indoor/outdoor flow, and concrete slab foundations. The designs rarely incorporate applied ornamentation or references to historical styles. As a result, many industrial buildings in the style are often "decorated boxes," plain buildings with applied ornament to suit the era and appear more modern without reflecting the activity inside the building. Commercial buildings of this style incorporated new elements such as sleek Modern signage, aluminum awnings, and canopies, deeply recessed and or angled vestibules, floor-to-ceiling window walls, integrated planters, and projecting vertical elements. Many property types exhibit the characteristics of the Mid-Century Modern style; however, not all Mid-Century Modern designs rise to the level of significant examples of the architectural style (Grimes and Chiang 2009; ARG 2016; Gebhard and Winter 2003; McAlester 2015; Morgan 2004; Moruzzi 2013).

Characteristics of the Mid-Century Modern style for commercial properties in Riverside as defined by the Modernism HCS:

- Simple geometric forms
- Post-and-beam construction
- Flat or low-pitched gabled roofs
- Flush mounted steel framed windows or large single-paned wood-framed windows
- Exterior staircases, decks, patios, and balconies
- Brick or stone often used as primary or accent material

7.2 Postwar Department Store Typology

After World War II, Americans, and particularly Southern Californians, became heavily reliant on automobile travel and were no longer restricted to shopping in downtown urban centers. New settlement patterns away from urban centers introduced new building types around residential tracts, including the department store. Stores located outside downtowns had lower overhead, rent, and taxes, making these locations attractive options for developers to build larger buildings than those in downtown areas. Additionally, developers were able to dedicate more land for parking, which had become a major complaint of shoppers in urban areas. To attract motorists, developers began to construct large stand-alone stores and offered a generous amount of off-street parking (Longstreth 1998: 222, 2010: 171; HRG 2007: 36).

Large major free-standing department store chains included the May Company, Sears, Macy's, JC Penney, and Bullock's. In the 1930s, Sears transitioned from a storefront with windows to a windowless design, which became a prominent feature of the chain. Due to the automobile-focused culture of Southern California, major chains constructed large stand-alone buildings away from the original, historic downtown business blocks with storefronts (Prosser 2017).

Characteristics of the department store typology:

- Large surface parking lots surrounding the building
- Disconnection from the street
- Windowless design
- Free-standing building



- One to two stories in height
- Boxlike massing
- Located outside urban centers
- Architectural styles including Mid-Century Modern, Vernacular Modern, and New Formalist

7.3 Sears Building Architect: Charles Luckman

Charles Luckman trained as an architect at the University of Illinois. After graduating in 1931, he became the President of the Pepsodent toothpaste company in 1939. He then became president of Lever Brothers and had a hand in planning the Lever House building in New York City, one of the first commercial towers with a glass curtain wall. In 1950, Luckman moved to Los Angeles and started an architecture practice with William Pereira, creating the Los Angeles-based architecture firm, Pereira & Luckman, which was prolific. Together they designed primarily commercial and civic properties between 1950 and 1958, including Los Angeles' CBS Television City in 1952. In 1958, the firm became Charles Luckman Associates when Pereira left to open his own practice. Charles Luckman Associates expanded to Chicago, Phoenix, and Boston, where the firm proceeded to design the Prudential Center in Boston, the new Madison Square Garden in New York City, and the NASA Manned Spacecraft Center in Houston. Luckman is recognized as a master architect of post-World War II Modernism. His firm was one of the largest firms in the country by the 1960s. In 1968, Charles Luckman's son, James, became president of Charles Luckman Associates. Luckman retired in 1977 though he stayed active in the firm until his death in 1999. (Grimes and Chiang 2009).

In Riverside, Luckman designed two post-war department store buildings in the area including the Sears department store and Auto Center subject property at 5261 Arlington Avenue, and the Broadway at the Tyler Mall. The Sears building is a standard design for post-war department stores, which includes a one-story building with large surface parking lots surrounding the building. The design of the Broadway is three stories, and its massing includes interwoven boxes. (Grimes and Chiang 2009; Arizona Republic 1972).

Select list of prominent works by Charles Luckman:

- Robinson's department store, Beverly Hills (1951)
- CBS Television Center, Los Angeles (1952)
- The Forum, Los Angeles (1967)
- Aon Center, Los Angeles (1973)
- The Los Angeles Convention Center, Los Angeles (1971)
- Prudential Center, Boston (1964)
- Madison Square Garden, New York (1968)
- NASA Manned Spacecraft Center, Houston (1962)
- Kennedy Space Center, Florida (1964)
- Broadway at Tyler Mall, Riverside (1970)



INTENTIONALLY LEFT BLANK



8 Evaluation of Significance

To determine if the proposed Project would impact historical resources under CEQA, the Sears department store and auto center building at 5261 Arlington Avenue was evaluated for historical significance and integrity in consideration of NRHP and CRHR designation criteria and integrity requirements and City of Riverside requirements. A State of California Department of Parks and Recreation Series 523 (DPR) form for the subject property is provided in Appendix D.

8.1 NRHP/CRHR Statement of Significance

The subject property at 5261 Arlington Avenue (APN: 226-180-015) appears to meet the criteria for listing in the NRHP or CRHR under Criteria C/3, as demonstrated below.

Criterion A/1: That are associated with events that have made a significant contribution to the broad patterns of our history.

Archival research indicated that the construction of the subject property began in 1964 with the completion of a 184,754-square-foot Sears, Roebuck & Co. building and 24,294-square-foot Sears auto center. The property followed a continuous trend of department stores constructed outside downtown centers throughout the 1950s and 1960s and was part of Riverside's increasing commercial growth in the post-World War II years. By 1953, Riverside was the 14th fastest-growing city in the western United States to the Press Enterprise (Press Enterprise 1953). Notably, the 1950s saw the opening of several highways serving the city, which prompted a rise in automobile culture, suburban residential growth away from city centers, and corresponding shifts in commercial consumption and development. Commercial businesses moved outside of Riverside's downtown core, as shopping centers and standalone department stores like the subject property opened to be closer to residential subdivisions. While the subject property was part of this broader development trend that moved commercial businesses away from downtowns and toward residential sprawl, there is no indication that the subject property itself was an important driver of the community's development and identity or that its contribution to this pattern was particularly significant. The Sears building on the subject property does not appear to be a unique or important example of the company's mid-twentieth century expansion or shopping trends of this time. The Sears building on the subject property was a typical example of the Sears department stores constructed in suburban areas during this period. This trend began post-World War II and continued through the 1970s. Over 700 new Sears stores were constructed nationwide by the mid-1950s. The Sears building on the subject property was neither the first nor the last of this development pattern, rather it followed the continuous trend of Sears stores constructed outside of downtown areas.

Archival research did not indicate that the Sears building on the subject property made contributions to the broad patterns of history, rather it followed the typical history of a mid-century department store. Based on the results of archival research and for the reasons outline above, the subject property does not appear to maintain connections with events that have made a significant contribution to the broad pattern of national, state, or local history. For these reasons, the property does not appear eligible under NRHP/CRHR Criterion A/1.

Criterion B/2: That are associated with the lives of persons significant in our past.

To be found eligible under NRHP Criterion B/2, a property must retain sufficient integrity and be directly tied to the important person and the place where the individual conducted or produced the work for which he or she is known. Archival research did not indicate any such direct association with individuals that are known to be historic figures at the national, state, or local levels and the subject property. As such, the subject property is not known to have any historical associations with people important to the nation's or state's past. Due to a lack of identified significant associations with important persons in history, the subject property does not appear eligible under NRHP/CRHR Criterion B/2.

Criterion C/3: That embody the distinctive characteristics of a type, period, or method of construction, or that represent the work of a master, or that possess high artistic values, or that represent a significant and distinguishable entity whose components may lack individual distinction.

The Sears building on the subject property at 5261 Arlington Avenue embodies distinctive characteristics of a type, period, or method of construction. The department store and auto center was originally constructed in the midtwentieth century as a Mid-Century Modern department store. To be eligible, a property must clearly contain enough characteristics of an architectural style to be a true representation of that style. Although there have been minor alterations to the exterior of the subject property, it has not undergone major exterior alterations and the building displays all its character-defining features of its Mid-Century Modern style and exhibits quality of design. The street-facing elevations retain the original design features. The Sears building on the subject property features asymmetrical massing, contrasting stone and tile materials, and landscaping incorporated into the design.

The Sears building on the subject property was designed by Charles Luckman Associates, with Charles Luckman serving as project architect. Charles Luckman was a master mid-century architect who produced a prolific number of building designs in California. The subject property, however, is not a significant representation of his work and does not embody a particular phase in his professional trajectory. Luckman approached architecture as a business more than an art form. He designed many department stores in Southern California throughout his career, including several Robinson's department stores in the Los Angeles-area at the beginning of his architecture career in the 1950s (with then-partner William Pereira), and buildings such as the former Broadway Plaza Galleria Shopping Mall (1974) in downtown Los Angles in his later career. He would develop a style distinguished by monumental scales and forms that extended beyond the typical plan and prescribed envelope for their function. There are better and more notable examples of Luckman's work exemplifying this in the region, including the Forum in Inglewood (1967) and the Los Angeles Convention Center (1971).

The subject property is one of only two remaining Mid-Century Modern department stores in Riverside, the other being the Broadway at Tyler Mall (1969), also designed by Charles Luckman Associates, which has been modernized (Grimes and Chiang 2009: 71).

While The Sears building on the subject property embodies the distinctive characteristics of the Mid-Century Modern department store, it does not appear to possess high artistic values by articulating a particular concept of design to the extent that it expresses an aesthetic ideal. The last component of Criteria C/3, representing a significant and distinguishable entity whose components may lack individual distinction, is the most applicable to districts. The subject property does not appear likely to contribute to a potential historic district, due to the lack of a cohesive grouping of intact properties in the area.



While there are better examples of the Mid-Century Modern department store typology in the United States, the subject property is an excellent and rare example of its type for the City of Riverside and as a result, could rise to the eligibility thresholds for both state and national listing. For these reasons, 5261 Arlington Avenue appears eligible for listing in both the NRHP/CRHR under Criterion C/3 as it embodies distinctive characteristics of a type, period, or method of construction as an excellent and rare example of a Mid-Century Modern department store in Riverside.

Criterion D/4: That have yielded, or may be likely to yield, information important in prehistory or history.

The subject property is not significant under Criterion D of the NRHP or Criterion 4 of the CRHR as a source, or likely source, of important historical information nor does it appear likely to yield important information about historic construction methods, materials, or technologies.

City of Riverside Statement of Significance

For the reasons discussed in the NRHP and CRHR evaluation above, Dudek recommends the subject property eligible as a City of Riverside landmark under Criteria 1, 3, 5, and 7, as it is an excellent example of a Mid-Century Modern department store and appears to be one of only two extant Mid-Century Modern department stores in Riverside.

Landmark Criteria

1. Exemplifies or reflects special elements of the City's cultural, social, economic, political, aesthetic, engineering, architectural, or natural history;

As discussed above in Criteria C/3, the subject property exemplifies or reflects special elements of the City's architectural merit as an excellent example of the Mid-Century Modern style and the history of Modernism in Riverside.

2. Is identified with persons or events significant in local, state or national history;

As discussed above in Criteria A/1 and B/2, the subject property is not identified with a particular person or historical event significant to local Riverside or state and national history.

3. Embodies distinctive characteristics of a style, type, period or method of construction, or is a valuable example of the use of indigenous materials or craftsmanship;

As discussed above in Criteria C/3, the subject property embodies the characteristics of a distinctive architectural style, period, or method of construction. It is an intact example of a Mid-Century Modern department store and was designed by a master architect, Charles Luckman. It rises to the level of significance necessary to be considered under this criterion.

4. Represents the work of a notable builder, designer, or architect, or important creative individual;

As discussed above in Criteria C/3, the architecture firm Charles Luckman Associates and project architect Charles Luckman rise to the level of notable designers and architects, however the subject property is not representative



of their work and better examples exemplifying the phases of their career and key design styles exist elsewhere through Southern California and cannot be considered under this criterion.

5. Embodies elements that possess high artistic values or represents a significant structural or architectural achievement or innovation;

As discussed above in Criteria C/3, the subject property possesses high artistic value and represents an architectural achievement.

 Reflects significant geographical patterns, including those associated with different eras of settlement and growth, particular transportation modes, or distinctive examples of park or community planning, or cultural landscape;

As discussed above in Criteria A/1 the subject property is not part of a development pattern. It is one of many department stores in California that and in this way, is related to a state-wide pattern of department store planning. However, compared to other examples, it is not a particularly reflective example and did not influence the growth of Sears buildings. It did not provide timely innovations that could not be found elsewhere in California. Therefore, it should not be considered particularly reflective of the post-war department store planning pattern.

7. Is one of the last remaining examples in the City, region, State, or nation possessing distinguishing characteristics of an architectural or historical type or specimen; or

The subject property is one of many examples of a Mid-Century Modern department store and is common throughout the state. However, it is the only two Mid-Century Modern department stores in the City of Riverside. In 2009, the City of Riverside's Modernism context noted that the only other example of a 1960s Mid-Century Modern department store building was Broadway at Tyler Mall (1969), also designed by Charles Luckman Associates (Grimes and Chiang 2009: 71). While this building is still extant and its original design is recognizable, it has undergone more readily apparent modernization over the years than the subject property. The subject property thus appears to be a rare intact example of its architectural type in the city.

8. Has yielded or may be likely to yield, information important in history or prehistory.

As discussed above in Criteria D/4 there is nothing to indicate that the subject property is likely to yield information important to Riverside's history or prehistory.

Integrity Discussion

In addition to meeting one or more of the above criteria, an eligible resource must retain integrity, which is expressed in seven aspects: location, design, setting, workmanship, materials, feeling, and association. All properties change over time. Consequently, it is not necessary for a property to retain all its historic physical features or characteristics. The property must retain, however, the essential physical features that enable it to convey its historic identity. The essential physical features are those features that define both why a property is significant and when it was significant.

The subject property is sited in its original location located at the intersection of Arlington Avenue and Streeter Avenue and therefore maintains integrity of location. The setting surrounding the subject property has changed little over time. Therefore, the subject property retains its integrity of setting and feeling. The building has undergone no exterior alterations. Therefore, the subject property retains its integrity in the areas of design, materials, and



workmanship. The subject property conveys its historic character as a Mid-Century Modern department store and therefore maintains integrity of association. In conclusion, the subject property retains integrity of location, setting, feeling, design, workmanship, materials, and association.

Summary of Evaluation Findings

In conclusion, the subject property appears eligible for listing in the NRHP and CRHR under Criteria C/3 and under local designation as a City of Riverside Cultural Heritage Landmark under Criteria 1, 3, 5, and 7 due to architectural merit and integrity. As such, the Sears department store and auto center building at 5261 Arlington Avenue appear to be a historical resource for the purposes of CEQA.



INTENTIONALLY LEFT BLANK



9 Discussion of Potential Impacts

9.1 Archaeological Impacts Assessment

A CHRIS database records search, Native American Heritage Commission (NAHC) Sacred Lands File (SLF) search, background research, including a review of a geotechnical report, and an archaeological pedestrian survey were conducted as part of an archaeological resources assessment for this Project. No archaeological or tribal cultural resources were identified within the Project site a result of these efforts. However, at the time the CHRIS records search was requested, the 1.5 miles utility line had not been added to the study area and only a portion of the utility line was captured within the record search results. A supplemental records search request was submitted to capture the project area west of Phoenix Avenue. To date, Dudek has not received the supplemental records search results.

However, the potential for intact cultural deposits to exist within native soils (encountered from 2 feet below ground surface in some areas) to the depths of proposed ground disturbance (approximately 8 feet below ground surface) is considered moderate. The Project site is within a geographical region known for supporting Native American occupation. The Project site is within the vicinity of two unnamed Native American villages and transportation routes as mapped on the 1938 Kirkman Harriman map. Additionally, the Project site is within the Santa Ana River watershed, an area that would provide sustainable resources for habitation. Archival research indicates that the Project site has been occupied since at least the early twentieth century. Initially used as agricultural land, the Project site transitioned to rural residential properties in the early to mid-twentieth century and again to a fully developed commercial property in the 1960s. Development of the Project site may have buried unknown cultural resources associated with Native American use and/or historic-period agricultural or residential properties. Native soils underlying the artificial fill consist of alluvial deposits from the terminal Pleistocene. These soils are considered contemporaneous with human use, and therefore retain the potential to preserve cultural material in context. Though the archaeological survey was negative for cultural resources, the existing development within the Project site provided little to no observable ground surface for inspection; thus, the negative findings of the archaeological survey are an unreliable indicator of the archaeological sensitivity of the Project site.

Previous and proposed ground disturbances were considered in light of the potential for yet unknown archaeological resources and human remains to be encountered leading to a determination that there is a potential for an inadvertent discovery of unknown archaeological resources and human remains to occur during Project implementation. The archaeological mitigation measures recommended in this report would ensure the proper treatment of any archaeological resources and human remains encountered during ground disturbing activities. With the proper implementation of the prescribed measures, the potential impact to archaeological resources is considered to be less then significant. Therefore, impacts to archaeological resources would be less than significant with mitigation. NOTE: since the portion of the utility line not yet addressed by the records search is proposed to be installed primarily within previously disturbed soils, results for this section of the proposed Project are assumed negative and subject to the same findings as those areas addressed by the records search. All other background and archival research were conducted for the utility line footprint with negative results. This report will be updated once the results of the supplemental records search are received.

9.2 Built Environment Impacts Assessment

5261 Arlington Avenue was previously determined eligible for listing in the California Register under Criterion 3 as part of the Riverside Modernism historical resources survey completed in 2009 and was assigned status codes 3CS and 5S3 as part of the evaluation completed for the survey. Dudek re-evaluated the subject property and determined that the property retains sufficient integrity to be eligible under CRHR and NRHP Criterion C/3 and City of Riverside Landmark Criteria 1, 3, 5, and 7. Therefore, 5261 Arlington is considered a historical resource under CEOA.

Demolition of Existing Structure

Under CEQA, a significant impact occurs when there is a "substantial adverse change" to the significance of a historical resource. This includes the physical demolition, destruction, relocation, or alteration of the historical resource or its immediate surroundings such that the significance of the historical resource would be materially impaired. CEQA defines "materially impaired" as work that alters, in an adverse manner, those physical characteristics that convey the resource's historical significance and justify its inclusion in the CRHR, a local register of historical resources, or an historical resource survey.

5261 Arlington is recommended eligible for the CRHR, NRHP, and as a City of Riverside landmark and is a historical resource under CEQA. Therefore, its demolition would result in a significant unavoidable direct impact to a historical resource and would be considered a substantial adverse change under CEQA. For the demolition of a historical resource, CEQA requires that all feasible mitigation be undertaken even if a project cannot reduce impacts below a level of significance.

9.3 Management Recommendations

Archaeological Resources Mitigation

Prior to commencement of construction activities for all phases of project implementation, the project applicant/owner/developer shall retain a qualified archaeological principal investigator, meeting the Secretary of the Interior's Professional Qualification Standards for Archaeology and who has experience and is knowledgeable in the prehistoric and historic nature of the City of Riverside as well as the history of the ancestral tribes geographically connected to the Project site. Additionally, the term "Consulting Tribe/s" used throughout the following mitigation language is defined pursuant to PRC 21080.3.1 as California Native American tribes that are traditionally and culturally affiliated with the geographic area of the project site that may have expertise concerning their tribal cultural resources AND have requested and participated in formal AB 52 consultation for the project.

The selected qualified archaeological principal investigator will be retained to implement the following mitigation measures:

MM CUL-1

The applicant/owner/developer will retain a qualified archaeological principal investigator, as defined above, to assess information available (final grading and construction plans, geotechnical testing results, as-built plans, etc.) and determine the depth at which native soils exist and would be impacted by project implementation. The depth of native soils shall be included in the Plan so as to guide when cultural (archaeological and Native American) monitoring is appropriate. Impacts

to cultural resources shall be minimized through implementation of pre- and post- construction tasks. Tasks pertaining to cultural resources include the development of a Cultural Resource Monitoring and Inadvertent Discovery Plan (Plan). The purpose of the Plan is to outline a program of monitoring occurrence as well as treatment and mitigation in the case of an inadvertent discovery of cultural resources during ground-disturbing phases (including but not limited to preconstruction site mobilization and testing, grubbing, removal of soils for remediation, construction ground disturbance, construction grading, trenching, and landscaping) and to provide for the proper identification, evaluation, treatment, and protection of any cultural resources throughout the duration of the Project. This Plan should define the process to be followed for the identification and management of cultural resources in the Project site during construction. Existence of and importance of adherence to this Plan should be stated on all Project site plans intended for use by those conducting the ground disturbing activities. The Plan will also include the conditions under which Native American and archaeological monitoring is required pursuant to MM-CUL-3 and the manner of facilitation.

MM CUL-2

Prior to commencement of construction activities for all phases of Project implementation, the project applicant/owner/developer shall retain a qualified archaeologist, meeting the Secretary of the Interior's Professional Qualification Standards for Archaeology, to prepare a Worker Environmental Awareness Program (WEAP). The WEAP shall be submitted to the City for review and approval. All construction personnel and monitors who are not trained archaeologists shall be briefed regarding inadvertent discoveries prior to the start of construction activities. A basic presentation and handout or pamphlet shall be prepared in order to ensure proper identification and treatment of inadvertent discoveries. The purpose of the WEAP training is to provide specific details on the kinds of cultural materials that may be identified during construction of the Project and explain the importance of and legal basis for the protection of significant archaeological resources. Each worker shall also learn the proper procedures to follow in the event that cultural resources, tribal cultural resources or human remains are uncovered during ground-disturbing activities. These procedures include work curtailment or redirection, and the immediate contact of the site supervisor, tribal monitor and archaeologist retained for the Project.

MM CUL-3

A qualified archaeologist shall be retained to be present during initial ground disturbance. Initial ground disturbance is defined as initial construction-related earthmoving of sediments from their place of deposition. As it pertains to cultural resource (archaeological or Native American) monitoring, this definition excludes movement of sediments after they have been initially disturbed or displaced by current project-related construction. The timing of when cultural resource monitoring (archaeological and Native American) shall be required shall be outlined in the Cultural Resource Monitoring and Inadvertent Discovery Plan pursuant to MM-CUL-1. More than one monitor may be required if multiple areas within the Project site are simultaneously exposed to initial ground disturbance causing monitoring to be hindered by the distance (more than 200 feet apart) of the simultaneous activities. A qualified archaeological principal investigator, meeting the Secretary of the Interior's Professional Qualification Standards, shall oversee and establish monitoring efforts as needed (increase, decrease, or discontinue monitoring frequency) based on the observed potential for construction activities to encounter cultural deposits or material. The archaeological monitor will be responsible for maintaining daily monitoring logs.

In the event that potential prehistoric or historical archaeological resources (sites, features, or artifacts) are exposed during construction activities for the project, all construction work occurring within 100 feet of the find shall immediately stop and a qualified archaeologist must be notified immediately to assess the significance of the find and determine whether or not additional study is warranted. Depending upon the significance of the find, the archaeologist may simply record the find and allow work to continue. If the discovery proves significant under CEQA, additional work such as preparation of an archaeological treatment plan, testing, data recovery, or monitoring may be warranted. If Native American resources are discovered or are suspected, each of the consulting tribes for the Project will also be notified.

An archaeological monitoring report shall be prepared within 60 days following completion of ground disturbance and submitted to the City for review. This report shall document compliance with approved mitigation, all implemented monitoring efforts, and include an appendix with daily monitoring logs. The final report shall be submitted to the City and the EIC.

MM CUL-4

In the event that human remains and associated funerary objects are inadvertently encountered during construction activities, the remains and funerary objects shall be treated in accordance with state and local regulations that provide requirements with regard to the accidental discovery of human remains, including California Health and Safety Code Section 7050.5, California Public Resources Code Section 5097.98, and CEQA Guidelines Section 15064.5(e). In accordance with these regulations, if human remains are found, the County Coroner must be immediately notified of the discovery. No further excavation or disturbance of the Project site or any nearby (no less than 100 feet) area reasonably suspected to overlie adjacent remains can occur until the County Coroner has determined if the remains are potentially human in origin. If the County Coroner determines that the remains are, or are believed to be, Native American, he or she is required to notify the NAHC. The NAHC must immediately notify those persons it believes to be the most likely descendant from the deceased Native American. The most likely descendant must then complete their inspection and determine, in consultation with the property owner, the disposition and treatment of the human remains.

Consideration of Preservation Alternatives

CEQA requires consideration of feasible alternatives to project-related activities that will result in significant impacts to historical resources. This is typically done as part of the Alternatives Analysis section of an Environmental Impact Report (EIR). Preservation alternatives to consider include the rehabilitation and adaptive reuse of the Sears department store and auto center building as part of a future Project site development.

The Sears department store and auto center building sits in the middle of a large parking lot with no other currently extant built environment resources on the site. The building could be incorporated into a new site redevelopment plan to provide additional space or facilities for a future redevelopment without requiring the demolition of the historical resource. Due to the large nature of the subject property, there is room to construct new development while retaining the existing historical resource in its present location and integrating the extant building into a new project's overall design. Rehabilitation and adaptive reuse of the building should follow the Secretary of the Interior's Standards for Rehabilitation.



If properly executed in conformance with the Secretary of the Interior's Standards for Rehabilitation, rehabilitation and adaptive reuse of Sears department store and auto center building as part of a new development plan for the lot would reduce project-related impacts to historical resources to a less-than-significant level and meet the preservation objectives of the City of Riverside to protect its important historic resources and encourage public accessibility of resources.

Archival Documentation

Demolition of the Sears department store and auto center building would result in significant unavoidable impacts to a historical resource. The demolition would unavoidably impact its ability to convey significance under CRHR and NRHP Criterion C/3 and City of Riverside Landmark Criteria 1, 3, 5, and 7. Impacts caused by demolition cannot be reduced to a less than significant level.

The following mitigation is recommended only after a thorough consideration and rejection of alternatives to activities that will result in a significant unavoidable change to historical resources. While the following mitigation will not reduce impacts below a level of significance, CEQA requires that all feasible mitigation be undertaken.

MM CUL-5

Prior to the demolition or rehabilitation of the Sears department store and auto center building at 5261 Arlington Avenue, the City must ensure preparation of Historic American Building Survey (HABS) Level I or Short Format-like documentation in accordance with the Secretary of the Interior's Standards for Architectural and Engineering Documentation. All work shall be conducted by an architectural historian who meets the Secretary of the Interior's Professional Qualifications Standards for architectural history and/or history (U.S. Department of the Interior, 2008) (Qualified Architectural Historian).

The HABS-like documentation shall follow the guidelines set forth by the National Park Service (NPS) for HABS I or Short Format documentation. This mitigation measure is being proposed in compliance with CEQA and does not necessitate approval of this documentation through NPS or the State Office of Historic Preservation (OHP); therefore, it is considered "HABS-like," and will not require approval of the documentation by NPS or OHP. The HABS-like document should include:

- Black and white photographs with large-format negatives of exterior and interior views (10 views minimum)
- Photograph Index
- Photocopies with large-format negatives of select, existing drawings or historic views that are produced in accordance with the U.S. Copyright Act (as amended)
- Full-length historical report, as outlined in the Guidelines for Architectural and Engineering Documentation in the Federal Register (68 FR 43159).

Large format photography must be completed prior to issuance of any project related permitting or construction. Photographic documentation of the Sears department store and auto center building at 5261 Arlington Avenue shall be prepared to the National Park Service's HABS standards. A minimum of ten (10) views should be recorded, including views of the overall site and landscaping context as well as detailed views of each elevation of Sears department store



and auto center building. HABS standards require large-format black-and-white photography, with the original negatives having a minimum size of 4 inches by 5 inches. The photographer must be familiar with the recordation of historical resources in accordance with HABS guidelines, and digital photography, roll film, and manipulation of images are not acceptable. Photographs must include a photo index, and field notes, and be identified and labeled using HABS standards outlined in National Park Service's guidelines *Preparing HABS/HAER/HALS Documentation - Transmittal Guidelines*.

A draft laser copy (or digital PDF) of the finished photographs formatted to the photo index will be reviewed and approved by a historic preservation program staff member with City of Riverside prior to final archival prints being made. A copyright release form signed by the photographer releasing copyright of the large format photographs into the public domain for public benefit is required with the deliverables.

One original copy of the final HABS-like documentation packet shall be offered to the following entities:

- City of Riverside Historic Preservation Program (administered through the Historic Preservation, Neighborhoods and Urban Design Division of the Community Development Department)
- Riverside Public Library
- Riverside Historical Society
- Riverside Metropolitan Museum



10 Summary of Findings

As a result of Dudek's extensive archival research, field survey, and property significance evaluation, Sears department store and auto center building at 5261 Arlington Avenue appears eligible for listing in the NRHP, CRHR, under Criteria C/3 and as City of Riverside Cultural Heritage Landmark under Criteria 1, 3, 5, and 7.. As such, Sears department store and auto center building at 5261 Arlington Avenue appears to be a historical resource for the purposes of CEQA.

The archaeological measures would ensure the proper treatment of any cultural resources and human remains encountered during ground disturbing activities. With the proper implementation of the prescribed measures, the potential impact to cultural resources is considered to be less then significant. Therefore, impacts to archaeological resources would be **less than significant with mitigation**.





11 Sources

- Alta California Geotechnical, Inc. (2020). Geotechnical Investigation, 5261 Arlington Avenue, City of Riverside, California (2020). Prepared for Foulger-Pratt.
- Arizona Republic. 1972. "His Third Pinnacle." Newspapers.com: *Arizona Republic* (Phoenix, Arizona). September 24, 1972. Pg. 42.
- Ashby, G. E., and J. W. Winterbourne. 1966. A Study of Primitive Man in Orange County and Some of its Coastal Areas. *Pacific Coast Archaeological Society Quarterly* 2(1):3-52.
- Bailey, J.F. 1961. "The Growth of Riverside." Unpublished thesis; University of California, Riverside. Riverside Special Collections Department.
- Baker, Charles C. 1914. *Annual Publication of the Historical Society of Southern California*, 1914, Vol. 9, No. 3 (1914), pp. 236-243. Published by: University of California Press on behalf of the Historical Society of Southern California.
- Bancroft, Hubert Howe. 1885. History of California, Volume III: 1825-1840. A.L. Bancroft & Co., San Francisco.
- Basgall, M. E., L. Johnson, and M. Hale. 2002. "An Evaluation of Four Archaeological Sites in the Lead Mountain Training Area, Marine Corps Air Ground Combat Center, Twentynine Palms, California." Submitted to U.S. Army Corps of Engineers, Fort Worth, Texas.
- Basgall, M. E., and M. Hall. 1990. Adaptive Variation in the North-Central Mojave Desert. Paper Presented at the 55th Annual Meeting of the Society for American Archaeology, Las Vegas.
- Bean, Lowell J. 1972. Mukat's People. University of California Press, Berkeley.
- Bean, Lowell J 1978. Cahuilla. In Handbook of North American Indians: Volume 8, California, edited by Robert F. Hiezer, pp. 575-587. Smithsonian Institution Press, Washington DC.
- Bean, Lowell, J., and Florence C. Shipek, 1978. "Luiseño," in California, Robert F. Hazier (ed.), pp. 550-563, Handbook of North American Indians, Vol. 8, W.C. Sturtevant (general editor), Smithsonian Institution, Washington, D.C.
- Bean, Lowell J., and Charles R. Smith. 1978. Gabrielino. In *California*, edited by Robert F. Heizer, pp. 538–549. Handbook of North American Indians, Vol. 8, William G. Sturtevant, general editor, Smithsonian Institution, Washington, D.C.
- Blackburn, Thomas. 1963. *Ethnohistoric Descriptions of Gabrielino Material Culture*. Annual Report, Archaeological Survey. University of California, Los Angeles.



- Boscana, G. 1846. "Chinigchinich; A Historical Account of the Origin, Customs, and Traditions of the Indians at the Missionary Establishment of St. Juan Capistrano, Alta California." In Life in California, by Alfred Robinson, 227–341. New York, New York: Wiley & Putnam.
- Brown, J., and J. Boyd. 1922. History of San Bernardino and Riverside Counties: With Selected Biography of Actors and Witnesses of the Period of Growth and Achievement. The Western Historical Association.
- Byrd, Brian F., and Seetha N. Reddy, 2002. Late Holocene Adaptations along the Northern San Diego Coastline: New Perspectives on Old Paradigms. In Catalysts to Complexity: Late Holocene Societies of the California Coast, edited by Jon M. Erlandson and Terry L. Jones, pp. 41-62. Cotsen Institute of Archaeology, University of California, Los Angeles.
- Calflora. 2022. What Grows Here. Accessed February 2023. https://www.calflora.org/entry/wgh.html
- California Geological Survey. 2002. California Geomorphic Provinces: Note 36. 4 pp.
- Caltrans (California Department of Transportation). 2007. A Historical Context and Archaeological Research
 Design for Agricultural Properties in California. Sacramento, California: Division of Environmental
 Analysis, California Department of Transportation.
- "Charles Luckman." 2020. Los Angeles Conservancy. Copyright 2020. Accessed June 8, 2022. https://www.laconservancy.org/architects/charles-luckman.
- City of Riverside. 2022. Permit Records Search. Accessed May 9, 2022. https://aquarius.riversideca.gov/permits/Browse.aspx?dbid=1&cr=1.
- City of Riverside. 2007. *City of Riverside General Plan 2025*. Accessed February 2023. https://www.riversideca.gov/planning/gp2025program/GP/03_Introduction.pdf.
- Cleland, James H., Andrew L. York, and Lorraine M. Willey. 2007. *Piecing Together the Prehistory of Landing Hill: A Place Remembered*. EDAW Cultural Publications No. 3. EDAW, Inc., San Diego.
- Cleland, Robert Glass. 2005. *The Cattle on a Thousand Hills: Southern California, 1850-80*, second ed., sixth printing. The Huntington Library, San Marino, California.
- Colton Courier. 1963a. "Proposed Sears Store." Newspapers.com: *The Colton Courier* (Colton, California). April 9, 1963, Pg. 2.
- Colton Courier. 1963b. "New Multimillion Sears Store Planned in Riverside." Newspapers.com: *The Colton Courier* (Colton, California). April 4, 1963, P.1, 2.
- Daily Record. 1964. "New Sears Store." Newspapers.com: Daily Record (Banning, California). May 5, 1964. Pg. 11.
- Dallas, S. F. 1955. The Hide and Tallow Trade in Alta California 1822–1848. Ph.D. dissertation, Indiana University, Bloomington Davis, E.L. (editor). 1978. The Ancient Californians: Rancholabrean Hunters of the Mohave



- Lakes Country. Natural History Museum of Los Angeles County, Science Series No. 29King, Chester D. 1994. Native American Placenames in the Santa Monica Mountains National Recreation Area, Agoura Hills. Topanga Anthropological Consultants, California.
- Davis, E.L. 1978. The Ancient Californians: Rancholabrean Hunters of the Mojave Lakes Country. Los Angeles, California: Natural History Museum of Los Angeles County.
- Dumke, Glenn. 1944. *The Boom of the Eighties in Southern California*. Huntington Library Publications, San Marino, California.
- Gallegos, D.R. 1987. "San Dieguito-La Jolla: Chronology and Controversy." San Diego County Archaeological Society, Research Paper No. 1.
- Geiger, M., and C. W. Meighan. 1976. As the Padres Saw Them: California Indian Life and Customs as Reported by the Franciscan Missionaries, 1813-1815. Santa Barbara, California: Santa Barbara Mission Archive Library.
- George, J., and M.C. Hamilton. 2009. Significance Assessment and Determination of Effects to Historical Resources along the Perris Valley Commuter Rail Line. Prepared for Dr. R. Motschall, Kleinfelder. Hemet, California: Applied Earthworks Inc.
- Giacinto, Adam 2012. Emergent Trends of Cultural Resource Management: Alternative Conceptions of Past,
 Present and Place. M.A. Thesis in Anthropology, San Diego State University.
- Golla, V. 2007. "Linguistic Prehistory." In California Prehistory: Colonization, Culture, and Complexity, edited by T.L. Jones and K.A. Klar, 71–82. New York, New York: Altamira Press.
- Google. 2023. Google Earth; desktop application; centered on the Project site. Accessed February 2023. https://www.google.com/earth/.
- Grenda, D. R. 1997. Continuity and Change: 8,500 Years of Lacustrine Adaptation on the Shores of Lake Elsinore: Archaeological Investigations at a Stratified Site in Southern California. Statistical Research, Inc. Technical Series 59. Tucson, Arizona.
- Grimes, T., and C. Chiang. 2009. *City of Riverside Modernism Context Statement*. Prepared by Christopher A. Joseph & Associates. November 3, 2009. Accessed June 2022. https://www.riversideca.gov/historic/pdf/Modernism.pdf.
- Griset, S. 1996. "Southern California Brown Ware." Unpublished PhD dissertation; University of California, Riverside.
- Gumprecht, Blake. 1999. *The Los Angeles River: Its Life, Death, and Possible Rebirth*. The Johns Hopkins University Press, Baltimore, Maryland.
- Hale, M. 2001. "Technological Organization of the Millingstone Pattern in Southern California." Master's thesis; California State University, Sacramento.



- Hale, M. 2009. "San Diego and Santa Barbara: Socioeconomic Divergence in Southern California." PhD dissertation; University of California, Davis.
- Harrington, J.P. 1934. "A New Original Version of Boscana's Historical Account of the San Juan Capistrano Indians of Southern California." Smithsonian Miscellaneous Collections 92(4).
- Harrington, John P. 1942. Culture Element Distributions: XIX, Central California Coast. *Anthropological Records* 7:1. University of California Press: Berkeley.
- Hector, S.M. 2006. Cultural Resources Study for the Maintenance of Old Mission Dam, Mission Trails Regional Park, San Diego, California. Prepared for the City of San Diego.
- Heizer, R. 1978. "Introduction." In California, edited by R.F. Heizer, 1–6. Handbook of North American Indians, Vol. 8, edited by W.C. Sturtevant. Washington, D.C.: Smithsonian Institution.
- Heizer, R. and K.M. Nissen. 1973. The Human Sources of California Ethnography. Berkeley, California: University of California Archaeological Research Facility, Berkeley.
- Howard, Vivki. 2017. "The Rise and Fall of Sears." Smithsonian Magazine, Zócalo Public Square. July 25, 2017.
- https://www.smithsonianmag.com/history/rise-and-fall-sears-180964181/.
- Howell-Ardila, D. 2018. City of Riverside Latino Historic Context Statement. August 2018. Prepared for City of Riverside Community and Economic Development Department. Accessed June 2022. http://www.riversidereconnects.com/historic/pdf/P18-0641-Riverside_Latino_HCS_Draft.pdf.
- HRG (Historic Resources Group). 2007. *Cultural Resources of the Recent Past Historic Context Report*. The City of Pasadena, California.
- Hurt, S. 2014. "Riverside: Scientists, Park Officials Strive to Keep Legendary Orange Tree Alive." *The Press-Enterprise*. Published August 27, 2014. Accessed August June 2022. http://www.pe.com/articles/tree-749004-citrus-trees.html.
- Johnson, J.R., and J.G. Lorenz. 2006. "Genetics, Linguistics, and Prehistoric Migrations: An Analysis of California Indian Mitochondrial DNA Lineages." Journal of California and Great Basin Anthropology 26:33–64.
- Johnston, Bernice E. 1962. *California's Gabrielino Indians*. Frederick Webb Hodge Anniversary Publication Fund 8, Southwest Museum, Los Angeles.
- Katzanek, J. 2019. "Sears closing iconic Riverside location, 7 other Inland stores." The Press-Enterprise. Published November 8, 2019. Accessed June 28, 2022. https://www.pe.com/2019/11/08/sears-closing-11-area-stores-riverside-loses-4-la-3-oc-1-and-san-bernardino-3/.
- King, Chester D. 1994. *Native American Placenames in the Santa Monica Mountains National Recreation Area, Agoura Hills*. Topanga Anthropological Consultants, California.



- Kroeber, Alfred J. 1925. *Handbook of the Indians of California*. Bureau of American Ethnology Bulletin 78. Dover Publications, Inc., New York.
- Kyle, Douglas E. 2002. Historic Spots in California. 5th ed. Stanford University Press, Stanford, California.
- Laylander, D. 2010. "Linguistic Prehistory." Research Issues in San Diego Prehistory. Accessed August 31, 2012. http://www.sandiegoarchaeology.org/Laylander/Issues/index.htm.
- Laylander, D. 2000. Early Ethnography of the Californias, 1533-1825. Salinas, California: Coyote Press Archives of California Prehistory.
- Lightfoot, K.G. 2005. *Indians, missionaries, and merchants: the legacy of colonial encounters on the California frontiers*. Berkeley, California: University of California Press.
- Longstreth, Richard. 1998. City Center to Regional Mall: Architecture, the Automobile, and Retailing in Los Angeles, 1920-1950. Cambridge, Massachusetts: The MIT Press.
- McCawley, William 1996. The First Angelinos, the Gabrielino Indians of Los Angeles. Malki Museum Press, Banning.
- Moratto, Michael J. 1984. California Archaeology. Academic Press, Orlando, Florida.
- Morton, D.M., and F.K. Miller. 2006. Geologic Map of the San Bernardino and Santa Ana 30-minute x 60-minute quadrangles, California, Geology and Description of Map Units, Version 1.0: U.S. Geological Survey, Open-File Report 0F-2006-1217. 194 pp.
- Native American Heritage Commission. *About the Native American Heritage Commission*. State of California Native American Heritage Commission, 2021, http://nahc.ca.gov/about/. Accessed 22 Apr. 2021.
- NETR (Nationwide Environmental Title Research LLC). 2022a. Historical Topographic Maps of Project Site, City of Riverside, California dating from 1901, 1905, 1911, 1927, 1939, 1942, 1955, 1960, 1962, 1969, 1975, 1981, 2012, 2015, and 2018. Accessed February 2023. https://www.historicaerials.com/viewer
- NETR. 2022b. Historical Aerial Photographs of Project Site, City of Riverside, California dating from: 1931, 1938, 1948, 1954, 1963, 1966, 1967, 1985, 1994, 2002, 2005, 2009, 2010, 2012, 2014, 2016, and 2018. Accessed February 2023. https://www.historicaerials.com/viewer.
- Northwest Economic Associates (NEA) and Chester King 2004. Ethnographic Overview of the Angeles National Forest: Tataviam and San Gabriel Mountain Serrano Ethnohistory. Prepared for the U.S. Department of Agriculture.
- O'Neil, Stephen. 2002. The Acjachemen in the Franciscan Mission System: Demographic Collapse and Social Change. Masters thesis, Department of Anthropology, California State University, Fullerton.
- Patterson, T. 1971. A Colony for California, Riverside's First Hundred Years. Riverside, California: Press-Enterprise Company. https://archive.org/details/colonyforcalifor0000patt.



- Perkins, Arthur B. 1957. "Rancho San Francisco: a study of a California land grant." The Historical Society of Southern California Quarterly 39 (2): 99-126.
- Prosser, D. 2017. SurveyLA. Los Angeles Citywide Historic Context Statement, Context: Commercial Development 1859-1980, Theme: Neighborhood Commercial Development, 1880-1980. Prepared by City of Los Angeles. Department of City Planning. Office of Historic Resources. August 2017. Accessed June 2022. https://planning.lacity.org/odocument/7653581a-e554-43eb-840f-2b0e2916eccc/NeighborhoodCommercialDevelopment_1880-1980.pdf.
- Reid, Hugo. 1926. The Indians of Los Angeles County. Privately printed, Los Angeles.
- Rogers, M.J. 1945. "An Outline of Yuman Prehistory." Southwestern Journal of Anthropology 1:167-198.
- San Bernardino County Sun. 1968. "Two Complete Sears Stores to Serve You." Newspapers.com: The San Bernardino County Sun (San Bernardino, California). August 16, 1968. Pg. 28.
- San Bernardino County Sun. 1990. "Driving Instructor." Newspapers.com: The San Bernardino County Sun (San Bernardino, California). March 25, 1990. Pg. 65.
- Sparkman, Philip. 1908. The Cultural of the Luiseño Indians. University of California Publications in American Archaeology and Ethnology 8:187–234. Berkeley.
- State Lands Commission. 1982. Grants of Land in California Made by Spanish or Mexican Authorities. https://www.slc.ca.gov/wp-content/uploads/2018/11/1982-GrantsSpanishMexican.pdf. Accessed February 2023.
- Stonehouse, M. 1965. John Wesley North and the Reform Frontier. Minneapolis, Minnesota: University of Minnesota Press.
- UCSB (University of California, Santa Barbra). 2022 Historic Aerial Photographs Project site dating from: 1931, 1938, 1954, 1963. Map & Imagery Laboratory (MIL) UCSB Library, Electronic Resource, http://mil.library.ucsb.edu/ap_indexes/FrameFinder. Accessed June 6, 2022.
- USDA (U.S. Department of Agriculture). 2022a. Web Soil Survey. USDA, Natural Resources Conservation Service, Soil Survey Staff. Accessed February 2023. http://websoilsurvey.nrcs.usda.gov.
- USDA. 2022b. Web Soil Survey. USDA, Natural Resources Conservation Service, Official Soil Series Descriptions. Accessed February 2023. https://soilseries.sc.egov.usda.gov.
- USGS (United States Geological Society). 2022. Mineral Resources Online Spatial Data. Interactive maps and downloadable data for regional and global analysis. Accessed February 2023. https://mrdata.usgs.gov/
- Wallace, William. 1955. Suggested Chronology for Southern California Coastal Archaeology. Southwestern Journal of Anthropology 11:214-230.



- Warren, Claude N. 1968. "Cultural Tradition and Ecological Adaptation on the Southern California Coast." In Archaic Prehistory in the Western United States, edited by Cynthia Irwin-Williams, pp. 1-14. Eastern New Mexico University Contributions in Anthropology No. 1. Portales.
- Warren, C.N., G. Siegler, and F. Dittmer. 2004. "Paleoindian and Early Archaic Periods." In Prehistoric and Historic Archaeology of Metropolitan San Diego: A Historic Properties Background Study. Prepared for the Metropolitan Wastewater Department, City of San Diego. Encinitas, California: ASM Affiliates.
- Waugh, John C. 2003. On the Brink of Civil War: The Compromise of 1850 and How It Changed the Course of American History. Scholarly Resources Inc., Wilmington, Delaware.
- White, Raymond. 1963. Luiseño Social Organization. University of California Publications in American Archaeology and Ethnology 48:91-194. Berkeley.





Appendix A Confidential CHRIS Records Search Results

Not included in nonconfidential version

Appendix B

Confidential NAHC SLF Search Results

Not included in nonconfidential version

Appendix CPrevious Evaluation

	of California The Resou RTMENT OF PARKS AND	• •	Primary # HRI #	
	MARY RECORD	KLCKLATION	Trinomial	
I IXIII	MAINT INECOND		NRHP Status Code 3CS/5S3	
		Other Listings		
		Review Code	Reviewer	Date
Page	1 of 3	*Resource Name o	r #: (Assigned by recorder) Sears	
P1.	Other Identifier:			
*P2.	Location: Not for Pu	blication 👱 Unr		
	County Riverside USGS 7.5' Quad	Date	and (P2c, P2e, and P2b or P2d. Atta; R; of _	
C.	A 1.1 = 0.04 A 11 4		City Riverside	Zip <u>92504</u>
d.			urces) Zone,mE/	mN
e.	Other Locational Data: (e.g	., parcel #, directions to	resource, elevation, etc., as appropriate)	
*P3a.	Description: (Describe reso	urce and its major eleme	ents. Include design, materials, condition, alter	rations, size, setting, and boundaries)
Sears	is a Mid-Century Modern	department store	building. It is rectangular in plan, co	vered by a flat roof, and two
	•	•	e is characterized by asymmetrical n	-
	-		nd tile are used in the walls. Palm tre	
	-	-	s around the building. The north fac	· · · · · · · · · · · · · · · · · · ·
			and Auto Center has a rectangular p	
featur	es a row of garage doors	. The western wall	is made of rock and extends to form	a parapet. Next to the wall
are so	ome small palms. All arou	nd the property are	e palm trees and within the parking l	ot are landscaped medians.
			JDG Commoraid Building 2 stories	and under
*P3b.			HP6-Commercial Building, 3 stories	
*P4.Res	sources Present: <u></u> ✓ Build	ingStructure	Object Site District Eleme	nt of DistrictOther (Isolates, etc.) . Description of Photo: (view, date,
				ssion #)
			<u>Jan</u>	uary 28, 2009
				Date Constructed/Age and
1			Sou	rce: ✓ Historic Prehistoric
			106	Both 33, Building Permit
4				ss, Building Perriit
			*27	Owner and Address.
	- May 1714	Mrs.	· P/.	Owner and Address:
	33%	7		
			2 M	
		100000000000000000000000000000000000000	*P8.	Recorded by: (Name, affiliation, address) Teresa Grimes and
20				ristina Chiang; CAJA
ř			523	3 W. 6th Street, Suite 1134
			Los	s Angeles, CA 90014
		-	*80	Data Basardadı
11				Date Recorded: il 15, 2009
			*P10	D. Survey Type: (Describe)
			III.	JIIIIV C
		The same of the sa	The state of the s	
*P11. F	Report Citation: (Cite survey	report and other sources	, or enter "none.") Modernism Context	Statement for the City of
Kiveisi	de, Certified Local Gover	iiiieiil Giaiil		
*Attach	ments: NONE Loca	tion Map Continu	ation Sheet ✓ Building, Structure, and	d Object Record
	aeological Record Distr	· ——	r Feature Record Milling Station Re	-
	act Record Photograph		· (List):	
	grupi	0.1101	/ - //·	

DPR 523A (1/95) *Required information

Primary #

BUILDING, STRUCTURE, AND OBJECT RECORD

				*NRHP Star	tus Code 3C	;S/5S3		
Page	2 of 3			ne or # (Assigned by re	ecorder) Sea	rs		
B1. B2.	Historic Name Common Nam		Roebuck & Compa	ny				
B3.	Original Use:		ent Store	B	4. Present Us	se: Depa	artment Store	
	Architectural	Style: Mic	d-century Modern					
*B6.	Construction	History: (Construction date, alter	ations, and date of altera	tions)			
1963	3 constructed							
*B7. *B8.	Moved? √_No Related Featu		_Unknown Date	:	Ori	iginal Lo	ocation:	
B9a. * B10.			kman Associates Architecture		_ b. Builder:	Lingrei Area	rot S M. C. Riverside	
	Period of Sig			Property Type	Store		Applicable Criteria	3
(Discus	s importance in te	erms of histor	ical or architectural cor	ntext as defined by theme	e, period, and ge	ographic s	scope. Also address inte	grity.)
loca oper mate build by p impr the f	I level in the coned in 1964 and areitals, and the ding is typical arking on all sove the lighting unctional required War II and in the distance of the lighting the distance of the lighting and in the distance of the lighting of the light	ontext of ind is still be a landscap of the possides. Sea ang and distuirements is now a harmonic still be a land and a land and a land	modern architecture in the peing used as a Seing. It is the only est-war Sears stores results began elimination play of merchandiof the store becar	re in Riverside as a ears today. The not example of a Mid-C s: a large, windowleng windows in their se, as well as the eme the driving forcement store design.	a good exam reworthy feat entury Mode ess, free-star r stores abov efficiency of t es of the desi	ple of th tures are ern depa nding, si ve the gr the mech ign. The	erion 3. It is significate Mid-Century Mode the asymmetrical runtment store in Riveringle-story building stround floor in the 19 hanical systems. In a concept gained polytox designs of today	ern style. It massing, the riside. The surrounded 30s to other words, pularity after
*B12.	References:				-II. OI'-I		MIT D 4007	
Bull	aing Permits;	Richard L	ongstreth, City Ce	nter to Regional M	ali, Cambrido	ge: The	MIT Press, 1997.	
B13.	Remarks:				(Ske	tch Map	with north arrow requ	ired.)
*B14.	Evaluator: (Chiang and Teresa 1/15/09	a Grimes			Capalinas W.	
	(This sp	oace reserv	ed for official comm	nents.)	Sales N. Ann.			Granada Ave

DPR 523B (1/95) *Required information

State of California The Resources Agency DEPARTMENT OF PARKS AND RECREATION CONTINUATION SHEET	Primary # HRI # Trinomial				
	or # (Assigned by recorder) Sears				
*Recorded by: Christina Chiang and Teresa Grimes	*Date 4/30/09				
✓ ContinuationUpdate					

Significance continued:

mid-century architects softened the blank walls by making them back drops for landscaping and signage. Decorative elements were concentrated near entrances and often took the form of contrasting materials such as stone and shading devices such as canopies.

The building was designed by Charles Luckman Associates, one of the leading corporate architecture firms in the United States. Born in 1909, Luckman achieved success as a businessman as well as an architect. He trained at the University of Illinois, but went into sales after graduating during the depths of the Great Depression. He was dubbed the "Boy Wonder of American Business" when he was named president of the Pepsodent toothpaste company in 1939. Through acquisition, he later became president of Lever Brothers, and helped plan their New York skyscraper, Lever House. Reminded of his architectural roots, Luckman resigned the presidency of Lever Brothers, moved to Los Angeles and began practicing architecture with fellow University of Illinois graduate William Pereira in 1950. Their partnership led to works such as CBS Television City, but the two went separate ways in 1958. The firm was reorganized as Charles Luckman Associates, and soon had offices in Boston, Chicago, and Phoenix. The firm went on to design the Prudential Center in Boston, the new Madison Square Garden in New York City, and the NASA Manned Spacecraft Center in Houston. In 1977, Luckman retired and the firm became known as the Luckman Partnership.

The only other 1960s department store building in Riverside is the Broadway at Tyler Mall (1969), which is also by Charles Luckman Associates. In contrast, the Broadway department store is three stories in height and is composed of interlocking boxes for staggered massing. The Sears department store retains a high level of integrity as there are no apparent exterior alterations.

DPR 523L (1/95) *Required information

Appendix D

DPR Form for 5261 Arlington Avenue

State of California & The Resources Agency
DEPARTMENT OF PARKS AND RECREATION
DEPARTMENT OF PARKS AND RECREATION

PRIMARY RECORD

Primary # HRI #

Trinomial

NRHP Status Code 3S/3CS/5S3

UPDATE

Other Listings Review Code

Reviewer

Date

Page 1 of 15 *Resource Name or #: (Assigned by recorder) 5261 Arlington Avenue

P1. Other Identifier:

*P2. Location: □ Not for Publication ■ Unrestricted

- *a. County Los Angeles and (P2c, P2e, and P2b or P2d. Attach a Location Map as necessary.)
- *b. USGS 7.5' Quad Riverside West Date 2021 T 2S; R 5W of Sec San Bernardino B.M.
- c. Address 5261 Arlington Avenue City Riverside Zip 92504
- d. UTM: (Give more than one for large and/or linear resources) Zone 11N, 461465 mE/ 3756357 mN
- e. Other Locational Data: (e.g., parcel #, directions to resource, elevation, decimal degrees, etc., as appropriate)

 APN 226-180-015

*P3a. Description: (Describe resource and its major elements. Include design, materials, condition, alterations, size, setting, and boundaries)

The subject property is comprised of a large commercial building connected to an auto center surrounded by a paved parking lot. The Sears building is positioned in the middle of the property with the Sears Auto Center to the west. The Sears building is a two-story Mid-Century Modern commercial building completed in 1964. The two-story department store is rectangular in plan with a flat roof and is clad in concrete, brick, tile, and stone. **See Continuation Sheet.**

*P3b. Resource Attributes: (List attributes and codes) HP6. 1-3 story commercial building

*P4.Resources Present: ■ Building □ Structure □ Object □ Site □ District □ Element of District □ Other (Isolates, etc.)

P5a. Photograph or Drawing (Photograph required for buildings, structures, and objects.)

P5b. Description of Photo: (view, date, accession #) Primary south elevation, view to the northwest (IMG 0566)

*P6. Date Constructed/Age and Source: ■ Historic □ Prehistoric □ Both 1964 (Assessor; building permits)

*P7. Owner and Address:

Foulger Pratt

136 Calle de Los Molinos
San Clemente, CA 92672

*P8. Recorded by: (Name, affiliation, and address)

Allison Lyons, MSHP, Dudek, 38 N Marengo Avenue, Pasadena, CA 91101

***P9. Date Recorded**: <u>July 5,</u> 2022

*P10. Survey Type: (Describe)
Intensive

***P11. Report Citation**: (Cite survey report and other sources, or enter "none.")

Historic Resources Technical Report for 5261 Arlington Avenue, Riverside, California.

*Attachments: □NONE ■Loca		■Location Map	Location Map ■Continuation Sheet		■Building, Structure, and Object Record		
□Archaeological Re	ecord	□District Record	□Linear Feature R	Record	□Milling Station Record	□Rock Art Record	
☐Artifact Record	□Photo	ograph Record	☐ Other (List):				

DPR 523A (9/2013) *Required information

Primary # HRI#

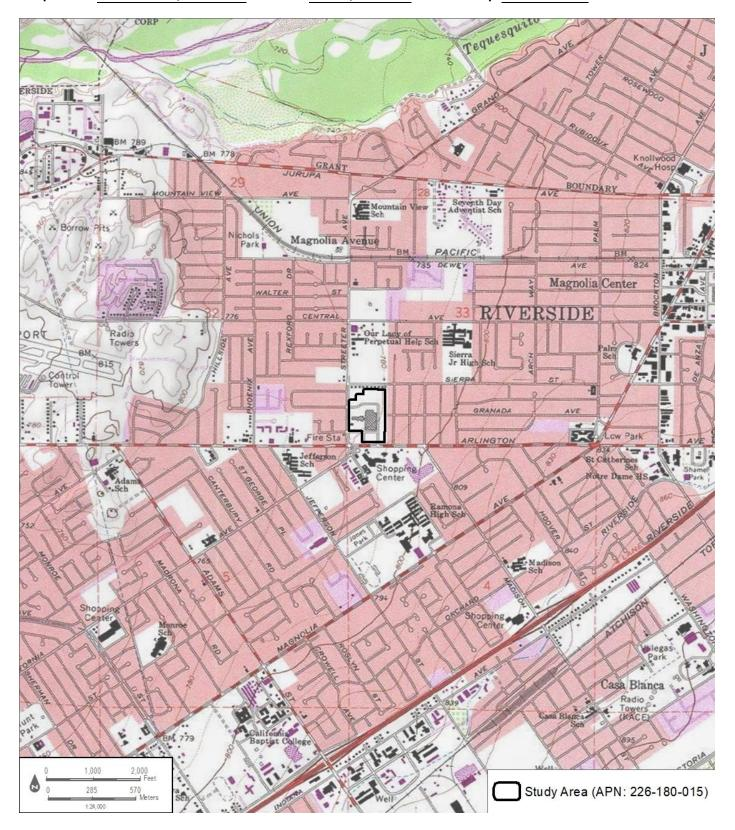
Trinomial UPDATE

LOCATION MAP

Page

*Resource Name or # (Assigned by recorder) 5261 Arlington Avenue

*Map Name: Riverside, CA *Scale: 1:24,000 *Date of map: 2021



Primary # HRI#

BUILDING, STRUCTURE, AND OBJECT RECORD

UPDATE

БОІ	ILDING, STRUCTURE, AND OBJECT	NECOND OPDATE
*Reso	urce Name or # (Assigned by recorder) 5261 Arlingto	on Avenue *NRHP Status Code 3S/3CS/5S3
Page	<u>3</u> of <u>15</u>	
	Historic Name: 5261 Arlington Avenue / Se Common Name: Sears	ars Roebuck & Co.
	Original Use: Commercial Building E	4. Present Use: Vacant
	Architectural Style: Mid-Century Modern	<u></u>
*B6.	Construction History: (Construction date, alterations, and o	late of alterations)
		ue contains one commercial building and auto
Offic		permit and the Los Angeles County Assessor's re constructed in 1964. See continuation
*B7.	Moved? ■No □Yes □Unknown Date:	Original Location:
*B8.	Related Features:	
D0-	Analyticate Charalter Turning Paradistra	h Duilden Tân waard G. M. G
B9a. *B10 .	Architect: Charles Luckman Associates Significance: Theme Mid-Century Modern	b. Builder: Lingrerot S M. C Architecture (1940-1975) Area N/A
DIU.		Type Commercial Applicable Criteria
		mark Criteria 1, 3, 5, and 7 and Riverside
	Structure of Merit Criteria 1, 4, and	
		ntext as defined by theme, period, and geographic scope. Also address
	integrity.)	
Signi	ificance Summary	
NRHP Culti	and CRHR under Criteria C/3 and und ural Heritage Landmark under Criteria	property appears eligible for listing in the er local designation as a City of Riverside 1, 3, 5, and 7 and Structure of Merit under merit and integrity. See Continuation Sheet.
B11. *B12 .	Additional Resource Attributes: (List attributes and code References :	s)
See (Continuation Sheet.	(Sketch Map with north arrow required.)
		(Okciell Map with Horiti allow required.)
B13.	Remarks:	Siera St. APN: 226-180-015
*B14.	Evaluator: Sarah Corder, MFA	
	*Date of Evaluation: July 5, 2022	
		euog
(This	space reserved for official comments.)	

DPR 523B (9/2013) *Required information

Primary# HRI # Trinomial UPDATE

CONTINUATION SHEET

Property Name: 5261 Arlington Avenue

Page __4 _ of __15

*P3a. Description (continued):

The primary (south) elevation faces Arlington Avenue (Exhibit 1). It features an asymmetrical massing, horizontal planes, and contrasting materials of stone and tile with rectangular roof overhangs that wrap around the building. Palm trees are integrated into the overhangs located at the corners of the elevation. Above the horizontal plane is textured tile and an outline of a Sears sign that has been removed. The elevation features two entrances which have been boarded up with plywood. The entrances flank a rock wall and no windows. The rear (north) elevation features a folded plate canopy supported by six posts and a breezeblock patio that wraps around to the side (west) elevation (Exhibit 2). The elevation has an asymmetrical arrangement of two doors and no windows. At the left of the elevation is a sloping loading area with five cargo bays. The side (west) elevation is clad in brick and concrete. The elevation is flat plane with a recessed alcove. The horizonal canopy bisecting the elevation has trees integrated at the corners of the elevation. It features an asymmetrical fenestration of one entrance that has been boarded up and no windows. An awning on the side (west) elevation of the building extends to the Auto Center. The side (east) elevation is clad in brick and has two entrances which have been covered with plywood. The entrances flank a rock wall with a horizontal canopy running along the elevation with rectangular canopies at the corners with palm trees incorporated into the design. Above the horizontal plane of the canopy is blank brickwork.

Sears Auto Center (1964)

Located to the west of the Sears building is the Auto Center. It has a regular plan, a flat roof, and is clad in metal sheet and brick. The primary (south) elevation features an asymmetrical arrangement of six garage doors next to a recessed alcove which has been boarded up (Exhibit 3). A horizontal plane extends along the elevation above the garage doors. The side (west) elevation features a rock-clad wall which forms a parapet with palm trees in front of it (Exhibit 4). The side (east) elevation has a recessed entrance which has been boarded up, with brick at the base of the elevation. The rear (north) elevation features a recessed alcove with a brick base, six bays of garage doors, and a horizontal canopy that extends along the elevation above.

Paved parking lots with landscaped meridians surround the buildings. Palm trees line the perimeter of the buildings and property, lining the edge of the property along Arlington Avenue and Streeter Avenue.

Primary# HRI # Trinomial **UPDATE**

CONTINUATION SHEET

Property Name: 5261 Arlington Avenue

Page <u>5</u> of <u>15</u>

Exhibit 1. Primary (south) elevation, view looking northwest (Dudek photo file no. IMG_0566)



Exhibit 2. Rear (north) and side (west) elevations, view looking southeast (Dudek photo file no. IMG_0535)



Primary# HRI # Trinomial **UPDATE**

CONTINUATION SHEET

Property Name: 5261 Arlington Avenue

Page 6 of 15

Exhibit 3. Primary (south) elevation of Auto Center, view looking north (Dudek photo file no. IMG 0522)




Exhibit 4. Side (west) and primary (south) elevations of Auto Center, view looking northeast (Dudek photo file no. IMG_0527)



Primary# HRI # Trinomial UPDATE

CONTINUATION SHEET

Property Name: 5261 Arlington Avenue

Page 7 **of** 15

Identified Alterations

The following alterations to the Sears building were observed during the intensive-level survey. Unless indicated, the dates of these alterations are unknown:

Original SEARS signage has been moved, replaced, then removed

History of the Subject Property

Historic aerial images show the property was primarily citrus orchards and farmland between 1931 and 1963, with small residences on site. The residences on site were demolished to make way for the construction of a Mid-Century Modern department store designed by architect Charles Luckman. The general contracting firm was Los Angeles based Lindgren and Swinerton. In 1963, groundbreaking ceremonies for the subject property, the Sears building, took place with special guests including building's architect, Charles Luckman, and Associates, Riverside store manager T.C. Hujar, Sears California zone manager H.E. Rademacher, and Mayor Dales of Riverside in attendance. The project included a 184,754 square-foot department store and 24,294-square-foot auto service station accommodating 24 cars for service and 1,722 parking spaces. On May 6, 1964, Sears opened its new department store at 5261 Arlington Avenue, moving its storefront from its former downtown Riverside location. (Exhibit 5) (Grimes and Chiang 2009; NETR 1931, 1963; Daily Record 1964; Colton Courier 1963a, Colton Courier 1963b).

Exhibit 5. 1963 architect's rendering of the subject property (The Colton Courier 1963)



The period after World War II until the 1970s was one of expansion for the Sears department store chain. The subject property is typical of post-World War II Sears stores and features a large, functional, windowless, free-standing building with twelve entrances, surrounded by a generous parking lot on all sides. All incoming and outgoing truck traffic was handled

Primary# HRI # Trinomial **UPDATE**

CONTINUATION SHEET

Property Name: 5261 Arlington Avenue

Page 8 of 15

via a large ramp leading directly to the building's basement level, located at the north elevation of the Sears building. The Sears building in Riverside was supplemented by an automobile service center. Building materials included concrete, brick, stone, stainless steel, aluminum, and glass. Sears stopped installing windows in their stores after the 1930s to control lighting of merchandise from the interior. The functional design of the building was replicated after World War II for department stores. By the mid-1950s, the number of Sears stores in the United States had passed 700. By 1968, there were two Sears stores in the general area: 5261 Arlington Avenue in Riverside and 100 Inland Center in San Bernardino.

Sears, Roebuck, and Company maintained ownership of the subject property until the mid-2010s. The property has not undergone changes over time, with the exception of the replacement and removal of Sears signage. In the 1990s, the property additionally functioned as a driving school site. In 2019, Sears closed its doors, and the building remains vacant and unoccupied today (Katzanek 2019; San Bernardino County Sun 1990; San Bernardino County Sun 1968; Colton Courier 1963b; Grimes and Chiang 2009; Howard 2017).

NRHP/CRHR Statement of Significance

The subject property meets Criterion C/3 for individual listing in the NRHP and CRHR, based on the following significance evaluation.

Criterion A/1: That are associated with events that have made a significant contribution to the broad patterns of our history.

Archival research indicated that the construction of the subject property began in 1964 with the completion of a 184,754-square-foot Sears, Roebuck & Co. building and 24,294square-foot Sears auto center. The property followed a continuous trend of department stores constructed outside downtown centers throughout the 1950s and 1960s and was part of Riverside's increasing commercial growth in the post-World War II years. By 1953, Riverside was the 14th fastest-growing cities in the western United States to the Press Enterprise (Press Enterprise 1953). Notably, the 1950s saw the opening of several highways serving the city, which prompted a rise in automobile culture, suburban residential growth away from city centers, and corresponding shifts in commercial consumption and development. Commercial businesses moved outside of Riverside's downtown core, as shopping centers and standalone department stores like the subject property opened to be closer to residential subdivisions. While the subject property was part of this broader development trend that moved commercial businesses away from downtowns and toward residential sprawl, there is no indication that the subject property itself was an important driver of the community's development and identity or that its contribution to this pattern was particularly significant. The Sears building does not appear to be a unique or important example of the company's mid-twentieth century expansion or shopping trends of this time. The Sears building was a typical example of the Sears department stores constructed in suburban areas during this period. This trend began post-World War II and continued through the 1970s. Over 700 new Sears stores were constructed nationwide by the mid-1950s. The Sears building was neither the first nor the last of this development pattern, rather it followed the continuous trend of Sears stores constructed outside of downtown areas.

Archival research did not indicate that the property made contributions to the broad patterns of history, rather it followed the typical history of a mid-century department store. Based on the results of archival research and for the reasons outline above, the property does not appear to maintain connections with events that have made a significant

Primary# HRI # Trinomial **UPDATE**

CONTINUATION SHEET

Property Name: 5261 Arlington Avenue

Page 9 of 15

contribution to the broad pattern of national, state, or local history. For these reasons, the property does not appear eligible under NRHP/CRHR Criterion A/1.

Criterion B/2: That are associated with the lives of persons significant in our past.

To be found eligible under NRHP Criterion B/2, a property must retain sufficient integrity and be directly tied to the important person and the place where the individual conducted or produced the work for which he or she is known. Archival research did not indicate any such direct association with individuals that are known to be historic figures at the national, state, or local levels and the subject property. As such, the subject property is not known to have any historical associations with people important to the nation's or state's past. Due to a lack of identified significant associations with important persons in history, the subject property does not appear eligible under NRHP/CRHR Criterion B/2.

Criterion C/3: That embody the distinctive characteristics of a type, period, or method of construction, or that represent the work of a master, or that possess high artistic values, or that represent a significant and distinguishable entity whose components may lack individual distinction.

The subject property at 5261 Arlington Avenue embodies distinctive characteristics of a type, period, or method of construction. The property was originally constructed in the mid-twentieth century as a Mid-Century Modern department store. To be eligible, a property must clearly contain enough characteristics of an architectural style to be a true representation of that style. Although there have been minor alterations to the exterior of the subject property, it has not undergone major exterior alterations and the building displays all its character-defining features of its Mid-Century Modern style and exhibits quality of design. The street-facing elevations retain the original design features. The property features asymmetrical massing, contrasting stone and tile materials, and landscaping incorporated into the design.

The subject property was designed by Charles Luckman Associates, with Charles Luckman serving as project architect. Charles Luckman was an important mid-century architect who worked prolifically in California. The subject property, however, is not a significant representation of his work and does not embody a particular phase in his professional trajectory. Luckman designed many department stores in Southern California throughout his career, including several Robinson's department stores in the Los Angeles-area at the beginning of his architecture career in the 1950s (with then-partner William Pereira), and buildings such as the former Broadway Plaza Galleria Shopping Mall (1974) in downtown Los Angles in his later career. There are better and more notable examples of Luckman's work in the region, including the Forum in Inglewood (1967) and the Los Angeles Convention Center (1971).

The subject property is one of only two remaining Mid-Century Modern department stores in Riverside, the other being the Broadway at Tyler Mall (1969), also designed by Charles Luckman Associates, which has been modernized (Grimes and Chiang 2009: 71).

While the Sears building embodies the distinctive characteristics of the Mid-Century Modern department store, it does not appear to possess high artistic values by articulating a particular concept of design to the extent that it expresses an aesthetic ideal. The last component of Criteria C/3, representing a significant and distinguishable entity whose components may lack individual distinction, is the most applicable to districts. The subject property does not appear likely to contribute to a potential

Primary# HRI # Trinomial UPDATE

CONTINUATION SHEET

Property Name: 5261 Arlington Avenue

Page 10 **of** 15

historic district, due to the lack of a cohesive grouping of intact properties in the area.

While there are better examples of the Mid-Century Modern department store typology in the United States, the subject property is an excellent and rare example of its type for the City of Riverside and as a result, could rise to the eligibility thresholds for both state and national listing. For these reasons, 5261 Arlington Avenue appears eligible for listing in both the NRHP/CRHR under Criterion C/3 as it embodies distinctive characteristics of a type, period, or method of construction as an excellent and rare example of a Mid-Century Modern department store in Riverside.

Criterion D/4/4: That have yielded, or may be likely to yield, information important in prehistory or history.

The subject property is not significant under Criterion D of the NRHP or Criterion 4 of the CRHR as a source, or likely source, of important historical information nor does it appear likely to yield important information about historic construction methods, materials, or technologies.

City of Riverside Statement of Significance

For the reasons discussed in the NRHP and CRHP evaluation above, Dudek recommends that the subject property eligible as a Structure of Merit under Criteria 1, 4, and 6. It also appears eligible as a City of Riverside landmark under Criteria 1, 3, 5, and 7, as it is an excellent example of a Mid-Century Modern department store and appears to be one of only two extant Mid-Century Modern department stores in Riverside.

Riverside Landmark Criteria

1. Exemplifies or reflects special elements of the City's cultural, social, economic, political, aesthetic, engineering, architectural, or natural history;

As discussed above in Criteria C/3, the property exemplifies or reflects special elements of the City's architectural merit as an excellent example of the Mid-Century Modern style and the history of Modernism in Riverside.

2. Is identified with persons or events significant in local, state or national history;

As discussed above in Criteria A/1 and B/2, the subject property is not identified with a particular person or historical event significant to local Riverside or state and national history.

3. Embodies distinctive characteristics of a style, type, period or method of construction, or is a valuable example of the use of indigenous materials or craftsmanship;

As discussed above in Criteria C/3, the property embodies the characteristics of a distinctive architectural style, period, or method of construction. It is an intact example of a Mid-Century Modern department store and was designed by a master architect, Charles Luckman. It rises to the level of significance necessary to be considered under this criterion.

State of California & Natural Resources Agency
DEPARTMENT OF PARKS AND RECREATION

Primary# HRI # Trinomial **UPDATE**

CONTINUATION SHEET

Property Name: 5261 Arlington Avenue

Page 11 of 15

4. Represents the work of a notable builder, designer, or architect, or important creative individual;

As discussed above in Criteria C/3, the architecture firm Charles Luckman Associates and project architect Charles Luckman rise to the level of notable designers and architects, however the property is not representative of their work and better examples exemplifying the phases of their career and key design styles exist elsewhere through Southern California and cannot be considered under this criterion.

5. Embodies elements that possess high artistic values or represents a significant structural or architectural achievement or innovation;

As discussed above in Criteria C/3, the property possesses high artistic value and represents an architectural achievement.

6. Reflects significant geographical patterns, including those associated with different eras of settlement and growth, particular transportation modes, or distinctive examples of park or community planning, or cultural landscape;

As discussed above in Criteria A/1 the property is not part of a development pattern. It is one of many department stores in California that and in this way, is related to a state-wide pattern of department store planning. However, compared to other examples, it is not a particularly reflective example and did not influence the growth of Sears buildings. It did not provide timely innovations that could not be found elsewhere in California. Therefore, it should not be considered particularly reflective of the postwar department store planning pattern.

7. Is one of the last remaining examples in the City, region, State, or nation possessing distinguishing characteristics of an architectural or historical type or specimen; or

The subject property is one of many examples of a Mid-Century Modern department store and is common throughout the state. However, it is the only two Mid-Century Modern department stores in the City of Riverside. In 2009, the City of Riverside's Modernism context noted that the only other example of a 1960s Mid-Century Modern department store building was Broadway at Tyler Mall (1969), also designed by Charles Luckman Associates (Grimes and Chiang 2009: 71). While this building is still extant and its original design is recognizable, it has undergone more readily apparent modernization over the years than the subject property. The subject property thus appears to be a rare intact example of its architectural type in the city.

8. Has yielded or may be likely to yield, information important in history or prehistory.

As discussed above in Criteria D/4 there is nothing to indicate that the subject property is likely to yield information important to Riverside's history or prehistory.

Riverside Structure of Merit Criteria

City of Riverside defines a "Structure of Merit" as any improvement or natural feature which contributes to the broader understanding of the historical, archaeological, cultural, architectural, community, aesthetic or artistic heritage of the City, retains sufficient integrity, and:

State of California & Natural Resources Agency DEPARTMENT OF PARKS AND RECREATION

Primary# HRI # Trinomial UPDATE

CONTINUATION SHEET

Property Name: 5261 Arlington Avenue

Page 12 **of** 15

1. Has a unique location or singular physical characteristics or is a view or vista representing an established and familiar visual feature of a neighborhood community or of the City

The subject property has singular physical characteristics. It is an established visual feature along Arlington Avenue, and is distinctive as one of only two remaining Mid-Century Modern department stores in Riverside.

2. Is an example of a type of building which was once common but is now rare in its neighborhood, community or area;

The Mid-Century Modern department store typology is not rare in within the context of Southern California at large. This typology, however, does not appear to have been common in Riverside, although the City boasted many post-World War II shopping malls and shopping centers in other modern styles, such as the 1959 Googie Brockton Arcade (Chiang and Grimes 200: 32). While the subject property appears to be one of only two extant examples of 1960s Mid-Century Modern department stores and is therefore a rare example of its type in the city, this typology does not appear to have ever been common in Riverside.

3. Is connected with a business or use which was once common but is now rare;

The subject property was originally a Sears department store. While there are now only a handful of operational Sears stores remaining in California, retail department stores as a business type are not rare in Riverside or in Southern California more broadly.

4. A cultural resource that could be eligible under landmark criteria no longer exhibiting a high level of integrity, however, retaining sufficient integrity to convey significance under one or more of the landmark criteria;

The subject property meets the City of Riverside Landmark criteria. The subject property is relatively intact and unchanged and has the integrity to support significance and architectural merit.

5. Has yielded or may be likely to yield, information important in history or prehistory; or

As discussed above in Criteria D/4 and Landmark Criteria 8, there is nothing to indicate that the subject property is likely to yield information important to Riverside's history or prehistory.

6. An improvement or resource that no longer exhibits the high degree of integrity sufficient for landmark designation, yet still retains sufficient integrity under one or more of the landmark criteria to convey cultural resource significance as a structure or resource of merit.

The property exhibits a high degree of integrity and meets the qualifications for this criterion.

Integrity Discussion

In addition to meeting one or more of the above criteria, an eligible resource must retain integrity, which is expressed in seven aspects: location, design, setting, workmanship, materials, feeling, and association. All properties change over time. Consequently, it is

State of California Natural Resources Agency
DEPARTMENT OF PARKS AND RECREATION

Primary# HRI # Trinomial **UPDATE**

CONTINUATION SHEET

Property Name: 5261 Arlington Avenue

Page 13 **of** 15

not necessary for a property to retain all its historic physical features or characteristics. The property must retain, however, the essential physical features that enable it to convey its historic identity. The essential physical features are those features that define both why a property is significant and when it was significant.

Summary of Evaluation Findings

The subject property appears eligible for listing in the NRHP and CRHR under Criteria C/3 and under local designation as a City of Riverside Cultural Heritage Landmark under Criteria 1, 3, 5, and 7 and Structure of Merit under Criteria 1, 4, and 6 due to architectural merit and integrity.

*B12. References:

- Arizona Republic. 1972. "His Third Pinnacle." Newspapers.com: Arizona Republic (Phoenix, Arizona). September 24, 1972. Pg. 42.
- Bailey, J.F. 1961. "The Growth of Riverside." Unpublished thesis; University of California, Riverside. Riverside Special Collections Department.
- Brown, J., and J. Boyd. 1922. History of San Bernardino and Riverside Counties: With Selected Biography of Actors and Witnesses of the Period of Growth and Achievement. The Western Historical Association.
- Caltrans (California Department of Transportation). 2007. A Historical Context and Archaeological Research Design for Agricultural Properties in California. Sacramento, California: Division of Environmental Analysis, California Department of Transportation.
- "Charles Luckman." 2020. Los Angeles Conservancy. Copyright 2020. Accessed June 8, 2022. https://www.laconservancy.org/architects/charles-luckman.
- City of Riverside. 2022. Permit Records Search. Accessed May 9, 2022. https://aquarius.riversideca.gov/permits/Browse.aspx?dbid=1&cr=1.
- Colton Courier. 1963a. "Proposed Sears Store." Newspapers.com: The Colton Courier (Colton, California). April 9, 1963, Pg. 2.
- Colton Courier. 1963b. "New Multimillion Sears Store Planned in Riverside."

 Newspapers.com: The Colton Courier (Colton, California). April 4, 1963, P.1, 2.
- Daily Record. 1964. "New Sears Store." Newspapers.com: Daily Record (Banning, California). May 5, 1964. Pg. 11.
- George, J., and M.C. Hamilton. 2009. Significance Assessment and Determination of Effects to Historical Resources along the Perris Valley Commuter Rail Line.

State of California & Natural Resources Agency DEPARTMENT OF PARKS AND RECREATION

Primary# HRI # Trinomial **UPDATE**

CONTINUATION SHEET

Property Name: 5261 Arlington Avenue

Page 14 of 15

Prepared for Dr. R. Motschall, Kleinfelder. Hemet, California: Applied Earthworks Inc.

- Grimes, T., and C. Chiang. 2009. City of Riverside Modernism Context Statement.

 Prepared by Christopher A. Joseph & Associates. November 3, 2009. Accessed June 2022. https://www.riversideca.gov/historic/pdf/Modernism.pdf.
- Howard, Vivki. 2017. "The Rise and Fall of Sears." Smithsonian Magazine, Zócalo Public Square. July 25, 2017.
- https://www.smithsonianmag.com/history/rise-and-fall-sears-180964181/.
- Howell-Ardila, D. 2018. City of Riverside Latino Historic Context Statement. August 2018. Prepared for City of Riverside Community and Economic Development Department. Accessed June 2022. http://www.riversidereconnects.com/historic/pdf/P18-0641-Riverside Latino HCS Draft.pdf.
- HRG (Historic Resources Group). 2007. Cultural Resources of the Recent Past Historic Context Report. The City of Pasadena, California.
- Hurt, S. 2014. "Riverside: Scientists, Park Officials Strive to Keep Legendary Orange Tree Alive." The Press-Enterprise. Published August 27, 2014. Accessed August June 2022. http://www.pe.com/articles/tree-749004-citrus-trees.html.
- Katzanek, J. 2019. "Sears closing iconic Riverside location, 7 other Inland stores."

 The Press-Enterprise. Published November 8, 2019. Accessed June 28, 2022.

 https://www.pe.com/2019/11/08/sears-closing-11-area-stores-riverside-loses-4-la-3-oc-1-and-san-bernardino-3/.
- Longstreth, Richard. 1998. City Center to Regional Mall: Architecture, the Automobile, and Retailing in Los Angeles, 1920-1950. Cambridge, Massachusetts: The MIT Press.
- NETR (Nationwide Environmental Title Research LLC). 2022. Historic Aerial Photographs Project site dating from: 1948, 1966, 1967, 1985, 1994, 2002, 2005, 2009, 2010, 2012, 2014, 2016, and 2018. Accessed May 28, 2022. https://www.historicaerials.com/viewer.
- Patterson, T. 1971. A Colony for California, Riverside's First Hundred Years.
 Riverside, California: Press-Enterprise Company.
 https://archive.org/details/colonyforcalifor0000patt.

State of California & Natural Resources Agency DEPARTMENT OF PARKS AND RECREATION

Primary# HRI # Trinomial UPDATE

CONTINUATION SHEET

Property Name: 5261 Arlington Avenue

Page 15 **of** 15

- Prosser, D. 2017. SurveyLA. Los Angeles Citywide Historic Context Statement, Context:

 Commercial Development 1859-1980, Theme: Neighborhood Commercial Development,
 1880-1980. Prepared by City of Los Angeles. Department of City Planning. Office
 of Historic Resources. August 2017. Accessed June 2022.
 https://planning.lacity.org/odocument/7653581a-e554-43eb-840f2b0e2916eccc/NeighborhoodCommercialDevelopment_1880-1980.pdf.
- San Bernardino County Sun. 1968. "Two Complete Sears Stores to Serve You."

 Newspapers.com: The San Bernardino County Sun (San Bernardino, California).

 August 16, 1968. Pg. 28.
- San Bernardino County Sun. 1990. "Driving Instructor." Newspapers.com: The San Bernardino County Sun (San Bernardino, California). March 25, 1990. Pg. 65.
- Stonehouse, M. 1965. John Wesley North and the Reform Frontier. Minneapolis, Minnesota: University of Minnesota Press.
- UCSB (University of California, Santa Barbra). 2022 Historic Aerial Photographs
 Project site dating from: 1931, 1938, 1954, 1963. Map & Imagery Laboratory
 (MIL) UCSB Library, Electronic Resource,
 http://mil.library.ucsb.edu/ap_indexes/FrameFinder. Accessed June 6, 2022.

DUDEK-B

Supplemental Cultural Memorandum



MEMORANDUM 2231248

To: Jamie Chapman - Riverside Property Owner LLC.

From: Heather McDaniel McDevitt, RPA – Dudek Senior Archaeologist

Subject: 5261 Arlington Avenue - Supplemental Cultural Memo to the Cultural Resources Technical

Report 5261 Arlington Avenue, Riverside, California (McDaniel McDevitt et al. 2023)

Dates in Effect: October 6, 2023

cc: Stephanie Standerfer – Albert A. Webb and Associates

Attachment: Attachment A – Nonconfidential Version Cultural Resources Technical Report 5261 Arlington

Avenue, Riverside, California (McDaniel McDevitt et al. 2023)

Dear Mr. Chapman,

This memo provides the supplemental results and findings related to the assessment of the potential for the proposed 5261 Arlington Avenue Project (Project) offsite improvements to impact cultural resources. This memo has been prepared as a supplement to the *Cultural Resources Technical Report* (CRTR) 5261 Arlington Avenue, Riverside, California (McDaniel McDevitt et al. 2023) completed in June 2023. Since a portion of the proposed offsite utility line was not yet addressed by the California Historical Resources Information System (CHRIS) records search, this memo presents the results and confirms the assumed negative records search findings, assessment of impacts and the management recommendations provided in the CRTR. Following are a summary of the CHRIS records search results, a discussion of potential impacts and management recommendations. All other background and archival research were conducted for the utility line footprint as a part of the initial assessment with negative results.

Section 1. Records Search Results

Dudek conducted a supplemental search of the CHRIS at the Eastern Information Center (EIC), located on the campus of the University of California, Riverside. The search included any previously recorded cultural resources and investigations within a 0.5-mile radius of the proposed offsite improvements. Confidential Appendix A2 provides the complete records search results of this supplemental records search.

Section 1.1 Previous Cultural Resources Studies

Results of the CHRIS database records search indicate that eleven (11) previous cultural resource studies have been conducted within the supplemental records search area between 1995 and 2021. None of these studies, are mapped as having addressed the proposed Project site. Table 1, below, provides reference information for the eleven (11) previously conducted cultural resources investigations within 0.5-mile of the Project site.

Table 1. Previous Technical Studies Within a 0.5-Mile Radius of the Proposed Project Site

CHRIS Report Number	Authors	Date	Title	Proximity to Proposed Project Site
RI-03893	Brian D. Dillon	1995	Archaeological Assessment of the Riverside Cogeneration Project on the Santa Ana River, Riverside County, California	Outside
RI-05354	Tang, Bai, Michael Hogan, Josh Smallwood, and Terri Jacquemain	2005	Historical/Archaeological Resources Survey Report: Assessor's Parcel Number 190-370-021, City of Riverside, Riverside County, California	Outside
RI-05379	Keller, Jean	2003	A Phase I Cultural Resources Assessment of The Riverside Infill Project (4966 Jurupa Avenue)	Outside
RI-06006	Tang, Bai, Michael Hogan, Josh Smallwood, and Daniel Ballester	2003	Historical/Archaeological Resources Survey Report, Tentative Tract Map No. 31333, 4928 & 4962 Dewey Avenue, City of Riverside, Riverside County, CA	Outside
RI-07694	George, Joan, Peggy Beedle, and Vanessa A. Mirro	2008	Cultural Resources Report for the Santa Ana River Trunk Sewer Replacement Project, Riverside County, California	Outside
RI-08354	Josh Smallwood	2010	Archaeological Monitoring Report: Jurupa Avenue Underpass-Phase II Construction, Federal-Aid Project No. CML-5058(064), City of Riverside, Riverside County, California.	Outside
RI-08403	Joan George	2009	Letter Report: Phase-I Cultural Resources Addendum for the Santa Ana River Trunk Sewer Replacement Project, Riverside County, CA	Outside
RI-08415	Jeanette A. McKenna	2009	Letter Report: A Summary of the Proposed Improvements at the Mountain View Elementary School Campus in the City of Riverside, Riverside County, California.	Outside
RI-09214	Robin D Turner	2014	Cultural Resources and Paleontological Resources Monitoring Report for Phase 1 of the Santa Ana River Trunk Sewer Replacement Project, City of Riverside and Unincorporated Riverside County, California.	Outside
RI-10646	Sarah A. Williams and Carrie D. Wills	2018	Cultural Resource Records Search and Site Visit Results for Cellco Partnership and its Controlled Affiliates Doing Business as Verizon Wireless Candidate 'Phoenix', 555 Dewey Avenue, Riverside, Riverside County, California	Outside
RI-11030	David Brunzell	2021	Cultural Resources Assessment, The Raptor Industrial Park Project, City of Riverside, Riverside County, California	Outside



Section 1.2 Previously Recorded Cultural Resources

The EIC records indicate that twenty-one (21) cultural resources have been previously recorded within 0.5-miles of the proposed Project site, none of which are located within or are adjacent to the proposed Project site. The identified cultural resources include one (1) resource of unknown origin, two (2) prehistoric archaeological site, three (3) historic archaeological sites, two (2) multicomponent sites containing both prehistoric and historic components, two (2) prehistoric isolates, and eleven (11) built environment resources. Table 2, below, provides further details on all previously recorded cultural resources within the supplemental records search area.

Table 2. Previous Recorded Cultural Resources Within a 0.5-Mile Radius of the Proposed Project Site

Designation	Description	Recording Events	NRHP/CRHR Status	Approximate Proximity to Proposed Project Site
P-33-000325 (CA-RIV-000325)	Unknown: "groups of unspecified artifacts in river bottom"	1967 (F.J. & P.H. Johnston); 1971 (R.E. Reynolds)	Unknown	470 meters (1,542 ft.) northeast
P-33-001711 (CA-RIV-001711)	Prehistoric site: village site containing metates, manos, and bedrock mortars	1939 (Gerald Smith, San Bernardino County Museum); 1971 (A. Haenszel, San Bernardino County Museum)	Unknown	<100 meters (328 ft.) west
P-33-013254	Built Environment: commercial building	2003 (SWCA)	Unknown	800 meters (2,625 ft.) northwest
P-33-013255	Built Environment: single family property	2003 (SWCA)	Unknown	310 meters (1,017 ft.) northwest
P-33-013256	Built Environment: single family property	2003 (SWCA)	Unknown	285 meters (935 ft.) northwest
P-33-013257	Built Environment: barn	2003 (SWCA)	Unknown	415 meters (1,362 ft.) northwest
P-33-013258	Built Environment: single family property	2003 (SWCA)	Unknown	130 meters (427 ft.) north
P-33-013260	Built Environment: Martha McLean - Anza Narrows Park	2003 (SWCA)	Unknown	210 meters (689 ft.) northwest
P-33-013261	Built Environment: single family property	2003 (SWCA)	Unknown 100 meters (328 ft. northwes	
P-33-014890	Built Environment: single family property	2005 (Smallwood, Josh, CRM Tech)	Unknown	340 meters (1,115 ft.) east



Table 2. Previous Recorded Cultural Resources Within a 0.5-Mile Radius of the Proposed Project Site

Designation	Description	Recording Events	NRHP/CRHR Status	Approximate Proximity to Proposed Project Site
P-33-016848	Built Environment: Santa Ana River Trunk Sewer/Santa Ana River Outfall	2007 (Beedle, P., Applied EarthWorks, Inc.); 2011 (B. Loren-Webb, D. Ruzicka. Form L. Akyuz, ArchaeoPaleo Resource Management)	Determined to be not eligible	285 meters (935 ft.) north
P-33-016851	Built Environment: De Anza Trail monument	2007 (McLean, K. and C. Bouscaren, Applied EarthWorks, Inc.); 2013 (D. Ruzicka, L. Akyuz, ArchaeoPaleo Resource Management)	Determined to be not eligible	780 meters (2,559 ft.) northwest
P-33-017092 (CA-RIV-008897)	Multicomponent site: prehistoric component consists of a boulder with seven (7) milling slicks, historic component consists of refuse dating to late 19th century to mid-20th century	2008 (Underbrink, S., W. Sawyer, SWCA Environmental Consultants)	Unknown	470 meters (1,542 ft.) southwest
P-33-017093	Historic site: historic refuse possibly dating to earth 20th century, pepper trees, and bedrock capped with concrete	2008 (Underbrink, S., W. Sawyer, SWCA Environmental Consultants)	Unknown	470 meters (1,542 ft.) southwest
P-33-017094 (CA-RIV-008898)	Multicomponent site: prehistoric component consists of a boulder with one (1) milling slick, historic component consists of refuse dating to late 19th century to mid-20th century and pepper trees	2008 (Underbrink, S., W. Sawyer, SWCA Environmental Consultants)	Unknown	495 meters (1,591 ft.) southwest
P-33-017095 (CA-RIV-008899)	Prehistoric site: four (4) milling slicks on three (3) boulders	2008 (Underbrink, S., Sawyer, W., SWCA Environmental Consultants)	Unknown	440 meters (1,444 ft.) southwest
P-33-017096	Built Environment: water tank	2008 (Underbrink, S., Sawyer, W., SWCA Environmental Consultants)	Unknown	365 meters (1,198 ft.) southwest
P-33-017097 Historic site: linear concrete feature, concrete standpipe, small concrete trough, palm tree stumps, a small concrete slab, and pepper trees		2008 (Underbrink, S., Sawyer, W., SWCA Environmental Consultants)	Unknown	285 meters (935 ft.) southwest
P-33-017330 Prehistoric isolate: two fragmented metates		2007 (Porter, Robert, CRM Tech)	Unknown	755 meters (2,477 ft.) northwest



Table 2. Previous Recorded Cultural Resources Within a 0.5-Mile Radius of the Proposed Project Site

Designation	Description	Recording Events	NRHP/CRHR Status	Approximate Proximity to Proposed Project Site	
P-33-017331 (CA-RIV-009014)	Historic site: trash pit	2007 (Porter, Robert, CRM Tech)	Unknown	210 meters (689 ft.) north	
P-33-017332 Prehistoric isolate: an intact mano and a metate fragment		2007 (Bodmer, Clarence, CRM Tech)	Unknown	235 meters (771 ft.) northwest	

Section 2. Pedestrian Survey

Since the proposed offsite improvements exist entirely within a developed area and no exposed soils were present to observe, no supplemental pedestrian survey was conducted.

Section 3. Discussion of Potential Impacts

A CHRIS database records search, Native American Heritage Commission (NAHC) Sacred Lands File (SLF) search, background research, including a review of a geotechnical report, and an archaeological pedestrian survey of the proposed Project site (no survey of the offsite improvement locations was conducted due to the entirely developed nature of the areas) were conducted as part of an archaeological resources assessment for this Project. No archaeological or tribal cultural resources were identified within the offsite improvement locations as a result of these efforts.

However, the potential for intact cultural deposits to exist within native soils (encountered from 2 feet below ground surface in some areas) to the depths of proposed ground disturbance (approximately 5 feet below ground surface) is considered moderate. The Project site is within a geographical region known for supporting Native American occupation. The Project site is within the vicinity of two unnamed Native American villages and transportation routes as mapped on the 1938 Kirkman Harriman map. Additionally, the Project site is within the Santa Ana River watershed, an area that would provide sustainable resources for habitation. Development of the Project site may have buried unknown cultural resources associated with Native American use and/or historic-period agricultural or residential properties. Native soils underlying the artificial fill consist of alluvial deposits from the terminal Pleistocene. These soils are considered contemporaneous with human use, and therefore retain the potential to preserve cultural material in context.

Previous and proposed ground disturbances were considered in light of the potential for yet unknown archaeological resources and human remains to be encountered leading to a determination that there is a potential for an inadvertent discovery of unknown archaeological resources and human remains to occur during Project implementation. The archaeological mitigation measures recommended in the Cultural Resources Technical Report 5261 Arlington Avenue, Riverside, California (McDaniel McDevitt 2023) would ensure the proper treatment of any archaeological resources and human remains encountered during ground disturbing activities. With the proper implementation of the prescribed measures, the potential impact to archaeological resources is considered to be less then significant. Therefore, impacts to archaeological resources would be less than significant with mitigation.



Section 3. Management Recommendations

Management recommendations, related to archaeological resources, intended to mitigate possible impacts to cultural resources potentially resulting from proposed Project implementation are consistent with those provided in the *Cultural Resources Technical Report 5261 Arlington Avenue, Riverside, California* (McDaniel McDevitt et al. 2023). These measures include retainment of a qualified archaeological principal investigator to develop a Cultural Resource Monitoring and Inadvertent Discovery Plan; preparation of a Worker Environmental Awareness Program (WEAP) and presentation of the associated training to construction personnel; archaeological or Native American monitoring; and implementation of an inadvertent discovery clause. Please refer to Section 9.3 Management Recommendations of the 2023 report for a full accounting of these measures.

Please do not hesitate to contact me at hmcdevitt@dudek.com regarding any questions or concerns pertaining to this Supplemental Cultural Memo to the Cultural Resources Technical Report composed in support of the 5261 Arlington Avenue.

Very Respectfully,

Heather McDaniel McDevitt, RPA

Wearder Son Daniel M. Divots

Dudek Archaeological Principal Investigator

Referenced Documents

McDaniel McDevitt, Heather, Adrian Gusick, Caitlin Greeley, Claire Cancilla, and Sarah Corder. 2023. *Cultural Resources Technical Report 5261 Arlington Avenue, Riverside, California*. Prepared for Riverside Property Owner LLC.



AO

Adaptive Reuse Study



Riverside Property Owner, LLC 12435 Park Potomac Ave. Suite 200 Potomac, MD 20854

Subject: Building Riverside Adaptive Reuse Study

Multi-Family Residential Studies

Option 1:

Proposed Program:

- Maintain all existing walls of building.
- o Remove existing building roof.
- Fill existing basement and pour new slab.
- o Proposed 20ft wide x 100ft long units with a central corridor
- Height of proposed addition: 2- stories
- Total number of proposed units: +/- 44 units

Disqualifying Factors:

- 20ft wide x 100ft long units is an extremely inefficient use of space and is not conducive to residential living.
- Lack of natural daylight (100ft deep units). See Section 1204 of California Building Code (CBC) included herein.
- Lack of adequate ventilation. See Section 1202 of California Building Code (CBC) included herein.
 - Proposed unit plans: 20ft x100ft = 2000sf/unit
 - Since the units are 100ft deep, they will all have adjoining spaces.
 - 2000sf/unit x 0.08 = 160sf of operable windows per unit

The lack of ventilation will have a significant impact on the structural integrity of the existing building as 22 penetrations will be required all along the perimeter walls. CBC will require each penetration to have a minimum area of 160 sf. each.

* For structural analysis, see enclosed letter from Innova Structural Design Group



Option 2:

Proposed Program:

- Maintain all existing walls of building.
- Remove building roof.
- o Fill existing basement and pour new slab.
- o Proposed 24ftx30ft (1 Bdrm units) and 36ftx30ft (2 bdrm units) with a central corridor
- Height of proposed addition: 2- stories
- Total number of proposed units: +/- 140 units

Disqualifying Factors:

- Lack of adequate ventilation. See Section 1202 of California Building Code (CBC) included herein.
 - Proposed unit plans:
 - 24ft x30ft = 720 sf/unit
 - 36ft x 30ft = 1,080 sf/unit
 - Required ventilation:
 - 720 sf x 0.04 = 28.8 sf
 - 1,080 sf/unit x 0.04 = 43.2 sf

The lack of ventilation will have a significant impact on the structural integrity of the existing building as 70 penetrations will be required all along the perimeter walls.

Option 3:

Proposed Program:

- Maintain only North and South walls of existing building.
- Remove building roof.
- o Fill existing basement and pour new slab.
- Proposed (4) 2 story buildings.
 - Walkways propose open to the sky walkways along the existing North and South walls.
 - Unit plans: 24ftx30ft (1 Bdrm units) and 36ftx30ft (2 bdrm units) with a central corridor
- Height of proposed buildings: 2- stories
- o Total number of proposed units: +/-128 units

Disqualifying Factors:

 Only 2 walls of the existing building can be maintained. This option does not meet the goals of adaptive reuse.

^{*} For structural analysis, see enclosed letter from Innova Structural Design Group

^{*}For structural analysis, see enclosed letter from Innova Structural Design Group



Option 4:

Proposed Program:

- Maintain only South and West walls of existing building
- o Remove building roof
- Proposed (4) 2 story buildings
 - Walkways will be proposed along the South and East walls.
 - Unit plans: 24ftx30ft (1 Bdrm units) and 36ftx30ft (2 bdrm units) with a central corridor
- Height of proposed addition: 2- stories
- Total number of proposed units: +/-112 units

Disqualifying Factors:

 Only 2 walls of the existing building can be maintained. This option does not meet the goals of adaptive reuse.

Self-Storage Conversion Option

Proposed Program:

- Maintain existing building.
- Construct storage units within existing footprint.

Disqualifying Factors:

- The existing building is 178,426 sf., which is significantly larger than the average selfstorage facility (approximately 50,000 sf.).
- A viable self-storage tenant would require multiple units that access directly to the exterior. This would require adding numerous exterior doors and cutting openings in the building.

Thanks,

ARCHITECT

Architects Orange, LLP dba AO

By: RC Alley
Title: Managing Partner
Date: July 13, 2023

^{*}For structural analysis, see enclosed letter from Innova Structural Design Group

^{*}For structural analysis, see enclosed letter from Innova Structural Design Group



California Building Code References:

1204.1 General. Every space intended for human occupancy shall be provided with natural light by means of exterior glazed openings in accordance with Section 1204.2 or shall be provided with artificial light in accordance with Section 1204.3. Exterior glazed openings shall open directly onto a public way or onto a yard or court in accordance with Section 1205.

[HCD 1] Glazed openings may open into a passive solar energy collector provided the area of exterior glazed openings in the passive solar energy collector is increased to compensate for the area required by the interior space.

1204.2 Natural light. The minimum net glazed area shall be pnot less than 8 percent of the floor area of the room served.

1204.2.1 Adjoining spaces. For the purpose of natural lighting, any room is permitted to be considered as a portion of an adjoining room where one-half of the area of the common wall is open and unobstructed and provides an opening of not less than one-tenth of the floor area of the interior room or 25 square feet (2.32 m²), whichever is greater.

Exception: Openings required for natural light shall be permitted to open into a sunroom with thermal isolation

1202.5 Natural ventilation. Natural ventilation of an occupied space shall be through windows, doors, louvers or other openings to the outdoors. The operating mechanism for such openings shall be provided with ready access so that the openings are madily controllable by the building occupants.

1202.5.1 Ventilation area required. The openable area of the openings to the outdoors shall be not less than 4 percent of the floor area being ventilated.

1202.5.1.1 Adjoining spaces. Where rooms and spaces without openings to the outdoors are ventilated through an adjoining room, the opening to the adjoining room shall be unobstructed and shall have an area of not less than 8 percent of the floor area of the interior room or space, but not less than 25 square feet (2.3 m²). The openable area of the openings to the outdoors shall be based on the total floor area being ventilated.

Exception: Exterior openings required for ventilation shall be allowed to open into a sunroom with thermal isolation or a patio cover provided that the openable area between the sunroom addition or patio cover and the interior room shall have an area of not less than 8 percent of the floor area of the interior room or space, but not less than 20 square feet (1.86 m²). The openable area of the openings to the outdoors shall be based on the total floor area being ventilated.



Date: July 6, 2023

Re: Sears Riverside Retail Store Adaptive Re-Use - Structural Review

Our File#: 23901(D)

VIA EMAIL: jivory@foulgerpratt.com

Jim Ivory Riverside Property Owner, LLC 12435 Park Potomac Ave., Ste 200 Potomac, MD 20854

Dear Jim,

Our office was requested to review the structural viability and issues with regards to the various adaptive reuse options for the abandoned existing Sears Riverside retail store building located at 5261 Arlington Avenue, Riverside, Ca. We are in receipt of existing building architectural and structural plans for the building. Based on the plans the project was constructed sometime during 1963-64.

Our office performed a brief on site visual observation of the closed and abandoned retail building on May 30th 2023. The building basement and superstructure and mechanical mezzanine was observed. Evidence of building systems being removed/stolen was rampant throughout the building. Visually the structural elements of the building did not show signs of severe deterioration or cracking.

Existing building is a 1963-4 era Sears retail building consists of a two story retail building with the following:

- 1. Approximately 200,000 sq. ft. building consisting of one level at grade with mechanical mezzanine level over one subterranean basement level with loading dock access ramp.
- 2. Grade Level slab is a 3000 psi 8-3/4" thick concrete flat slab with 9'-0" square 4-1/2" thick drop panels supported by concrete columns at 26'-0" o.c. on conventional spread footings.
- 3. Roof height varies from 23'-0" to 36'-0" in height and is a steel joist and tapered girder roof system supported with steel columns at 26'-0" o.c.
- 4. Exterior walls are 9" thick brick masonry walls with mild reinforcing.
- 5. Current building design loads are estimated to be retail loading of 100 psf Live Load based on the age of the building.
- 6. All rebar is 40 ksi steel.

Due to the age of the structure the following structural requirements would need to be satisfied to comply with current building code(s) or residential adapative re-use building options:

- 1. Residential Adaptive Re-use Options Loads
 - a. Dead Loads Per CBC Section 16 new residential building loading would add a min additional 70-100 psf of dead load to the existing building grade level slab structure.
 - b. Live Loads Per CBC Section 16 new residential building loading would require a min. of 100 psf of live load. It is assumed that the existing building grade level slab was designed for 100 psf live load.
 - c. Per CBC and ASCE 7-16 Section 12 the new building seismic requirements would require all exterior walls to be reinforced with new walls and would require existing grade level slab to withstand seismic transfer forces for new portions of structure added.
- 2. Storage Adaptive Re-use Options Loads
 - a. Dead Loads Per CBC Section 16 new residential building loading would add a min additional 35 psf of dead load per level to the existing building grade level slab structure.

July 6, 2023

- b. Live Loads Per CBC Section 16 storage building loading would require a min. of 250 psf of live load per level. It is assumed that the existing building grade level slab was designed for 100 psf live load.
- 3. Per CBC and ASCE 7-16 Section 12 the new building seismic requirements would require all exterior walls to be reinforced with new walls and would require existing grade level slab to withstand seismic transfer forces for new portions of structure added.
- 4. Given the above two requirements the existing structure would not be conducive to be re-utilized in its current condition. The retro-fitting would lead to essentially tearing down the existing structure and re-building it.
- 5. See the detail discussion of the structural issues for each option below.

Architectural Residential Option 1: Adaptive residential re-use of existing super structure on grade with all exterior walls of existing building to remain with removal of roof to provide +/- 44 units

Structural Issues:

- This approach calls for the entire basement level slab to be removed and filled back with dirt.
 Given that the exterior walls will be supported by basement foundations and new supports will be supported on grade this may introduce differential settlement issues between the new building supports existing building wall supports. This would not be structurally acceptable.
- 2. This approach calls for removal and replacement of roof which would most likely result in damage to existing walls due to movement that would occur during demolition of the roof.
- 3. The existing exterior walls of the building would not be of much use for seismic loads imposed on structure by current code requirements and especially due to removal of the wall in the areas of required additional required architectural openings.
- 4. For seismic requirements the existing exterior walls would need to be reinforced with new walls inside of existing exterior walls and associated vertical elements from these walls would need to be transferred down to the lowest foundation level with new foundations.

Ultimately, the practicality, complexity, and cost of construction would deem the viability of this option unlikely especially due to the fact that the final product would not satisfy the desired adaptive re-use requirements the new structure would not resemble the Sears retail store building due to all of the changes required for new use.

Architectural Residential Option 2: All exterior walls of building to remain with removal of roof to provide +/- 140 units

Structural Issues:

1. The structural issues for this option would be the similar to Option 1.

Architectural Residential Option 3: Only North and South exterior walls of building to remain with removal of roof to provide +/- 128 units

Structural Issues:

1. The structural issues for this option would be similar to Option 1.

Architectural Residential Option 4: Only South and West exterior walls of building to remain with removal of roof to provide +/- 112 units

Structural Issues:

1. The structural issues for this options would be similar to Option 1.

Architectural Self-Storage Option:

Structural Issues:

1. Loading

- a. Storage would require Live Load of 250psf by building code. This loading is 2.5 times the current allowable loading for the existing structure for a one story storage structure. If multiple levels are desired, utilizing the existing structurally would be prohibitive.
- b. The existing ground level building slab would need to be reinforced and upgraded significantly as the loading parameters will increase substantially. This may require the addition of an entirely new slab.
- c. Additional supports in the basement would need to be added and foundations would need to be added and existing foundations would need to be upgraded.

2. Exterior walls

- a. The existing exterior walls of the building would not be of much use for seismic loads imposed on structure by current code requirements and especially due to removal of the wall for creation of additional openings for storage access.
- b. For seismic requirements the existing exterior walls would need to be reinforced with new walls inside of existing exterior walls and associated vertical elements from these walls would need to be transferred down to the lowest foundation level with new foundations.

Please note that our review of this structure was confined to a general review of the building and review of the limited information regarding the architectural options presented above provided to our office and was not intended to be an in-depth study or analysis of the existing structures capacities/capabilities relative to the current building code and each of the architectural options presented. In addition, we were not requested to nor have we performed any calculations or analysis of the project. Please note that this existing building review was conducted with generally acceptable professional standards that exist at the present time in the industry. No warranty written or otherwise is expressed herein.

We thank you for considering us to be of service to you. Please let us know if you require any further assistance or clarifications.

Thanking you,

With Regards,

Innova Structural Design Group, Inc.

Manish Mehta, PE Principal

Cc: 21903.D - Job file

INNOVA

Structural Review



Date: July 6, 2023

Re: Sears Riverside Retail Store Adaptive Re-Use - Structural Review

Our File#: 23901(D)

VIA EMAIL: jivory@foulgerpratt.com

Jim Ivory Riverside Property Owner, LLC 12435 Park Potomac Ave., Ste 200 Potomac, MD 20854

Dear Jim,

Our office was requested to review the structural viability and issues with regards to the various adaptive reuse options for the abandoned existing Sears Riverside retail store building located at 5261 Arlington Avenue, Riverside, Ca. We are in receipt of existing building architectural and structural plans for the building. Based on the plans the project was constructed sometime during 1963-64.

Our office performed a brief on site visual observation of the closed and abandoned retail building on May 30th 2023. The building basement and superstructure and mechanical mezzanine was observed. Evidence of building systems being removed/stolen was rampant throughout the building. Visually the structural elements of the building did not show signs of severe deterioration or cracking.

Existing building is a 1963-4 era Sears retail building consists of a two story retail building with the following:

- 1. Approximately 200,000 sq. ft. building consisting of one level at grade with mechanical mezzanine level over one subterranean basement level with loading dock access ramp.
- 2. Grade Level slab is a 3000 psi 8-3/4" thick concrete flat slab with 9'-0" square 4-1/2" thick drop panels supported by concrete columns at 26'-0" o.c. on conventional spread footings.
- 3. Roof height varies from 23'-0" to 36'-0" in height and is a steel joist and tapered girder roof system supported with steel columns at 26'-0" o.c.
- 4. Exterior walls are 9" thick brick masonry walls with mild reinforcing.
- 5. Current building design loads are estimated to be retail loading of 100 psf Live Load based on the age of the building.
- 6. All rebar is 40 ksi steel.

Due to the age of the structure the following structural requirements would need to be satisfied to comply with current building code(s) or residential adapative re-use building options:

- 1. Residential Adaptive Re-use Options Loads
 - a. Dead Loads Per CBC Section 16 new residential building loading would add a min additional 70-100 psf of dead load to the existing building grade level slab structure.
 - b. Live Loads Per CBC Section 16 new residential building loading would require a min. of 100 psf of live load. It is assumed that the existing building grade level slab was designed for 100 psf live load.
 - c. Per CBC and ASCE 7-16 Section 12 the new building seismic requirements would require all exterior walls to be reinforced with new walls and would require existing grade level slab to withstand seismic transfer forces for new portions of structure added.
- 2. Storage Adaptive Re-use Options Loads
 - a. Dead Loads Per CBC Section 16 new residential building loading would add a min additional 35 psf of dead load per level to the existing building grade level slab structure.

July 6, 2023

- b. Live Loads Per CBC Section 16 storage building loading would require a min. of 250 psf of live load per level. It is assumed that the existing building grade level slab was designed for 100 psf live load.
- 3. Per CBC and ASCE 7-16 Section 12 the new building seismic requirements would require all exterior walls to be reinforced with new walls and would require existing grade level slab to withstand seismic transfer forces for new portions of structure added.
- 4. Given the above two requirements the existing structure would not be conducive to be re-utilized in its current condition. The retro-fitting would lead to essentially tearing down the existing structure and re-building it.
- 5. See the detail discussion of the structural issues for each option below.

Architectural Residential Option 1: Adaptive residential re-use of existing super structure on grade with all exterior walls of existing building to remain with removal of roof to provide +/- 44 units

Structural Issues:

- This approach calls for the entire basement level slab to be removed and filled back with dirt.
 Given that the exterior walls will be supported by basement foundations and new supports will be supported on grade this may introduce differential settlement issues between the new building supports existing building wall supports. This would not be structurally acceptable.
- 2. This approach calls for removal and replacement of roof which would most likely result in damage to existing walls due to movement that would occur during demolition of the roof.
- 3. The existing exterior walls of the building would not be of much use for seismic loads imposed on structure by current code requirements and especially due to removal of the wall in the areas of required additional required architectural openings.
- 4. For seismic requirements the existing exterior walls would need to be reinforced with new walls inside of existing exterior walls and associated vertical elements from these walls would need to be transferred down to the lowest foundation level with new foundations.

Ultimately, the practicality, complexity, and cost of construction would deem the viability of this option unlikely especially due to the fact that the final product would not satisfy the desired adaptive re-use requirements the new structure would not resemble the Sears retail store building due to all of the changes required for new use.

Architectural Residential Option 2: All exterior walls of building to remain with removal of roof to provide +/- 140 units

Structural Issues:

1. The structural issues for this option would be the similar to Option 1.

Architectural Residential Option 3: Only North and South exterior walls of building to remain with removal of roof to provide +/- 128 units

Structural Issues:

1. The structural issues for this option would be similar to Option 1.

Architectural Residential Option 4: Only South and West exterior walls of building to remain with removal of roof to provide +/- 112 units

Structural Issues:

1. The structural issues for this options would be similar to Option 1.

Architectural Self-Storage Option:

Structural Issues:

1. Loading

- a. Storage would require Live Load of 250psf by building code. This loading is 2.5 times the current allowable loading for the existing structure for a one story storage structure. If multiple levels are desired, utilizing the existing structurally would be prohibitive.
- b. The existing ground level building slab would need to be reinforced and upgraded significantly as the loading parameters will increase substantially. This may require the addition of an entirely new slab.
- c. Additional supports in the basement would need to be added and foundations would need to be added and existing foundations would need to be upgraded.

2. Exterior walls

- a. The existing exterior walls of the building would not be of much use for seismic loads imposed on structure by current code requirements and especially due to removal of the wall for creation of additional openings for storage access.
- b. For seismic requirements the existing exterior walls would need to be reinforced with new walls inside of existing exterior walls and associated vertical elements from these walls would need to be transferred down to the lowest foundation level with new foundations.

Please note that our review of this structure was confined to a general review of the building and review of the limited information regarding the architectural options presented above provided to our office and was not intended to be an in-depth study or analysis of the existing structures capacities/capabilities relative to the current building code and each of the architectural options presented. In addition, we were not requested to nor have we performed any calculations or analysis of the project. Please note that this existing building review was conducted with generally acceptable professional standards that exist at the present time in the industry. No warranty written or otherwise is expressed herein.

We thank you for considering us to be of service to you. Please let us know if you require any further assistance or clarifications.

Thanking you,

With Regards,

Innova Structural Design Group, Inc.

Manish Mehta, PE Principal

Cc: 21903.D - Job file



FEASIBILITY OF RE-TENANTING REPORT

FEASIBILITY OF RE-TENANTING THE FORMER SEARS BUILDING AT 5261 ARLINGTON AVE, RIVERSIDE, CA WITH RETAIL OR SELF STORAGE USES

BY TERRY BORTNICK,
PARTNER AT AXIOM RETAIL ADVISORS, INC
JANUARY 17, 2024







Feasibility of Re-Tenanting the Former Sears Building at 5261 Arlington Ave, Riverside, CA with Retail or Self Storage Uses

By Terry Bortnick, Partner at Axiom Retail Advisors, Inc

January 17, 2024

Executive Summary:

• The following analysis is to determine the feasibility of re-using the existing former Sears Building at 5261 Arlington Ave in Riverside, CA for retail and/or self-storage uses.

Introduction:

- Riverside Property Owner, LLC, a partnership between Foulger-Pratt and Seritage Growth Properties, is proposing to demolish the former Sears building that has stood since opening in 1964 at Arlington and Streeter Avenues in Riverside, CA. The partnership intends to develop a brand new and up to date mixed-use residential and retail project at the site.
- The purpose of this paper is to show that re-using the existing building for a retail and/or self-storage facility are not viable options.
- The paper shall provide data and research from reliable sources that support this conclusion.

2. Problem Statement:

- The existing Sears building was a purpose-built, full-service Sears Department Store that opened in 1964. This building was state of the art at the time, featuring a full basement with loading bays, freight elevator, a huge boiler and chiller systems that conditioned the entire 187K SF Sears building and a separate 13K SF auto center. The Sears total square footage was approximately 200K SF including both buildings. Because of the age of the building and way it was constructed, re-using the building for retail purposes is simply not a viable alternative. Along the same lines, a self-storage facility is not a viable alternative either.
- Seritage Growth Properties, a real estate investment trust (REIT), was formed to redevelop properties previously owned by Sears Holdings. It was created to unlock the real estate

value of certain Sears and Kmart stores. https://www.seritage.com/ Seritage has repurposed many former Sears buildings that were in regional malls and in one-of-a-kind infill locations throughout the country. They are experts in the re-purposing of Sears stores, and after extensive due diligence from its architectural, construction, legal and leasing teams, they have determined that this building is not suitable for a retrofit, and thus they brought in Foulger-Pratt as a partner to re-develop the site to its highest and best use, which is a mixed-use residential project. Foulger Pratt is a family owned, nationally recognized leader in residential development projects https://www.foulgerpratt.com/.

• There are two major reasons the existing building cannot be re-used for retail and/or self-storage: 1) A functionally obsolete building, and 2) limited demand from large retailers and self-storage operators due to the location of the property. We will use data and reports from reputable industry research firms that will show that the potential retail tenant pool for large, big-box retail is virtually non-existent for the site, and that there is no need for additional self-storage at the site.

4. Methodology:

 We have used many sources to provide data and research, including well-known reputable subscription based commercial real estate services including but not limited to CoStar, Regis/Sites USA, Placer.ai, Retail Lease Trac, and LoopNet, as well as articles published by leading industry publications and local news sources.

5. Findings Regarding Re-Using the Existing Building for Retail:

We used several methods for determining Big Box Retail demand for the existing Sears Building.

- 1) Retail Lease Trac: https://rltrac.com/; We used this retailer database to search for tenants that need 100,000 sq.ft to 200,000 square feet, in a multitude of retail categories. (Please see Exhibit A, Figure 1, 2 & 3). The database produced a list of 43 possible matches. (Exhibit A, Figure 4). As the notes show, the types of building and targeted locations sought after by these retailers do not match the Sears building. Many of the tenants require their specific prototype to be built as opposed to reusing a vacant building (note, in extremely dense urban locations or certain highincome areas with very limited land, exceptions may be made, e.g. New York City, Downtown Chicago, Newport Beach, CA, etc.). Exhibit A, Figures 5, 6 & 7 show some examples of the specific site criteria for retail tenants.
- 2) **Regis/Sites USA:** https://sitesusa.com/ We used this demographic and mapping database to plot the locations of large, big box retail and entertainment tenants to show their current locations in relation to the Sears building. The maps show that

- many of these retailers are already located nearby in the top retail hubs in the Riverside area. (Please see Exhibit B, Figures 1,2,3,4 & 5)
- 3) Placer.ai. https://www.placer.ai/. Placer.ai provides Location Intelligence that is obtained by integrating and analyzing a wide variety of geospatial datasets. We identified the three busiest retail hubs in the Riverside market: 1. Tyler & Magnolia, home to The Galleria at Tyler and a multitude of national retailers; 2. Central & Magnolia, home to Riverside Plaza; 3. Day St & US Hwy 60, home to the Moreno Valley Mall and a multitude of national retailers. We then plotted these 3 regional retail hubs and compared them to the intersection of Arlington & Streeter in Riverside, home to the former Sears Building. (Please See Exhibit C). As detailed in this report, Galeria at Tyler has approximately 9.4 million annual visits, Riverside Plaza has approximately 7.8 million annual visits, and the Moreno Valley Mall has approximately 4 million annual visits. The intersection of Arlington & Streeter has approximately 29 thousand annual visits. Major retailers want to be clustered around other retailers in areas that attract large numbers of visitors, and the Sears building location simply does not attract many visitors.

4) Local newspaper articles.

- A. An article from The San Bernardino Sun published on February 7, 2022, details the closing of all former Sears and Kmart stores in the Inland Empire, and the fate of many of these old buildings. Many have remained vacant for years, primarily because of locations not conducive to retail and/or functionally obsolete buildings. (Please see Exhibit D, Figure 1)
- B. An article from the Inland Valley Daily Bulletin dated August 11, 2020, details the permanent closing of Nordstrom department stores in Riverside and Montclair (Please see Exhibit D, Figure 2). Also, the San Bernardino Sun published an article on May 15, 2020, about the Nordstrom store closing in Riverside. (Please see Exhibit D, Figure 3). In 2022, Nordstrom sold the Riverside building at 3601 Galleria at Tyler to Furniture City. According to CoStar, this building is much newer and is part of the enclosed regional mall (Please see Exhibit D, Figure 4).

6. Findings Regarding Re-Using the Existing Building for Self-Storage:

We also researched demand for additional self-storage facilities in Riverside and for the Sears building specifically.

- 1) Storage Café: https://www.storagecafe.com/ Storage Café is an extensive database of over 27,000 storage facilities across the United States. According to Storage Café, there are 12 existing large self-storage facilities within approximately 2 miles of the former Sears Building. (Please see Exhibit E, Figures 1 and 2)
- 2) **Regis/Sites USA:** We ran a demographic report for a 5-mile radius of the former Sears building to determine the current population, historical population growth from 2010-2020, historical population growth from 2020-2023, and projected population growth from 2023-

- 2028. The report shows that the annual population growth rate has been only 0.4% per year and is projected to grow approximately 0.6% per year in the next 5 years. (Please see Exhibit E, Figure 3). Additionally, this 5-mile radius demographic report also broke down the percentage of owner-occupied vs renter occupied housing units. Owner-occupied units are approximately 63.7% and renter-occupied units are approximately 36.3% (Please see Exhibit E, Figure 4).
- 3) Inside Self Storage (ISS): https://www.insideselfstorage.com/; An article from Inside Self Storage dated December 2, 2023 discusses the challenges for multi-story building self-storage conversion projects. (Please see Exhibit E, Figure 5).
- 4) **Structural Engineer:** The owner of the Sears Building, Riverside Property Owner, LLC, commissioned a structural engineer to survey the building, and the structural engineer determined that the original suspended deck from 1963 would have to be rebuilt. Seismic and live loads for storage facilities under today's code are 2.5X stronger than they were in 1963.

6. Analysis and Conclusion:

Re-Tenanting of the existing building by Retail Tenant(s):

Based upon the following factors, our conclusion is that the existing Sears building is **not** a viable candidate to be re-tenanted by retail tenants:

- 1. Since these buildings were built sixty years ago, nearly all major building systems need to be replaced since they've reached the end of their useful life.
- 2. Since these buildings were built sixty years ago, asbestos is common and needs to be removed.
- 3. Demising this building that was designed for a single owner-user into multiple smaller rental suites that provide the basic shells and floorplates for modern, creditworthy tenants is not possible. Creating individual storefronts would require cutting up the concrete tilt up façade, which we understand is structurally infeasible. This building also has nearly 50% of its total floor area in the form of a subterranean basement which is not a desirable space for the vast majority of retailers to whom this property would be marketed.
- 4. The building was a purpose-built, full-service Sears Building that came online in 1963. This building was state of the art at the time, featuring a full basement with loading bays, freight elevator, a huge boiler and chiller systems that conditioned the entire 187K SF Sears building and a separate 13K SF auto center. **But now, the building is functionally obsolete** and not conducive to the needs of prospective retail tenants, all of whom are smaller than Sears, for which the building was designed for. Shopping centers featuring multiple retailers are typically set up to accommodate individual metering of utilities serving the demised spaces, allowing each space to customize their HVAC, electrical, and plumbing systems to their individual needs. Restaurants, gyms and clothing retailers all have very different mechanical, plumbing, and electrical demands.

- 5. Credit worthy retail and/or entertainment tenants that require 100,000 to 200,000 square feet would not locate here because of one or several of the following factors:
 - A. They are already in the market,
 - B. They are not expanding into California,
 - C. They are seeking regional locations as opposed to "neighborhood" locations,
 - D. They require their prototype building which can only be achieved by demolition of the existing building.

• Re-Tenanting of the existing building for self-storage:

Based upon the following factors, our conclusion is that the existing Sears building is **not** a viable candidate to be re-tenanted by self-storage operators:

- 1. There are already sufficient self-storage facilities in the market.
- 2. The existing self-storage facilities in Riverside are all "horizontal", in suburban locations like Riverside, ministorage users much prefer horizontal storage lockers and garages rather than large multistory warehouse type buildings. The horizontal storage allows users to drive right up to their garage and unload directly from a truck. "Vertical" stacked storage facilities are generally more urban where land is expensive and users are willing to unload, ride the freight elevator, and then wheel their items down a series of corridors to their locker. These facilities are typically located in dense urban areas such as New York City, Downtown Chicago, Hollywood or other areas with extremely high density.
- 3. This part of Riverside has had very little population growth or decline, and the area has a large majority (63.7%) of the housing units are owner-occupied as opposed to renters. Renters move much more frequently, and thus have a higher need for storage units.

7. About the Author

Terry Bortnick, co-founder of Axiom Retail Advisors, Inc., is a respected shopping center executive and thought leader, with over 35 years of experience in development, leasing, asset management and consulting in the shopping center industry https://axiomra.com/. Terry has a long history in Riverside where he attended UC Riverside and graduated with a B.S. in Administrative Studies in 1985. Terry began his career in commercial real estate career in Riverside, CA in 1987 with the Hanes Company as an investment sales broker. Terry was directly involved with the ground up development, leasing and management of a retail center at 5963 Arlington Avenue, just down the street from the Sears building. Over the years he has represented several million square feet of retail centers in the Inland Empire, and throughout California, the Pacific Northwest and Nevada. (Please see Exhibit F, Figures 1,2 and 3).

EXHIBITS



Exhibit A: Figure 1: Retail Lease Trac: Riverside - Large Tenant Categories

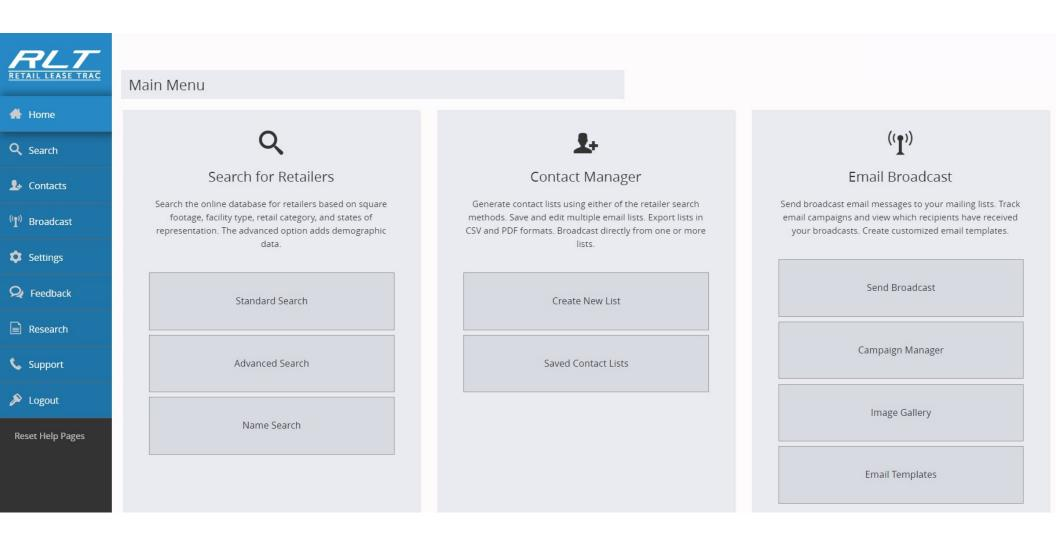


Exhibit A: Figure 2: Retail Lease Trac: Riverside - Large Tenant Categories

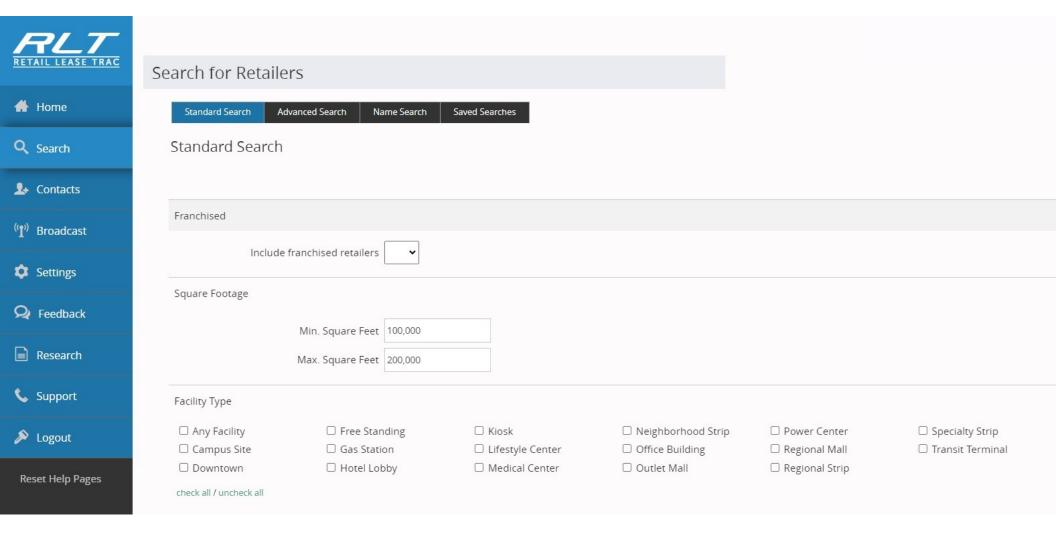


Exhibit A: Figure 3: Retail Lease Trac: Riverside - Large Tenant Categories

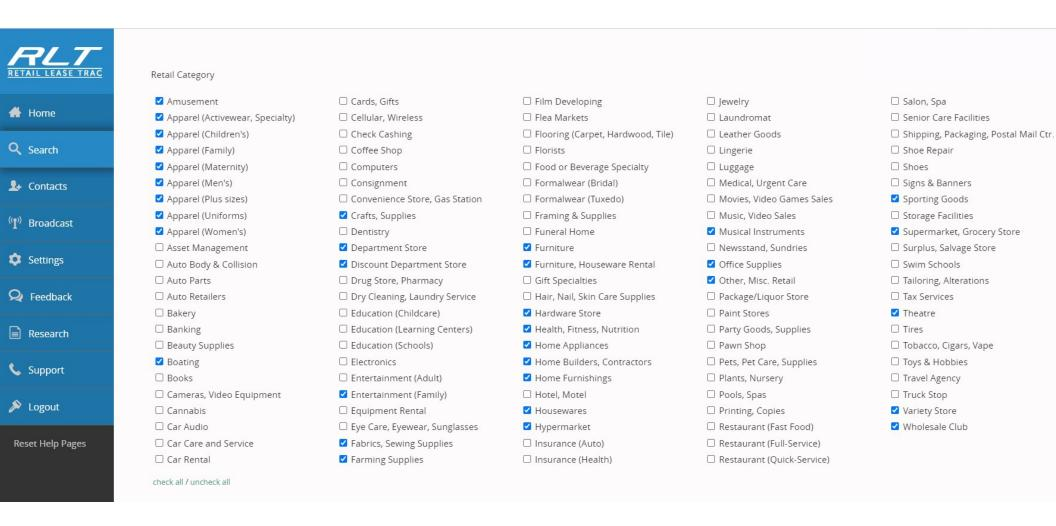


Exhibit A: Figure 4: Retail Lease Trac: Riverside - Large Tenant Categories

Retailer Name	Min. Sq. Ft.	Max. Sq. Ft.	Notes
Amazon	100,000	500,000	Warehouse Use
Andretti Indoor Karting & Games	100,000	120,000	Sears Building Not Suitable
At Home	100,000	120,000	Seeking Regional Locations
Bass Pro Shops Outdoor World	85,000	100,000	Prototype Only
BJ's Wholesale Club	85,000	125,000	Not In CA Market
Bloomingdale's	110,000	300,000	Need High End Demos
Camping World	85,000	119,000	Prototype Only
Costco Wholesale	50,000	100,000	Prototype Only
Crush Yard Pickleball Club & Restaurant	110,000	300,000	Need wide-open warehouse type floor plate
D-Bat	115,000	150,000	Need wide-open warehouse type floor plate
Dillard's	115,000	150,000	Not In CA Market
Flite Golf & Entertainment	115,000	150,000	Prototype Only
Halloween Express	160,000	160,000	Temporary Tenant
Home Depot	115,000	150,000	Prototype Only
Hudson's Bay	139,000	163,000	Not In CA Market
Interior Define	150,000	150,000	Seeking Regional Locations
Ipic Theaters	28,000	100,000	Prototype Only
JC Penney	150,000	200,000	Too Close-in Tyler Mall
Kmart	70,000	350,000	Obsolete
Krikorian Premiere Theatres	65,000	100,000	Prototype Only
Curacao	5,000	100,000	San Bernardino and Chino stores serve the Inland Empire;
Life Time	125,000	135,000	Need High End Demos
Living Spaces	130,000	135,000	Seeking Regional Locations
Lowe's	130,000	135,000	Prototype Only
Macy's	100,000	130,000	Too Close-in Tyler Mall
Meijer	100,000	135,000	Not In CA Market
Next Level Hockey	10,000	150,000	Sears Building Not Suitable
Nordstrom	50,000	150,000	Closed Riverside Store
Primark	84,000	104,000	Not In CA Market
Restaurant Depot	42,000	134,000	Location in Colton serves the I.E.
Round One Entertainment	93,000	168,000	Seeking Regional Locations
Sam's Club	80,000	100,000	Prototype Only
Sears	60,000	130,000	Obsolete
Sector Sixty6	120,000	143,000	Need wide-open warehouse type floor plate
Sports Basement	80,000	100,000	Seeking Regional Locations
Target	90,000	150,000	Prototype Only
Theisen's Home Farm Auto	90,000	150,000	Not In CA Market
TopGolf	90,000	150,000	Prototype Only
Wal-Mart	90,000	150,000	Prototype Only
Wayfair	100,000	130,000	Not In CA Market
Wegmans Food Market	160,000	160,000	Not In CA Market
Winco Foods	50,000	200,000	Prototype Only

Exhibit A: Figure 5: Costco Site Requirements

Details for (Costco Wholesale)

Company Information

Costco Wholesale Tel: (425) 313-8100 (Parent Company) Costco Wholesale Corporation Fax: (425) 313-8103

(DBA) Costco Wholesale Parent Company Website: https://costco.com

999 Lake Drive Retailer Website: https://costco.com

Issaquah WA 98027 Franchised: No
United States Publicly Traded: Yes

Contact Information

Mr. Mike Dobrota Tel: (714) 978-5020 (Title) Vice President, NorthWest Atlantic Cell: (949) 279-1408

9 Corporate Park Email: mdobrota@northwestatlantic.com

Suite 230 Web: https://northwestatlantic.com

Irvine CA 92606 United States

U.S. Comments: CA (Bay Area, Orange County, Inland Empire),

HI.

Retail Category

Wholesale Club

Facility Requirements

Current Number of Stores: 768 Min. Sq. Feet: 115,000

Desired Stores in 12 Months: 25 Max. Sq. Feet: 150,000

Desired Stores in 24 Months: 50 Desired Acres: 10

Expanding: Yes

Desired Facility Types: Free Standing, Power Center, Regional Mall, Regional

Strip

Desired Co-Tenants: High density business district.

Comments: Location to accommodate a 150000 square feet building with a 30 foot main drive isle. Parking of 300-350 spaces for Business Center and 750 spaces for Regular Costco, 5 spaces per 1000 square feet and a fueling station. Minimum 15 handicap parking spaces or 2% of total parking, whichever is greater. Land: 10-12 acres, for Business Center or 14-16 acres for regular Costco. Business Center requires 115,000 - 126,000 SF building and Standard Costco requires average of 150,000 SF building.

Exhibit A: Figure 5: Costco Site Requirements

Demographics

Mile Range of Demographic Data: 15.00 Miles

Minimum Population: 200,000 Average Household Income: \$80.00

Traffic Count: 50

Contact's Representation (United States)

California, Hawaii

Exhibit A: Figure 6: Home Depot Site Requirements

Details for (Home Depot)

Company Information

Home Depot Tel: (770) 433-8211 (Parent Company) The Home Depot, Inc. Fax: (770) 384-2356

(DBA) Home Depot

2455 Ferry Road

Atlanta GA 30339

United States

Parent Company Website: https://homedepot.com

Franchised: No

Publicly Traded: Yes

Comments: Toll Free: 800-430-3376.

Contact Information

Mr. Barry Simmons Tel: (678) 637-2140

(Title) Real Estate Manager Email: <u>barry_simmons@homedepot.com</u>

2455 Ferry Rd Web: https://homedepot.com

Atlanta GA 30339-4024

United States

U.S. Comments: AK, CA (Northern half), IA, ID, KS (Excludes Far Southeast tip), MN, MT, ND, NE, NV (Northern half), OR,

SD, UT, WA, WI, WY.

Alternate Contact

Kimberly Koenig Email: kimberly c koenig@homedepot.com

Retail Category

Hardware Store

Exhibit A: Figure 6: Home Depot Site Requirements

Facility Requirements

Current Number of Stores: 2,283 Min. Sq. Feet: 125,000 Desired Stores in 12 Months: 15 Max. Sq. Feet: 135,000

Desired Stores in 24 Months: 30 **Lease Duration:** 15 to 20 years

Expanding: Yes

Desired Facility Types: Downtown, Free Standing, Lifestyle Center, Neighborhood Strip, Power Center, Regional Strip,

Specialty Strip

Desired Co-Tenants: No conflicting tenants.

Comments: 11 - 14 acre pad purchase. Required: 500 parking spaces for 130,000 square foot stores. Prefers to own

property. Prefers to have outside garden area. Prefers 130,000 SF exclusively.

Demographics

Mile Range of Demographic Data: 10.00 Miles Customer Base: Median household income.

Minimum Population: 55,000

Traffic Count: 11,000

Contact's Representation (United States)

Alaska, California, Idaho, Iowa, Kansas, Minnesota, Montana, Nebraska, Nevada, North Dakota, Oregon, South Dakota, Utah, Washington, Wisconsin, Wyoming

Exhibit A: Figure 7: D-Bat Site Requirements

Details for (D-Bat)

Company Information

D-Bat

(Parent Company) D-Bat

(DBA) D-Bat 2101 Midway Rd Ste 300

Carrollton TX 75006

United States

Tel: (972) 398-1000

Parent Company Website: https://dbat.net

Retailer Website: https://dbat.net

Franchised: Yes
Publicly Traded: No

Contact Information

Mr. Eli Mahan

(Title) Director of Operations

2102 Midway Rd

Suite 300

Carrollton TX 75006

United States

Tel: (972) 398-1000

Cell: (469) 986-2407

Email: eli@dbat.net

Alt Email: eli@dbat.com

Web: https://dbat.net

U.S. Comments: All States. Prefers Industrial/Flex

space.

Retail Category

Sporting Goods

Facility Requirements

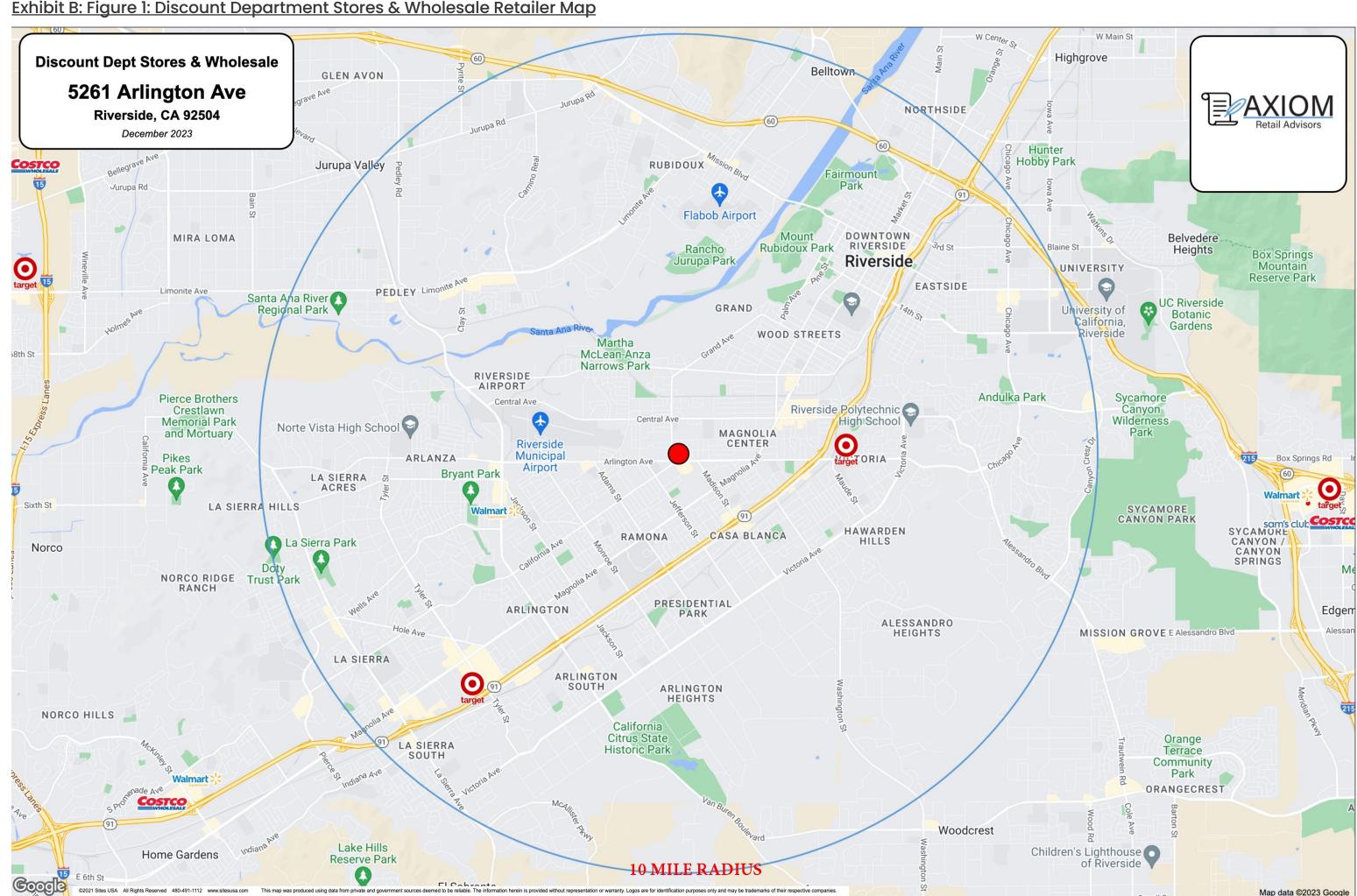
Current Number of Stores: 69 Min. Sq. Feet: 15,000 Expanding: Yes Max. Sq. Feet: 20,000

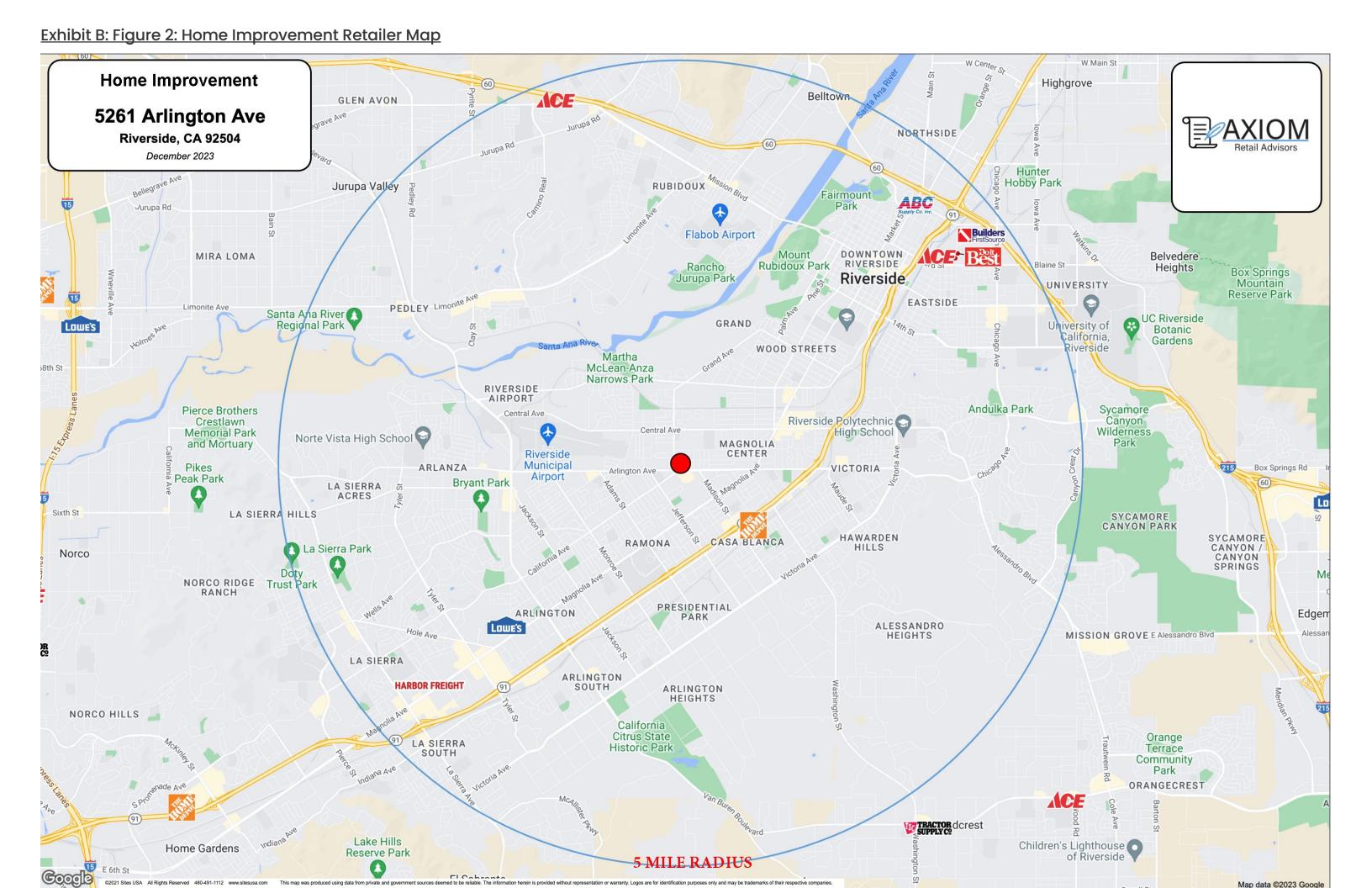
Desired Facility Types: Free Standing

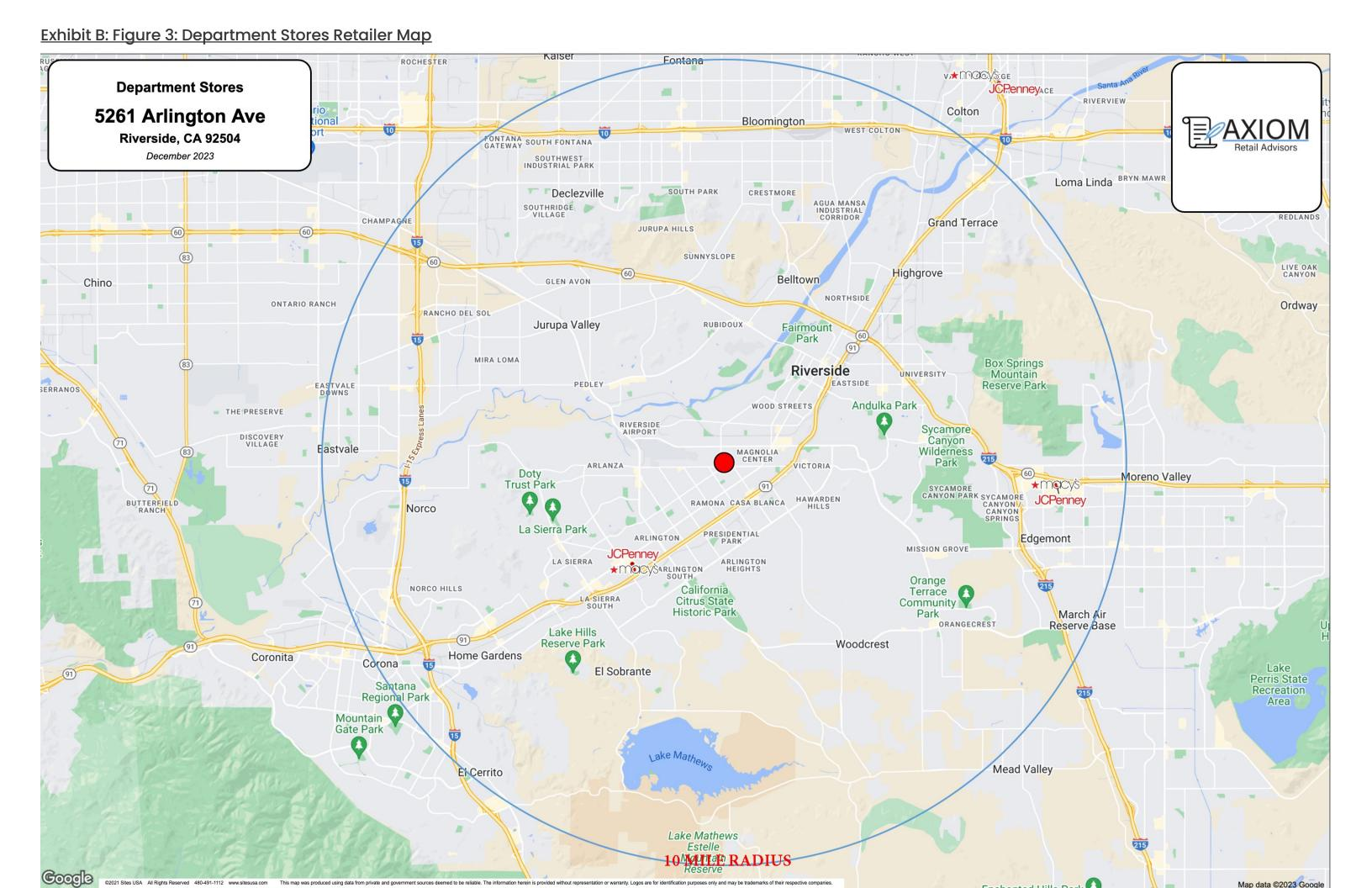
Comments: Retail and Flex properties 18 feet clear height Industrial/Flex

space

Exhibit B: Figure 1: Discount Department Stores & Wholesale Retailer Map







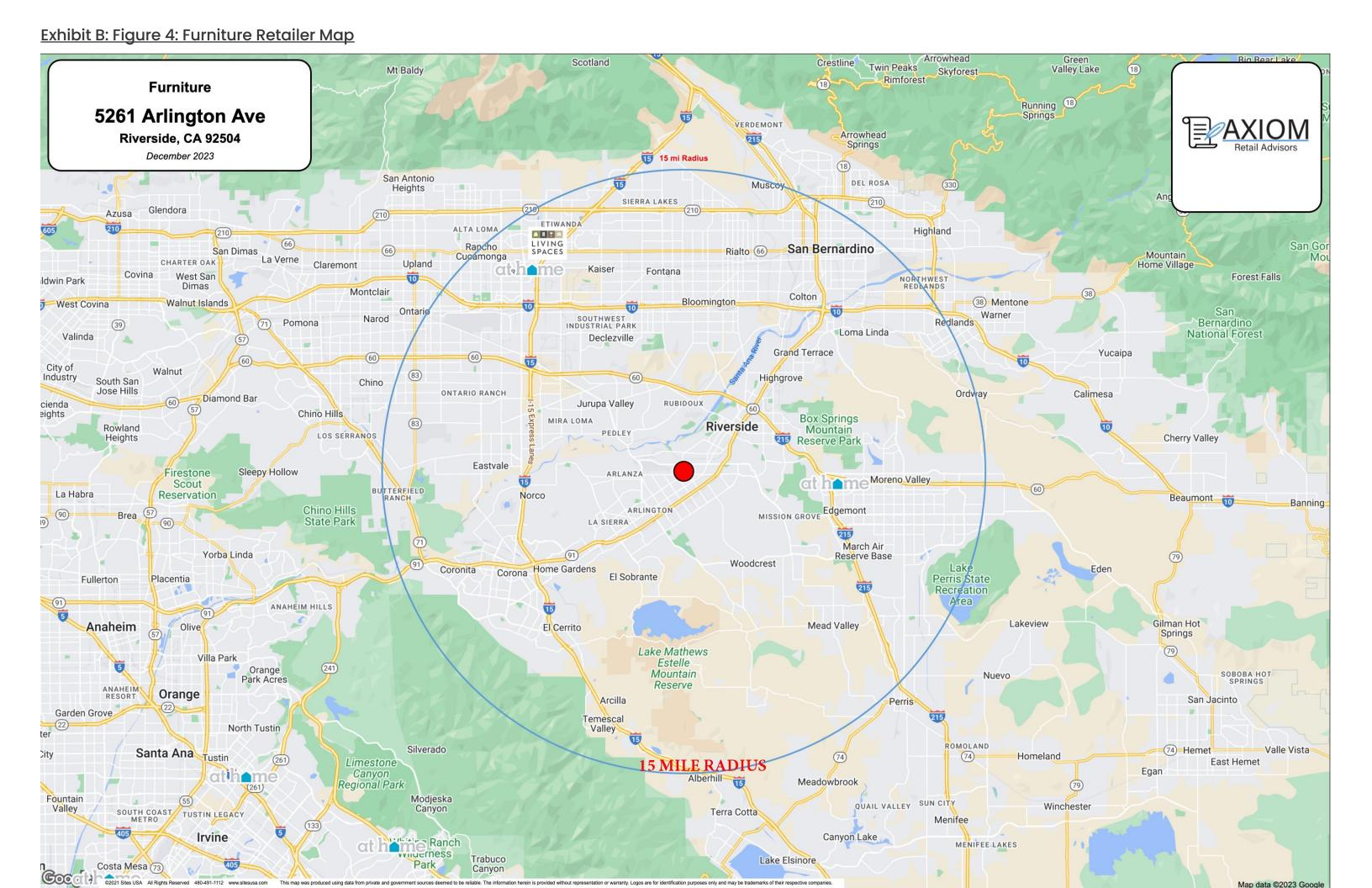


Exhibit B: Figure 5: Entertainment Retailer Map

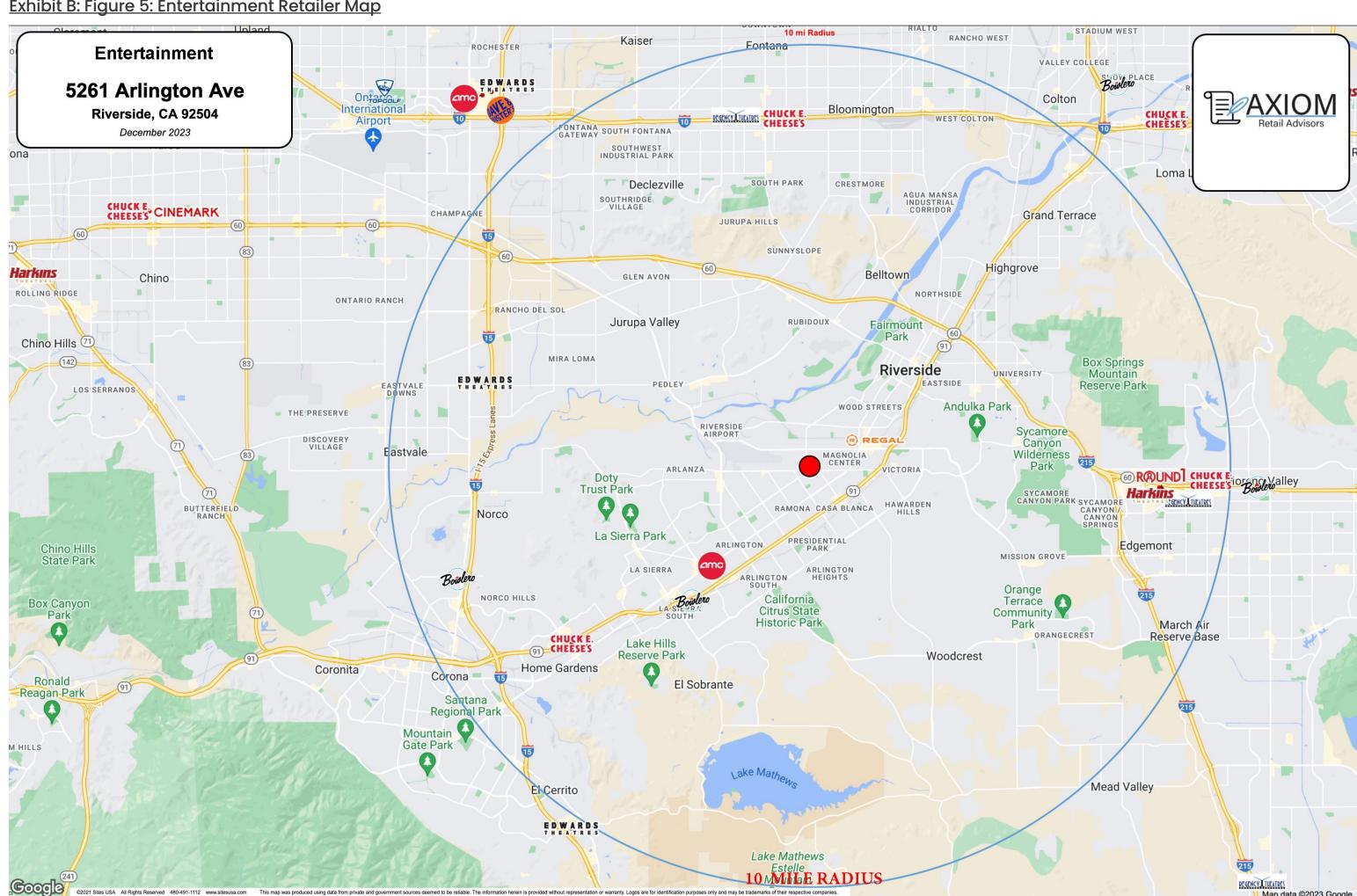


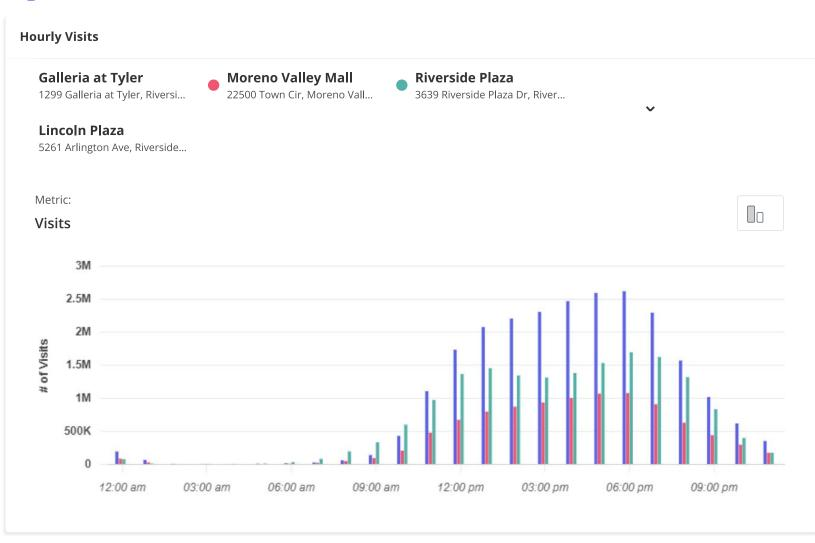
Exhibit C: Placer.ai Data



Galleria at Tyler 1299 Galleria at Tyler, Riversi	Moreno Valley Mall 22500 Town Cir, Moreno Vall	Riverside Plaza 3639 Riverside Plaza Dr, Riv	ver	
Lincoln Plaza 5261 Arlington Ave, Riverside				
Metric Name	Galleria at Tyler 1299 Galleria at Tyler	Moreno Valley 22500 Town Cir, Mor	Riverside Plaza 3639 Riverside Plaza	Lincoln Plaza 5261 Arlington Av
Visits	9.4M	4M	7.8M	29.7K
Visits / sq ft	9.19	3.65	16.45	N/A
Size - sq ft	1M (GLA)	1.1M (GLA)	475K (GLA)	N/A (GLA)
Visitors	2.1M	924.4K	1.4M	16.2K
Visit Frequency	4.43	4.31	5.52	1.83
Avg. Dwell Time	89 min	87 min	68 min	38 min
Panel Visits	270.2K	120K	210.6K	857
Visits YoY	-2.1%	-4.6%	+0.1%	-43.2%

Exhibit C: Placer.ai Data





LOCAL NEWS · News

What happened to Sears and Kmart buildings in the Inland Empire?

Most of these vestiges of a bygone era sit vacant, waiting for the right developer



Dick's Sporting Goods construction is underway at the Promenade Temecula in Temecula on Tuesday, Feb. 1, 2022. Dick's Sporting Goods is taking over the site of the old Sears building. (Photo by Watchara Phomicinda, The Press-Enterprise/SCNG)



By **BRIAN WHITEHEAD** | bwhitehead@scng.com | The Sun PUBLISHED: February 7, 2022 at 9:06 a.m. | UPDATED: February 9, 2022 at 2:11 p.m.



The Inland Center in downtown San Bernardino opened in 1966 with three anchor stores: The May Co., The Broadway and Sears.

The May Co. closed in 1993, replaced two years later by Gottschalks, which itself closed in 2009.

The Broadway was acquired in 1996 by Macy's, who used it as a Macy's until relocating to the mall's newly-built fourth anchor location, previously occupied by Robinsons-May, in 2006.

Sears, the last original anchor store standing, closed in 2020.

Transformco, the company that in 2019 bought the remaining assets of Sears Holdings Inc., shuttered several Sears and Kmart locations in San Bernardino and Riverside counties following the purchase, with other Inland sites closing just before the coronavirus pandemic.

Judi Penman, longtime president of the San Bernardino Area Chamber of Commerce, was one of countless parents over the years to purchase affordable uniform clothing for her child at Sears. Quality clothing, Craftsman tools and Kenmore appliances attracted customers from around the region, Penman said.

"Sears provided good quality for a medium-class family," she continued. "And they had a good reputation."

These large, mostly vacant Sears and Kmart buildings now represent a bygone era, before the online shopping boom, when customers patronized their local big-box department store on weekday evenings and weekends for clothes and jewelry, hardware, household appliances and home goods.

"These big-box retailers, they were the Amazon back in the day," said Edward Ornelas, president of the Inland Empire Regional Chamber of Commerce. "They were where everyone went to do their shopping."

New York-based Seritage Growth Properties <u>owns dozens of former Sears locations</u> nationwide, including a handful of the Inland sites. One by one, these properties are being redeveloped for other retailers or modernized for a different use altogether.

Seritage owns the Sears site at the Inland Center, and at the moment, it is unclear what will become of the location.

While certain Inland locations sit unused, waiting for the right developer, others have been transformed for a new age.

Round 1 Entertainment, which offers bowling, arcades and other family fun, took over the first floor of Temecula's former Sears building in early 2019, said Christine Damko, the city's economic development manager.

The second floor, Damko added, presently is under construction for sports mega retailer Dick's Sporting Goods, which expects to open later this year.

In San Bernardino County, Redlands has found a new use for its vacant Kmart building – a future police station.

Late last year, Redlands leaders approved a \$16.1 million purchase and sale agreement for the vacant building, which would become the city's <u>first permanent police headquarters</u> in nearly 15 years.

Below are other Sears and Kmart locations in the region that have closed since 2017 and what, if anything, has become of them:

Riverside County

Hemet

Sears, 2200 W. Florida Ave.

Opened: 1998Closed: 2019

Size: More than 86,000 square feetPlans: No plans yet for the site.

Jurupa Valley

Kmart, 7840 Limonite Ave.

Opened: 1981Closed: 2019

• Size: More than 99,000 square feet

• Plans: A Sprouts Farmers Market, Harbor Freight and Dave's Appliance Warehouse have committed to lease, combined, about 50,000 square feet of the space and move in by year's end. Talks are underway with potential other tenants for the rest of the space.

Moreno Valley Sears, 22550 Town Circle

Opened: 1992Closed: 2020

Size: Nearly 153,000 square feetPlans: No plans yet for the site.

Riverside

Sears, 5251 Arlington Ave.

Opened: 1964Closed: 2019

• Size: 90,000 square feet

• Plans: The city is currently reviewing a recently submitted application for a mixed-use development project.

Kmart, 7200 Arlington Ave.

Opened: 1973

• Closed: 2017

• Size: 94,500 square feet

 Plans: Construction is ongoing to transform the property into a multi-tenant building, including facade upgrades and parking lot modifications.

Kmart, 3001 Iowa Ave.

• Opened: 1970

Closed: 2017

• Size: About 97,000 square feet

• Plans: A mixed-use development consisting of 299 multi-family residential units and 1,385 square feet of retail area on 13.2 acres.

Kmart, 375 E. Alessandro Blvd.

• Opened: 1991

• Closed: 2018

• Size: More than 104,000 square feet

• Plans: An application has been submitted to build 316 multi-family units on a 9.97-acre site including the vacant store.

Temecula

Sears, 20710 Winchester Road

Opened: 2009Closed: 2019

• Size: More than 111,000 square feet

 Plans: First floor is occupied by Round 1 Entertainment. Second floor is currently in construction for Dick's Sporting Goods, with an anticipated opening before the 2022 holiday shopping season.

Kmart, 26471 Ynez Road

• Opened: 1992

Closed: 2019

• Size: More than 86,000 square feet

Plans: At Home, a home decor superstore retailer, has occupied the space since late 2021.

San Bernardino County

Montclair

Sears, 5080 N. Montclair Place

• Opened: 1985

Closed: 2020

• Size: About 172,000 square feet

• Plans: Building is pegged to be demolished once acquired by mall owner to build mixed-use space as part of the Montclair Place District Specific Plan.

Ontario

Kmart, 2530 S. Euclid Ave.

Opened: Not available

Closed: 2018

Size: Not availablePlans: Not available

Kmart, 1670 E. Fourth St.

• Opened: Not available

Closed: 2018

Size: Not available

• Plans: Not available

Rancho Cucamonga

Sears, 8250 Day Creek Blvd.

Opened: 2004Closed: 2021

• Size: 180,000 square feet

Plans: The building has been divided for two retailers. Floor & Decor, a flooring, tile and
home improvement retailer, opened in October 2021. Construction on the other half of the
space is ongoing for At Home, a home decor superstore retailer. An opening date has not yet
been set.

Redlands

Kmart, 1625 W. Redlands Blvd.

• Opened: 1976

Closed: 2019

• Size: More than 115,500 square feet

• Plans: The city is in the middle of <u>purchasing the 8.6-acre property for \$16.1 million</u> to turn into a police station.

San Bernardino

Sears, 100 Inland Center Drive

Opened: 1966Closed: 2020

• Size: More than 200,000 square feet

• Plans: No plans yet for the site.

Staff writers David Downey and Jennifer Iyer contributed to this report.

[hearken id="scng/8935"]

LOCAL NEWS · News

Nordstrom shoppers saddened by loss of Montclair, Riverside stores



The ghostly Nordstrom name is still visible on the exterior of the Montclair Place store even with the lettering removed. The store, opened to great fanfare in 1985, expired in May while closed to shopping during the pandemic. (Photo by David Allen, Inland Valley Daily Bulletin/SCNG)



By DAVID ALLEN | dallen@scng.com | Inland Valley Daily Bulletin PUBLISHED: August 11, 2020 at 4:42 p.m. | UPDATED: August 11, 2020 at 5:33 p.m.



Reader Leila Hainline phoned recently to express her disappointment with two matters. First, that Nordstrom had closed its only two Inland Empire stores, in Montclair and Riverside. Second, that the news had not appeared in my column.

"We have no other shops like that. And you haven't written one word," Hainline chided. "We don't have another elite-type store. Macy's doesn't qualify in our area. That's my gripe. I've been waiting for you to write about it."

I must not have felt elite enough.

Nordstrom's closing was in our newspaper back in May, of course. To my knowledge the stores, which were only doing curbside pickup due to the pandemic, never reopened. With no chance to visit a closeout sale, talk to customers and say goodbye, not to mention score some deals, there seemed to be nothing for me to add.

Personally I had only shopped at the Montclair store once or twice. Nordstrom was a bit above my station in life. I mean, a man in a suit played a grand piano to provide background music for shoppers. (That was Brian Shyer; I've since met him.)

I bought a shirt and tie on that visit, back when this newspaper had a dress code and I was building a wardrobe from scratch. A cubicle mate razzed me about that excursion for months. "Dave's a Nordstrom shopper," she would tease me, as if I were there on a regular basis.

I returned once, I think, and that's the extent of my Nordstrom knowledge. But Hainline made a good case for the significance of Nordstrom's end. Its arrival was a big deal in both cities. Its demise ought to be as well.

On social media I asked for comments from anyone who missed either the Montclair or Riverside store. Many of you did.

"Once a year I'd march into Nordstrom and pay full retail on something and it was always high quality and seemed worth it," Ed Dunkle said.

"The only decent place to buy shoes for men in the IE, also ties, cufflinks and high-end gear in general," Jan Taylor said.

"They were the best," said Twitter user SoCal Football. "You buy a suit or shirt at Nordstrom, you knew that thing was gonna fit right and last a long time."

"I loved Nordstrom. The only store at which I enjoyed purchasing clothes," Rose Davidson said.



The Nordstrom name is faintly visible on the exterior of the Galleria at Tyler mall in Riverside. The store, opened in 1991, expired in May while closed to shopping during the pandemic. (Photo by David Allen, Inland Valley Daily Bulletin/SCNG)

The Riverside store was an anchor at the Galleria at Tyler. I dropped by last week after an interview in the area.

The name is gone from the exterior but the ghost letters are lightly visible. Signs at the entrance direct people to Brea and to Nordstrom Rack stores in Riverside, Ontario and Chino. (There's also one in Upland.) Roll-up doors inside the entrances are closed, blocking any view inside. It's the same in Montclair.

"I worked at the Riverside Nordstrom for 10 years. Hard to believe it's closed. It was a great job and a great group of employees!" Kathryn Myers said.

Christia Gibbons, a former editor of mine, said: "I once got a 'Thank you' note from the Riverside Nordy. Many happy hours spent there (much to hubby's despair...)"

"I was actually a member of Nordstrom's reward club. Won't be using that anymore," said <u>Cassie MacDuff.</u> (Nice to hear from my predecessor as P-E columnist.)

The Riverside store opened in 1991. Council members weren't happy about the abrupt closing, formally asking Nordstrom corporate for a meeting to talk about it, and getting a hard no. So much for customer service.

Montclair's store arrived in 1985 when Montclair Plaza was expanded.

"I just remember it definitely took Montclair Plaza up a notch," Ethan Harp said. "We had The Broadway, J.C. Penney and May Co. as the anchor stores there while I was growing up."

Hal Fredericksen was city planner when the store was built.

"It was a great source of pride for Montclair, for both the Montclair community and for we who had a part in the mall expansion," Fredericksen recalled.

The mall, now Montclair Place, has been ailing in recent years while struggling to reinvent itself. Just as an AMC Theatre is under construction, in 2020 the mall has lost two of its five anchors, Nordstrom and Sears.

"Their closing is a huge loss to the mall in my opinion," said Cindy Moore.

"Spent at least two days a week in Nordstrom and met friends for lunch one day a week," Marilee Weiss said. "Too bad. Sign of the times. Horrible loss of jobs and local prestige."

Many singled out the Nordstrom Cafe for praise.

"To me, the worst loss is the wonderful restaurant onsite," Mike Guerin said. "This hidden gem had quality food and excellent servers. I will miss their smiles and the wonderful tomato basil soup."

"Spent every Boxing Day with my Mom, her best friend Shirley and my sisters in the cafe talking about our Christmas. Wonderful memories," Theresa Dufresne said.

As a girl, Carly Owens met her grandma there for lunch. Any meals there as an adult, she said, came with "a side of nostalgia."

Pomona resident Megan Gearhart hails from Seattle, where Nordstrom began as a shoe store. She liked the Montclair store and its cafe: "The coffee tasted like home."

Laura Turnbull delighted in lunches at the Montclair cafe with her daughter, Alexis. "Champagne cake dessert. California grill sandwich," Laura said.

Alexis chimed in that when the California grill was dropped from the menu, she lost faith. "Maybe they would be open today if they still sold that sandwich," she declared.

Forget Riverside officials, maybe Nordstrom should meet with the Turnbulls.

Some Nordstrom fans said the Inland Empire stores were always stepchildren in the chain, "small and poorly stocked" compared to Brea and Costa Mesa (Leslie James), with drops in recent years in level of service (Nancy Zafuto) and selection (Karen Rosenthal).

Still, though, it was Nordstrom, a step above Macy's and several steps above Target and Walmart.

"The whole store was a class act," Jennifer Bierschbach said.

And now, the Inland Empire has lost a little class. So long, Nordy.

LOCAL NEWS · News

8,000 sign petition to keep Nordstrom in Riverside, but store still closing



Nordstrom plans to close 16 full-line stores, including the store at The Galleria at Tyler, seen here. (File photo by Carrie Rosema, The Press-Enterprise/SCNG)



By **RYAN HAGEN** | rhagen@scng.com | The Sun PUBLISHED: May 15, 2020 at 4:24 p.m. | UPDATED: May 15, 2020 at 4:26 p.m.



More than 8,400 people have signed a petition to keep Nordstrom in Riverside after the company announced the store at the Galleria at Tyler would be among 16 closures, but the company doesn't intend to reverse its plan.

Nordstrom also rejected the city's efforts to entice it into staying, said Councilman Jim Perry, who represents the area.

"They declined an opportunity to meet and discuss the potential to stay open," Perry said Friday, May 15, after a week of contacting various people at the company. "It's disappointing, because if they had told us before they made their announcement, we might have been able to work something out."

The company didn't say when it planned to close the store.

Perry, who was elected in 2013, said he could think of one company that changed its mind about leaving Riverside after making an announcement — Ralph's — and he had hoped the same would happen in this case.

Nordstrom responded to questions in a written statement that said COVID-19 required "some changes and tough choices."

"We're aware of the petition and are humbled that the community is so passionate about this store – it's a testament to our terrific team of employees there who were so committed to serving our customers," the statement says. "... The decision to close a store is never easy, and it's not a decision we take lightly ... We hope customers will give us a chance to continue serving them online and in nearby stores."

The petition states that it was started by an employee of the local Nordstrom.

"We love all of our customers and have formed deep bonds with all of you; we know shopping online will never replace the years of service and friendship that we have shared," the petition states. "We have watched your children grow up, we have dressed you for vacations, weddings and once in a lifetime milestones that could never be forgotten."

The upscale store plans to permanently shutter 16 stores, including the Galleria at Tyler and Montclair Place.

The Riverside store opened in 1991.



3601 Galleria At Tyler | CoStar

\$120.48

3601 Galleria At Tyler

Galleria at Tyler

Department Store (Super Regional Mall) - Riverside Submarket

145,258

68,389

1991

\$17.5M

Sale Price

Built

Sale Price



Sale

 For Sale
 \$17,500,000 (\$120.48/SF)

 Sale Type
 Investment or Owner User
 Status
 Active

 Sold Price
 \$14,600,000 (\$100.51/SF)

 Date
 Mar 2022

 Sale Type
 Investment
 Investment

Sale Highlights

Riverside, CA 92503

- High Volume Class A Retail Center
- Below Market Operating Expenses
- Excellent Frontage to 91 Fwy

Building

Zoning

4 Star Retail Department Store (Super Regional Mall) Туре Galleria at Tyler Center Location Suburban GLA 145,258 SF Year Built 1991 Stories Tenancy Multi 48,419 SF Owner Occup No Typical Floor Elevators Class A Yes Docks 2 ext CoStar Est. Rent \$21 - 26/SF (Retail) \$1.28/SF (2021) Very Walkable (85) Walk Score® Transit Score® Some Transit (43) Land Land SF 68,389 SF Land Acres 1.57 AC Bldg FAR 2.12

Shopping Center

Туре	Super Regional Mall	Land Area	3,521,312 SF
GLA	1,820,016 SF	# of Properties	12
Anchor GLA	190,566 SF	Year Built/Renov	1970/2011
Retail Avail	145,258 SF	Floors	1 - 3
Avail. Spaces	1		
% Leased	100.0%		

Anchor Tenant Barnes & Noble, JCPenney

Parking 7,365 Surface Spaces

Features Bus Line, Dedicated Turn Lane, Food Court, Freeway Visibility, Property Manager on Site, Signalized Intersection

Frontage Tyler St 1,708', Tyler St 1,183'

Website http://brookfieldpropertiesretail.propertycapsule.com/properties/galleriaattyler#overview

Market Conditions

Vacancy Pates Submarket 3-5 Star Subject Property Market Overall	Current 5.0% 0.0% 5.3%	Y(0.4% 0.0% -0.4%
Market Rent Per Area Submarket 3-5 Star Subject Property Market Overall	\$30.11/SF \$26.00/SF \$26.04/SF	†	3.8% 3.8% 3.9%
Submarket Leasing Activity Months on Market 12 Mo. Leased	8.3 233,478 SF	‡	-6.7 mo -51.3%
Submarket Sales Activity Market Sale Price Per Area 12 Mo. Sales Volume	Current - \$307/SF \$66.98M		Prev Year - \$297/SF \$250.87M

https://product.costar.com/detail/lookup/11391602/summary

СТ

Exhibit E: Figure 1: Storage Facilities

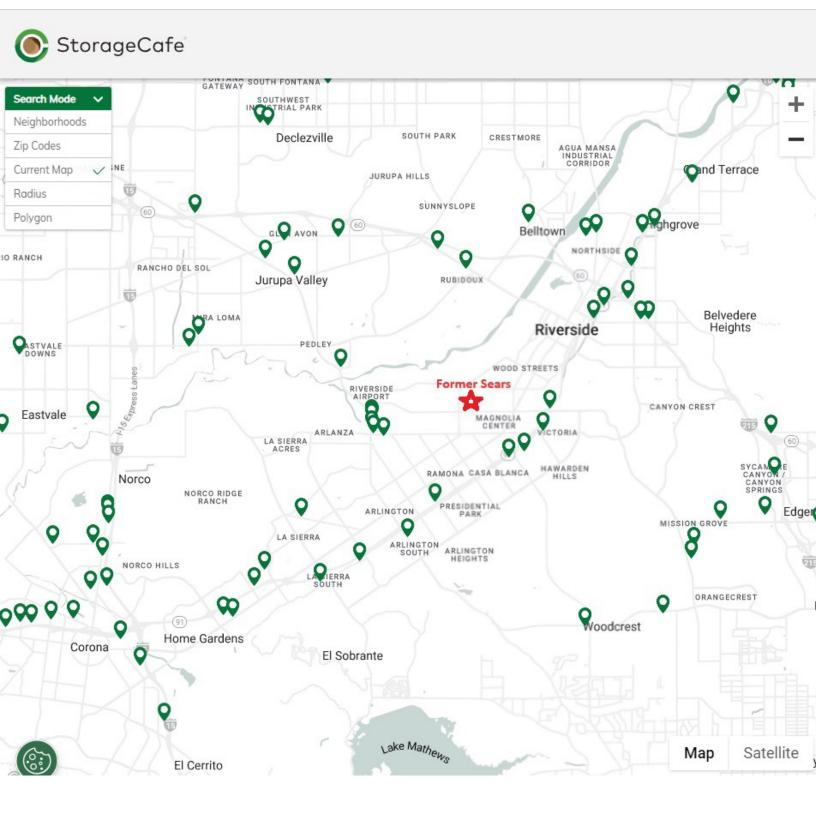


Exhibit E: Figure 2: Storage Facilities

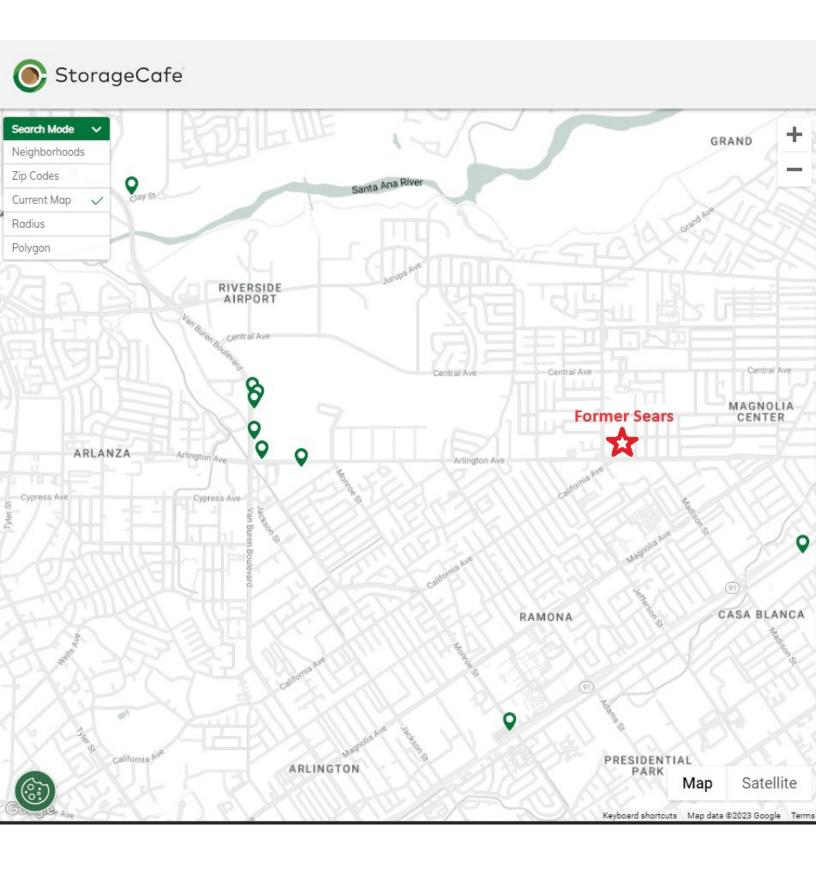


Exhibit E: Figure 3: Population Growth Rate

Complete Profile

2010-2020 Census, 2023 Estimates with 2028 Projections Calculated using Weighted Block Centroid from Block Groups



Lat/Lon: 33.9471/-117.417

5261 Arlington Ave	5 mi rac	lius
Riverside, CA 92504	3 m rac	1103
Population		
Estimated Population (2023)	288,784	
Projected Population (2028)	297,579	
Census Population (2020)	290,316	
Census Population (2010)	279,960	
Projected Annual Growth (2023-2028)	8,795	0.6
Historical Annual Growth (2020-2023)	-1,532	-0.2
Historical Annual Growth (2010-2020)	10,355	0.4
Estimated Population Density (2023)	3,678	psm
Trade Area Size	78.5	sq n
Households		
Estimated Households (2023)	84,358	
Projected Households (2028)	87,772	
Census Households (2020)	85,710	
Census Households (2010)	81,725	
Projected Annual Growth (2023-2028)	3,414	0.8
Historical Annual Change (2010-2023)	2,632	0.2
Average Household Income		
Estimated Average Household Income (2023)	\$117,250	
Projected Average Household Income (2028)	\$121,676	
Census Average Household Income (2010)	\$66,691	
Census Average Household Income (2000)	\$54,617	
Projected Annual Change (2023-2028)	\$4,426	0.8
Historical Annual Change (2000-2023)	\$62,633	5.0
Median Household Income		
Estimated Median Household Income (2023)	\$91,281	
Projected Median Household Income (2028)	\$92,914	
Census Median Household Income (2010)	\$56,636	
Census Median Household Income (2000)	\$44,727	
Projected Annual Change (2023-2028)	\$1,633	0.4
Historical Annual Change (2000-2023)	\$46,554	4.5
Per Capita Income		
Estimated Per Capita Income (2023)	\$34,499	
Projected Per Capita Income (2028)	\$36,131	
Census Per Capita Income (2010)	\$19,469	
Census Per Capita Income (2000)	\$16,823	
Projected Annual Change (2023-2028)	\$1,631	0.9
Historical Annual Change (2000-2023)	\$17,676	
Estimated Average Household Net Worth (2023)	\$925,946	

Exhibit E: Figure 4: Owner Vs. Renter

Complete Profile

2010-2020 Census, 2023 Estimates with 2028 Projections Calculated using Weighted Block Centroid from Block Groups



Lat/Lon: 33.9471/-117.417

5261 Arlington Ave		
Riverside, CA 92504	5 mi rad	lius
Housing		
Total Housing Units (2023)	90,063	
Total Housing Units (2020)	89,158	
Historical Annual Growth (2020-2023)	905	_
Housing Units Occupied (2023)	84,358	93 7%
Housing Units Owner-Occupied	53,742	
Housing Units Renter-Occupied	30,616	
Housing Units Vacant (2023)	5,705	
Household Size (2023)	5,700	0.070
Total Households	84,358	
1 Person Households	17,366	20.6%
2 Person Households	22,028	
3 Person Households	13,449	
4 Person Households	12,426	
5 Person Households	8,384	
6 Person Households	4,855	
7 or More Person Households	5,849	6.9%
Household Income Distribution (2023)	5,645	0.070
HH Income \$200,000 or More	0.401	11.2%
HH Income \$150,000 to \$199,999		10.2%
HH Income \$125,000 to \$149,999		10.2%
HH Income \$100,000 to \$124,999	10,053	
HH Income \$75,000 to \$99,999	11,491	
HH Income \$50,000 to \$74,999	13,230	
HH Income \$35,000 to \$49,999	7,958	
HH Income \$25,000 to \$34,999	5,391	
HH Income \$15,000 to \$24,999	3,913	
HH Income \$10,000 to \$14,999	2,777	3.3%
HH Income Under \$10,000	2,834	
Household Vehicles (2023)		
Households 0 Vehicles Available	4,167	4.9%
Households 1 Vehicle Available	20,503	
Households 2 Vehicles Available	29,716	
Households 3 or More Vehicles Available	29.972	
Total Vehicles Available	188,068	00.070
Average Vehicles per Household	2.2	
Owner-Occupied Household Vehicles	135,016	71.8%
Average Vehicles per Owner-Occupied Household	2.5	
Renter-Occupied Household Vehicles	53,052	28.2%
Average Vehicles per Renter-Occupied Household	1.7	
Travel Time (2023)		
Worker Base Age 16 years or Over	139,558	
Travel to Work in 14 Minutes or Less	25,387	18.2%
Travel to Work in 15 to 29 Minutes	41,155	
Travel to Work in 30 to 59 Minutes	39,672	
Travel to Work in 60 Minutes or More	18,512	
Work at Home	14,832	
Average Minutes Travel to Work	26.3	

Exhibit E: Figure 5: Self-Storage Conversion Projects



Conversions and Renovations

Construction

Development

Diamond in the Rough or Rough Road Ahead? Factors to Consider in Self-Storage Conversion Projects

The proliferation of empty office and retail buildings nationwide is often touted in the self-storage industry as a grand opportunity to explore conversion developments. The problem is finding existing structures that truly work. Here are key factors to consider before committing to a project.



Brandon Grebe December 2, 2023

4 Min Read



BLUE SKY SELF STORAGE IN GRANDVIEW, MISSOURI

You don't have to look far today to find articles in the "Wall Street Journal" and other publications hyping so-called "opportunities" for developers to transform empty office buildings into apartments, self-storage facilities and even vertical farming operations. On the heels of big-box retail stores, this is the latest rage in building conversions.

This development path isn't new in self-storage circles, but it also isn't as prevalent as it may sometimes seem. For example, in the past seven-plus years, our company has completed more than 70 developments and acquisitions in 36 cities across 17 states. Of those, 23 were new builds, but just three were conversions. In our industry portfolio, just 4% of properties were converted from a previous use.



Gulf Freeway Self Storage in Houston

I mention this because while conversions can be a successful endeavor for self-storage developers, it isn't easy to find deals that truly work. These projects can be difficult to pencil and come with their own set of nuances. If you're contemplating a potential conversion, following are four key factors to consider.

First, understand that the basic considerations for any self-storage development still hold true in these projects. You need to conduct a high-level review of any property, including zoning research, to see if self-storage is an allowable use. In addition, you absolutely should perform an in-depth assessment of the trade area (generally a one-, three- or five-mile radius) to determine if additional supply is warranted.

Structural Capacity

Among the structures you may consider for potential conversion are multi-story buildings. A unique factor in relation to self-storage is the load-point calculation required by city planners and engineers. Basically, to be used for self-storage, all the floors of a structure must be able to accommodate a heavier load.

When engineers design a building, they use a general load-point calculation to adequately size the beams and columns for the overall structure. In a standard office building, a 10-by-10 area may hold one employee, some office furniture and related work equipment. However, in a self-storage project, that same 10-by-10 area could be used to hold a much greater concentration of stored weight, which means the beams and columns have to be much larger.

You must understand the impact of this on project design and cost. Our company has converted one multi-story office building. The only reason it worked was because we bought the asset at the right price and were able to do an expansion that added additional net rentable square feet to the overall property.





Blue Sky Self Storage in Grandview, Missouri

Speed to Market

A potential advantage of a self-storage conversion is the time it takes to complete the project. Depending on the situation, ground-up construction can take one to three years to get all the entitlements and approvals in place, plus another 12 to 18 months to build. In contrast, if you

can find an existing building to convert, the entire permitting and design process can take less than a year. This speed to market can be a huge advantage when looking to open a new facility before your competition does.

Municipal Approval

Another potential advantage of a conversion is gaining favor with the presiding jurisdiction. Municipalities are often more open to allowing self-storage in an existing building than new construction. When approaching a city about a conversion, it's smart to point out that by transforming a vacant building, you'll be reversing the downward trend of lingering, blighted properties. Instead, you'll be giving new life to the area and community through your investment. A new self-storage facility will also create jobs and economic activity that was void with a dormant structure.



Blue Sky Self Storage in Kansas City, Kansas

Project Cost

Finally, a self-storage conversion project can cost less than ground-up development. The major expenses incurred are the property acquisition and any work that needs to be done to make the structure fully functional for self-storage. When looking at potential sites, it's best to find one that's priced well below its replacement cost and then thoroughly understand all the requirements for a full renovation.

Successfully completing a self-storage conversion is like finding a diamond in the rough. These projects can be elusive, but when sourced and done correctly, they can make a valuable contribution to your portfolio!

Brandon Grebe is co-founder and partner of <u>Uplift Development Group LLC</u>, which formerly did business as GYS Development LLC. It's a private real estate company that specializes in developing and owning self-storage facilities across the United States. Brandon provides executive management of the firm's real estate and development services. His career has been focused on commercial real estate development and construction management. To reach him, call 970.556.9111; email <u>brandon@upliftdg.com</u>.

About the Author(s)



Brandon Grebe

Principal Partner, GYS Development LLC

Brandon Grebe is principal partner at <u>GYS Development LLC</u>, which specializes in self-storage acquisitions and development. It co-manages the Blue Sky Self Storage brand and is a division of Grow Your Storage LLC, a Texas-based...







PROPERTY ADVISORY TEAM



Terry Bortnick

Terry has over 35 years of experience in the shopping center and retail industries. Terry has extensive in-house corporate real estate tenures, as well as longstanding success in advisory and brokerage for landlords and tenants alike.

Terry has represented some of largest retail landlords and tenants in the country, as well as regional, local and family owners of retail properties and retail businesses, both big and small. Notable retailers he's completed transactions with include Wal-Mart, Kroger, Albertsons, Food 4 Less, Stater Bros, Bed Bath & Beyond, Raley's Supermarkets, Cost Plus, Save Mart Supermarkets, , Sam's Club, TJ Maxx, Ross Dress For Less, Smart N Final, Whole Foods Supermarket, 99 Ranch Markets, Ralphs Supermarket, 24 Hr Fitness, Grocery Outlet, PetSmart, Petco, 99 Cents Only, Dollar Tree, Planet Fitness, QFC Supermarket, Five Below, Fitness 19, Cardenas Supermarket, Superior Supermarket, Big Lots, Harbor Freight Tools, Big 5 Sporting Goods and literally thousands of restaurant, pads and small shop tenants.



Lea Clay Park

Lea Park's career spans almost 30 years providing site selection, strategic planning and transaction services for many notable retailers throughout the state of California. Specializing in multistore roll-outs, she has executed thousands of transactions and has been instrumental in the successful growth of nationally recognized brands such as Hobby Lobby, Dollar Tree and Sprouts Farmers Markets. Equally active on the ownership side, Lea has served as inhouse leasing and development representative for several institutional owners including Ahmanson and Cal Teachers where she was involved with the ground up development and disposition of over 1 million square feet. Lea was also responsible for the leasing and re-positioning several REO assets in the Citi portfolio. Her deep experience with both providers, managers and occupiers of commercial real estate, lend credibility to her clients and enables her to advise them on all facets of a transaction and to craft creative deal structures.



Paul Bartlett

Offering state of the art brokerage and consulting services to retailers and other occupiers in the Western United States, Paul has over 25 years of experience in corporate retail real estate and brokerage, and specializes in strategic planning, site selection, quantitative analysis (data analytics, financial analysis, modeling) and transaction services for national and regional retailers and restaurants in seven western states.

During his brokerage career, Paul has exclusively represented notable retailers, entertainment concepts and restaurants such as Barnes & Noble, Hobby Lobby, Hibbett Sports, Office Depot, Grocery Outlet, BevMo!, Famous Dave's BBQ, Buffalo Wild Wings, Wendy's and Del Taco. Paul leverages his unique corporate experience to assist fast-growing businesses in developing long-term strategies for sustainable growth. It is this expertise that enables Paul to serve not only in a brokerage capacity but as an outsourced real estate advisor reporting directly to key executives of the companies he serves.



Stephanie Skrbin

Stephanie Skrbin specializes in Retail Landlord, Tenant Representation and Investment Sales, successfully completing transactions in excess of \$650M over her 20-year career. As a leasing representative at General Growth Properties and, more recently, as a redevelopment advisor to developers and municipalities across the country, she played a significant role in repositioning declining malls that were once the focal point of their community. In these roles, Stephanie has proven her ability to unite stakeholders and find common value. This deep understanding of the institutional mindset is invaluable to ownership as she positions them for successful negotiations. Stephanie has also represented many notable retailers such as Target, CVS Pharmacy, Office Depot, Party City, Dave and Busters, Car Max and Panera Bread, which recognized her as Broker of the Year.





Our team has an unmatched track-record in the shopping center and retail industry.

We know our clients inside and out. Our team members have held positions as leasing managers, real estate directors and operations executives with some of the top landlords and tenants in the country. We've also worked as third-party consultants and brokers for leading retail brands and owners of real estate in Southern California and the western US. This experience, both inside and out, enables us to provide unique insights and best in class service to all of our clients, whether they are giant corporations, family offices or start ups looking for the best representation available.

We have well over 110 years of experience in the shopping center industry, and we have executed more than 4,000 lease and sale transactions with valuations in the billion of dollars.

We are not scared of tough assignments and we take immediate action for our clients.



EXTENSIVE RELATIONSHIPS

DEEP TIES IN THE INDUSTRY

110+ COMBINED YEARS OF SUCCESS
IN BROKERAGE, DEVELOPNEBT &
INVESTMENT SALES



PROPRIETARY MARKET DATA, TAILORED STRATEGIES & SOLUTIONS,

TRANSACTION EXECUTION & FACILITATED CLOSINGS



PROVEN PROCESS

LIMITS RISK AND
DRIVES PROFIT AT THE STORE
LEVEL



95%


OF OUR BUSINESS IS
REPEAT BUSINES S



LANDLORD SERVICES

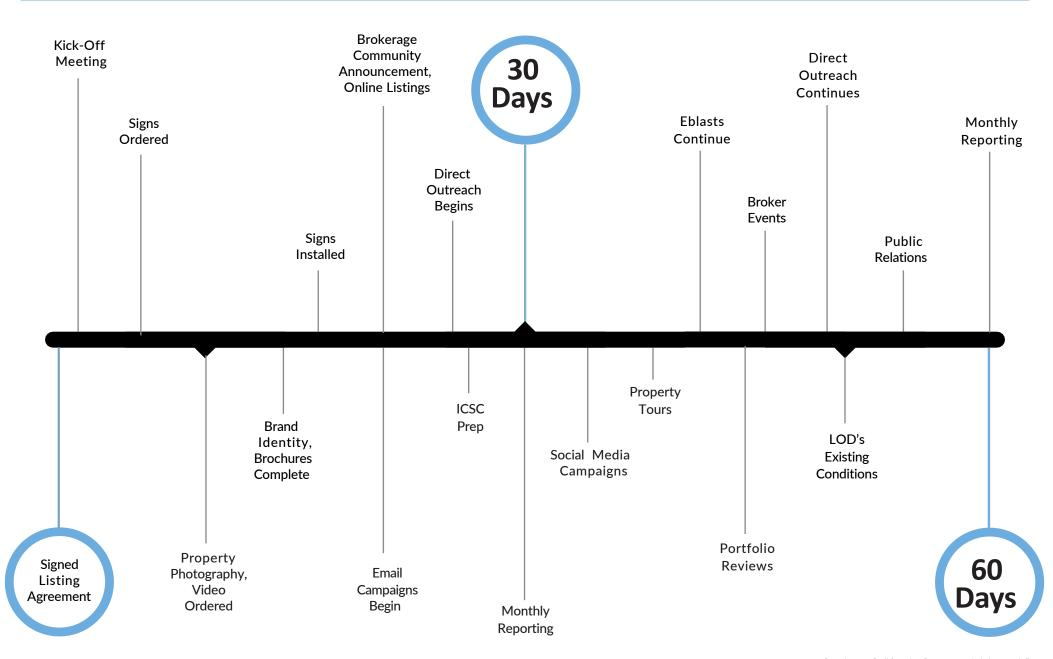
Axiom knows how to enhance property values. Using our knowledge of retailer movement and local market conditions, we work with owners and developers to implement tailored strategies that reposition and market assets to attract the most desirable tenants.

- Asset market segmentation & psychographics
- Customized geofencing trade area delineation
- Competitive landscape analysis
- Tenant & use void analysis
- Extensive national retailer relationships
- Property management & construction supervision partnerships





MARKETING PROGRAM & TIMELINE





ADVISORY RELATIONSHIPS: PAST & PRESENT



Bayharbor Management Services





























































Selleck Development Group, Inc.









DISPOSITIONS













HOBBY LOBBY



RESEARCH & DATA APPLICATIONS



Pulse Ratings is a full-service credit rating & consulting firm acutely focused on evaluating the short and long-term financial health of retailers.



CoStar is a commercial property database with comprehensive data on office, retail, multi-family, hospitality and industrial properties. The data can be exported and implemented into our other research programs or compiled into reports and overviews.



LoopNet is the Leading Site for Finding & Marketing Commercial Real Estate.



Placer.ai utilizes location mapping and geofencing to capture foot traffic counts and dwell time at a specific location, be it a retail store, shopping center or workplace. The program is an improvement over traditional radius reports by discovering where visitors live and work. Data can be filtered by time, day of week, and customer segments.



REGIS creates stunning maps and precise demographic reports. REGIS helps locate and validate great spots for commercial real estate.



Sitewise is a data visualization and analytics program that allows for multi-faceted mapping and reporting. GIS mapping allows us to generate radius, drive time and custom polygon analysis on maps and create data reports of demographics, mail carrier deliveries, employment information and retailer locations. Demographics are licensed from PopStats, an industry leader in demographic forecasting and accuracy.



Retail Lease Trac provides access to thousands of currently expanding retailer's real estate contacts making marketing commercial space easier.



Our STDB subscription gives the company access to Esri reports and data including Tapestry psychographic reports and business analytics.

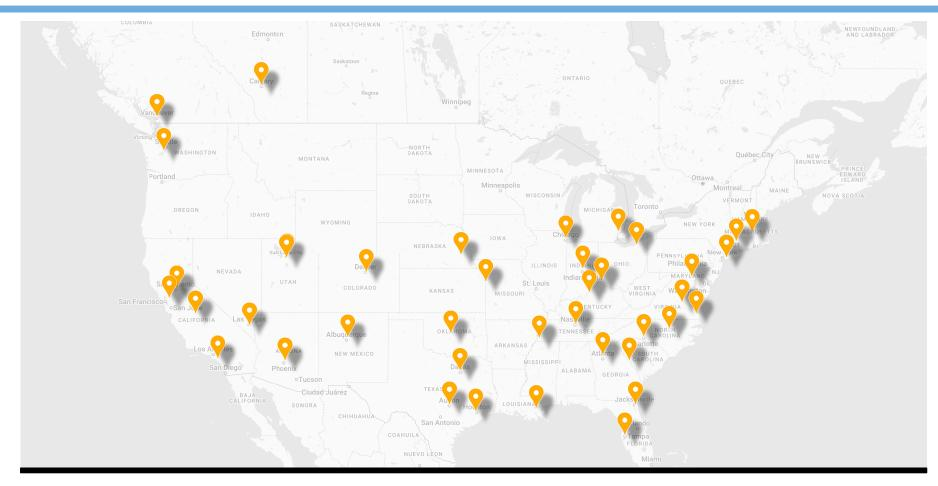


Crexi is an online portal providing details of available properties, structured property listing and sales process, simplified deal management software, analytics, and reporting as well as helps in submitting deals and ensuring exposure, enabling buyers, brokers, and owners to sell and buy properties.



PROUD PARTNER





Their unique structure integrates an alliance of retail real estate advisory offices into one dynamic and cohesive unit. Made up of an impressive roster of experienced industry professionals with proven local market expertise, X Team has the ability to offer retailers and developers, as well as owners and third parties, a compelling blend of superior insight with site-and region-specific service.



Terry Bortnick

terry@axiomra.com 949.874-3655

Lea Clay Park
lea@axiomra.com
949.521.7437

Paul Bartlett paul@axiomra.com 949.521.7435 Stephanie Skrbin stephanie@axiomra.com9 49.521.7436





Terry Bortnick



Terry Bortnick's newest venture is Axiom Retail Advisors. Terry has extensive in-house corporate real estate tenures, as well as longstanding success in advisory and brokerage for landlords and tenants alike. Terry has represented some of largest and most notable retail landlords in the country, as well as regional, local and family owners of retail properties big and small. Well-known retailers he's completed transactions with include Wal-Mart, Kroger, Albertsons, Food 4 Less, Stater Bros, Bed Bath & Dress For Less, Smart N Final, Whole Foods Supermarket, Sam's Club, TJ Maxx, Ross Dress For Less, Smart N Final, Whole Foods Supermarket, 99 Ranch Markets, Ralphs Supermarket, 24 Hr Fitness, Grocery Outlet, Petsmart, Petco, 99 Cents Only, Dollar Tree, Planet Fitness, QFC Supermarket, Five Below, Fitness 19, Cardenas Supermarket, Superior Supermarket, Big Lots, Harbor Freight Tools, Big 5 Sporting Goods and literally thousands of restaurant, pads and small shop tenants.

Terry began his career in commercial real estate career in Riverside, CA in 1987 with the Hanes Company as an investment sales broker.

In 1991, he then became one of the original 3 employees at Pan Pacific Retail Properties, where he began as a leasing agent responsible for 3 small retail centers in the Southern California. Over his 14-year career with Pan Pacific, Terry rose through the ranks and oversaw leasing in Southern California, Northern California, Northern Nevada, New Mexico and the Pacific Northwest, ultimately rising to National Director of Anchor Leasing, where he was responsible for a portfolio of over 125 grocery-anchored and community centers encompassing over 25 Million Square Feet. Additionally, Terry was one of 4 key executives that took Pan Pacific through its IPO on the New York Stock Exchange in 1997 and was an integral part of the public-to-public acquisitions of two public REITs: Western Investment Retail Trust in 2000 and Centertrust in 2003.

While overseeing the shopping center portfolio in Southern California, Northern California, Northern Nevada and the Pacific Northwest, Terry opened and established Pan Pacific's Northern California office in Sacramento in 1998. In 2000, Terry integrated the 55 California, Oregon and Washington shopping centers purchased by Pan Pacific as part of the acquisition of Western Investment Trust (WIRET). Terry increased occupancy in the WIRET portfolio from 87% occupied to 95% in the first year after the acquisition, and then brought the centers to 98-99% occupancy for the next 5 years. Terry and his team were responsible for all aspects of asset management and leasing including prospecting, cold calling, building relationships and closing transactions.

In 2003, Terry opened and established the Tustin, CA office, while spearheading the integration of Pan Pacific's acquisition of Centertrust's 32 shopping centers in Southern California, Northern California and the Pacific Northwest. Once again, Terry and his team successfully increased occupancy from 89% to 98% in the first year after the acquisition. During Terry's tenure at Pan Pacific, the number of shopping centers in the company's portfolio increased by over 4300%.

In 2005, Terry was then recruited to be the President of REZA Investment Group based in Irvine, CA, which at the time was one of the nation's top retail investment brokerage advisors. During his tenure with REZA, REZA was ranked in the top 5 national brokers of regional malls, and Terry took part in over One Billion Dollars' worth of sales transactions of shopping centers and retail properties.

Terry ultimately missed the excitement and challenge of value creation through leasing, and in 2008 he formed Argent Retail Advisors, a premier boutique brokerage company, which specialized in tenant representation and landlord representation of over 10 Million sq.ft of neighborhood, community and power centers throughout Orange County, Los Angeles County, the Inland Empire and San Diego County. Terry was a Costar Power Broker for 14 years straight from 2009 through 2023.

Terry graduated from UC Riverside with a B.S. in Administrative Studies and is a licensed real estate broker in the State of California. In his spare time, Terry enjoys gardening, golf and spending family-time with his wife and grown children.

Anchored Centers Leased By Terry Bortnick in His Career

SOUTHERN CALIFORNIA

Center	City	Sq.ft	Major Retailers
	•	_	•
Aliso Viejo Town Center Anaheim Plaza	Aliso Viejo Anaheim		Ralphs, TJ Maxx, Regal Cinemas, Staples, Petsmart, Barnes & Noble
Anaheim West	Anaheim		El Super, Wal-Mart, Forever 21, Ross Dress for Less, Smart & Final, TJ Maxx Sav-Favor Supermarket
Ball & Euclid Center	Anaheim		Northgate Supermarket
Brookhurst Center	Anaheim		Ralph's Supermarket, Rite Aid
Knott & Lincoln Center	Anaheim		Stater Bros, 99 Cents Only
Sycamore Plaza	Anaheim		Stater Bros. Supermarket, Sav-on Drugs
Euclid Plaza	Anaheim		99 Ranch Market
Edgewood Center	Azusa		Rite Aid, Family Dollar, Sketchers
Baldwin Park Marketplace	Baldwin Park		Wal-Mart Supercenter
Marketplace Beaumont	Beaumont	188,000	Ross, Bed Bath & Beyond, Aldi, Petco, Best Buy
Lakewood Plaza	Bellflower	113,511	Stater Bros. Supermarket, Staples
Washington Square	Bermuda Dunes	200,000	Ralphs, Home Goods, Walgreens
Lincoln Square	Buena Park	160,000	Grocery Outlet, Rite Aid, Big 5
Valley View & Ball	Buena Park	90,000	Ralphs
Shoppes at Calimesa	Calimesa		Walgreens, Fresh & Easy
North County Plaza	Carlsbad		Marshall's, Dollar Tree, Tuesday Morning
Carson Plaza	Carson		Ralphs Supermarket
University Square	Carson		DD's Discounts
Cathedral City Marketplace	Cathedral City		Food 4 Less, Planet Fitness, dd's Discounts
Date Palm Center Los Cerritos Center	Cathedral City Cerritos		Sam's Club Magy's Nordstrom Harking Cinamas Diak's Sporting Goods
Daniel's Plaza	Cerritos		Macy's, Nordstrom, Harkins Cinemas, Dick's Sporting Goods Daniel's Furniture, Dollar Tree
Chino Town Square	Chino		Target, Ross Dress for Less, DD's Discounts, La Curacao
Country Fair Shopping Center	Chino		Albertson's Supermarket, Rite Aid, Petsmart
Superior Center	Chino		Superior Supermarket
Rancho Del Sol	Chino		Home Depot, JC Penney
Mountain Village	Chino		Ralphs Supermarket
Gordon Ranch Marketplace	Chino Hills		Ralph's Supermarket
Mission Village	Chino Hills	30,000	CVS
Chula Vista Center	Chula Vista	700,000	Macy's, JC Penney, Sears, Burlington
CVS Center	Compton	40,000	CVS
Gateway Center	Compton	127,000	Food 4 Less, Davita, General Discount
Corona Hills Marketplace	Corona		Vons, Wal-Mart, Petsmart
Corona Hills Plaza	Corona		Costco, Home Depot, Ross Dress For Less, AJ Wright, UFC Gym
Von's Center	Costa Mesa		Von's Supermarket, CVS
Post Office Center	Costa Mesa		US Postal Service
Grand Covina Plaza	Covina		Albertsons, Walgreens
Cypress East Shopping Center	Cypress		Stater Bros Supermarket, Kohl's Department Store
Sam's Club Downey	Downey Encinitas		Sam's Club Albertson's Supermarket
Encinitas Marketplace Del Norte Plaza	Escondido		Von's Supermarket, Sav-on Drugs, LA Fitness
North County Fair	Escondido		Macy's, Nordstrom, Target, JC Penney, Sears
Morningside Plaza	Fontana		Ralphs
Palm Court	Fontana		Target, Ross Dress for Less, TJ Maxx
Sierra Crossroads	Fontana		Stater Bros Supermarket, Walgreens
Southridge Plaza	Fontana		Rio Ranch Supermarket, Rite Aid
Fullerton Town Center	Fullerton		Costco, AMC Theatres, Toys 'R' Us, Office Depot
Morningside Plaza	Fullerton	91,211	Stater Bros Supermarket
Harbor Grove	Garden Grove	325,000	AA Supermarket, Burlington, Ross
Gardena Gateway Center	Gardena	65,987	99 Ranch Market, Marukai Stores
Gardena Marketplace	Gardena	110,000	Albertsons
Balboa Mission Center	Granada Hills		Trader Joes, Pep Boys
Bixby Hacienda Plaza	Hacienda Heights		168 Supermarket
Hawaiian Gardens Plaza	Hawaiian Gardens		Zion Market
Hawthorne Center	Hawthorne		LA Fitness
Hesperia Town Center	Hesperia		Stater Bros, Big Lots
Hesperia Plaza Village at East Highlands	Hesperia		99 Cents Only Stater Bros
5 Points Plaza	Highland Huntington Beach		Dollar Tree
Marina Village	Huntington Beach		Von's Supermarket, Sav-on Drugs
Pavilions Place	Huntington Beach		Pavilions Supermarket, Target, Easy Life Furniture
Huntington Park Center	Huntington Park		Curacao, CVS, Harbor Freight Tools
La Habra Town Center	La Habra		Northgate Supermarket
La Verne Towne Center	La Verne		Von's Supermarket, Target
Laguna Hills Plaza	Laguna Hills		Dick's Sporting Goods, Big Lots
Moulton Plaza	Laguna Hills		Big Lots, DMV
The Row	Laguna Hills		Jerome's Furniture, Big Air
Lake Elsinore Outlets	Lake Elsinore	318,841	Gap Outlet, Nike Store, Fallas Paredes, VF Outlet, Bass Outlet
Lake Forest Town Center	Lake Forest		99 Cents Only
Carson & Orange Center	Long Beach	50,000	99 Cents Only

Wrigley Marketplace Long Beach 125,000 Albertsons, CVS 426 Alvarado Los Angeles 40,000 Ross, Dollar Tree Home Depot Center (BaldwinHills Los Angeles 125,000 Home Depot

Kenneth Hahn Plaza Los Angeles 165,195 Food 4 Less Supermarket, Rite Aid, Factory 2 U Vermont-Slauson Shopping Ctr Los Angeles 169,744 Superior Supermarket, Sav-on Drugs, Kmart

Weision Foothill Marketplace Mission Viejo 100,000 Vons Supermarket, Sav-on L
Olympiad Center Mission Viejo 125,000 Albertsons, Dollar Tree

Oak Tree Village Mission Viejo 85,000 Mission Ranch Market, 24 Hr Fitness Foothill Park Plaza Monrovia 88,000 Pavilions Supermarket

Montclair East Montclair 98,000 Pavilions Supermarket

Montclair 98,000 Ross, Sports Authority, David's Bridal

Park Center Square Montclair 60,000 Best Buy

Sunnymead Town Center Moreno Valley 250,000 El Super, CVS, 99 Cents Only
Moreno Valley Plaza Moreno Valley 341,000 Superior Supermarket, Big Lots, Office Depot, Harbor Freight, Family Dollar, Big 5
Towngate Plaza Moreno Valley 600,000 Ross, TJ Maxx, Burlington, Dollar Tree, BeyMo, Planet Fitness, Regency Theaters.

Towngate Plaza Moreno Valley 600,000 Ross, TJ Maxx, Burlington, Dollar Tree, BevMo, Planet Fitness, Regency Theaters, ULTA TS Marketplace Moreno Valley 112,000 Food 4 Less Supermarket
Bear Valley Center Moreno Valley 98,000 Smart N Final, Dollar Tree
Moreno Beach Plaza II Moreno Valley 99,000 LA Fitness, Pottery Barn
Plaza Bonita National City 816,000 Macy's, Target, JC Penney

Northridge Fashion Center Northridge 1,675,000 Macy's, Ross

El Camino North Oceanside 493,531 Barnes & Noble, Michael's Arts & Crafts, Petco, Ross Dress for Less, Stein Mart, Mervyn's Fire Mountain Oceanside 92,378 Trader Joe's Market, Aaron Bros., Lamps Plus

 Oceanside Town & Country
 Oceanside
 88,414
 Von's Supermarket, Long's Drugs

 Driftwood Shopping Center
 Ontario
 95,421
 Food 4 Less Supermarket, CVS Drugs

 Grove Plaza
 Ontario
 122,605
 Albertson's Supermarket, CVS Drugs

 Vineyard Plaza
 Ontario
 90,000
 Cardenas Supermarket, Rite Aid

Vineyard Village Ontario 140,000 Greenhills Market, Sears Outlet, Pep Boys, Dunn-Edwards Paints

 Palm Springs Marketplace
 Palm Springs
 105,000 Stater Bros Supermarket, Dollar Tree

 Palmdale Center
 Palmdale
 81,050 Smart & Final, Dollar Tree, Big Lots

Paramount East Paramount 60,000 Ross

Paramount West Paramount 100,000 Northgate Supermarket, Rite Aid

Pico Gateway Pico Rivera 55,000 Rite Aid
Imperial Rose Center Placentia 95,000 Stater Bros, CVS
Placentia Square Placentia 27,930 Walgreen's Drugs
Rose-Linda Center Placentia 45,000 Walgreens, Big Lots
Village Center at Rose Placentia 116,000 Ralphs, Total Woman

Central Park Plaza Rancho Cucamonga 125,000 Ralphs

Foothill Crossings Rancho Cucamonga 250,000 Floor & Décor, At Home, Total Wine, Super Metro Market

Foothill Marketplace Rancho Cucamonga 535,312 Food 4 Less, Petsmart, Office Depot, Sport Chalet, Circuit City, Wal-Mart Living Spaces Furniture

Terra Vista Town Center Rancho Cucamonga 1,300,000 Target, Hobby Lobby, Ross, Home Goods, LA Fitness, Old Navy, Michaels, Big 5, Globe Theaters

Terra Vista Village Rancho Cucamonga 165,000 Ralphs, Fitness 19

 Vineyards Marketplace
 Rancho Cucamonga
 105,153 Albertson's Supermarket, Sav-on Drugs

 Rancho Las Palmas
 Rancho Mirage
 175,971 Von's Supermarket, Long's Drugs

 Monterrey Marketplace
 Rancho Mirage
 250,000 Home Depot, Regency Theater, Jo-Ann Fabrics

 Citrus Village
 Redlands
 162,000 Albertsons, Rite Aid, 24 Hr Fitness

 Pavillion at Redlands
 Redlands
 251,000 Food 4 Less, Wal-Mart

 Redlands Mall
 Redlands
 450,000 Gottshalks, CVS

 Rialto Gateway
 Rialto
 120,000 Ross, DD's, Auto Zone

Canyon Crossings Riverside 650,000 Super Walmart, LA Fitness, Staples, Howards, Party City Canyon Springs Plaza Riverside 250,000 Smart N Final, Target, Michaels, Pier 1

Galleria at Tyler (Pads) Riverside 1,000,000 Macy's, JC Penney, Furniture City, Barnes & Noble La Sierra Marketplace Riverside 100,000 Cardenas Supermarket

La Sierra Marketpiace Riverside 100,000 Cardenas Supermarket
Tava Center Riverside 100,000 LA Fitness, 99 Cents Only
Westgate Plaza Riverside 99,000 Fitness 19, 99 Cents Only
Plaza on the Penninsula Rolling Hills 350,000 Regency Theaters, Equino:

 Plaza on the Penninsula
 Rolling Hills
 350,000 Regency Theaters, Equinox, Pottery Barn

 Inland Center
 San Bernardino
 1,000,000 Macy's, JC Penney, Sears, Forever 21

 Pico Pavilion
 San Clemente
 40,000 Pier I Imports

 Plaza Pacifica
 San Clemente
 500,000 Walmart, Lowes, Office Depot

Loma Square San Diego 210,704 Henry's Market, Sav-on Drugs, T.J. Maxx, Circuit City

Von's Center San Diego 65,000 Von's Supermarket

San Dimas Marketplace San Dimas 271,020 Trader Joe's Market, Target, Ross Dress for Less, Office Max, Petco

 Via Verde Plaza
 San Dimas
 98,000 Von's

 San Fernando Mission Center
 San Fernando
 95,000 El Super, CVS

Mt. San Jacinto Plaza San Jacinto 150,000 Wal-Mart Supercenter, Walgreens Santa Ana Town Center Santa Ana 105,000 Northgate Supermarket Canyon Square Plaza Santa Clarita 104,199 Albertson's Supermarket & Drug Seal Beach Center Seal Beach 102,000 Pavilions Supermarket, CVS Crossroads at Firestone South Gate 45,000 ALDI Supermarket

Tweedy Plaza South Gate 80,000 Northgate Supermarket, Rite Aid Knott-Katella Center Stanton 62,000 Smart & Final Extra Supermarket Palomar Village SC Temecula 148,145 Albertson's Supermarket, Long's Drugs Tower Plaza Temecula 125,000 88 Seafood Supermarket, Michaels, Big Lots The Oaks Thousand Oaks 1,200,000 Macys, Nordstrom, Dick's Sporting Goods, A

The Oaks Thousand Oaks 1,200,000 Macys, Nordstrom, Dick's Sporting Goods, AMC Theaters
Larwin Square Shopping Center Tustin 210,936 Von's Supermarket, Rite Aid, Big 5 Sporting Goods, The Red Bee

Tustin Heights Shopping Center Tustin 138,348 Ralph's Supermarket,, Michael's Arts & Crafts

Colonies Crossroads Upland 1,100,000 Target, Kohl's, Albertson's Supermarket, Home Depot, Bed Bath & Beyond, LA Fitness, Petsmart,

Dick's Sporting Goods, Office Depot, Best Buy, Nordstrom Rack

Foothill Town Center Upland 85,000 Von's

Mountain Square Upland 273,167 Pavilions Supermarket, Home Depot, Staples
Mountain Green Center Upland 200,000 Trader Joes, Kohls, CVS, Michaels
Granary Square Valencia 143,333 Ralph's Supermarket, Long's Drugs

The Mall of Victor Valley Victorville 700,000 Macy's, JC Penney, Dick's Sporting Goods, Cinemark

Melrose Village Plaza Vista 136,922 Albertson's Supermarket, Sav-on Drugs South Hills Plaza West Covina 121,000 Tokyo Central Supermarket, 24 Hr Fitness

Stater Bros Center West Covina 65,000 Stater Bros

Westminster Center Westminster 92,000 Best Buy, JC Penney Home Store Wilmington Center Wilmington 60,000 Northgate Supermarket, CVS Yorba Canyon Center Yorba Linda 100,000 Albertsons Supermarket

> 36,975,740 Total:

NORTHERN CALIFORNIA

So.ft Major Retailers Center City

Angels Camp Town Center Angels Camp 84,267 Save Mart Supermarket, Rite Aid

Chico Crossroads 267.735 FoodMaxx Supermarket, Bed Bath & Beyond, Ashley Home Furniture, Cost Plus, Barnes & Noble, Chico

Circuit City

Sky Park Plaza Chico 191,384 Raley's Supermarket, Ross Dress for Less, Jo-Ann Fabrics & Crafts Dublin Retail Center Dublin 154,728 Orchard Supply, Marshall's, Ross Dress for Less, Michael's Arts & Crafts

Bel Air Village SC Elk Grove 89,216 Bel Air Supermarket Laguna Park Village Elk Grove 34,015 Big 5 Sporting Goods 98,625 Raley's Supermarket Northridge Plaza Fair Oaks 141,310 Raley's Supermarket Commonwealth Square Folsom

Brookvale Shopping Center 131,242 Albertson's Supermarket, Long's Drugs Fremont Victorian Walk 102,581 Save Mart Supermarket, Rite Aid Fresno

Country Gables Shopping Center Granite Bay 140,184 Raley's Supermarket Pine Creek Shopping Center Grass Valley 217,535 Raley's Supermarket, JC Penney Creekside Center Hayward 80,911 99 Cents Only Stores, Big Lots

Plaza 580 Shopping Center Livermore 297,102 Target, Mervyn's, Ross Dress for Less, Big 5 Sporting Goods

Canal Farms Los Banos 110,535 Save Mart Supermarket, Rite Aid

Manteca Marketplace Manteca 171,953 Save Mart Supermarket, Rite Aid, Stadium 10 Cinemas

Mission Ridge Plaza Manteca 196,298 Safeway Supermarket, Wal-Mart, Mervyn's, Big 5 Sporting Goods

214,772 Raley's Supermarket, Gottschalks Century Center Modesto 81,443 Save Mart Supermarket Shops at Lincoln School Modesto

Rheem Valley Moraga 163,975 Longs Drugs, T. J. Maxx Fairmont Shopping Center 104,281 Albertson's Supermarket, Rite Aid Pacifica Eastridge Plaza 81,010 Save Mart Supermarket, County of Tulare Porterville Cobblestone Redding 122,091 Raley's Supermarket

Cable Park 160,811 Albertson's Supermarket, Long's Drugs Sacramento Elverta Crossing Sacramento 119,998 FoodMaxx Supermarkets, Goodwill Industries

Glenbrook Shopping Center Sacramento 69,230 Big Lots Kmart Center Sacramento 132,630 K-Mart, Big Lots

Laguna Village Sacramento 120,893 United Artists Theatres, 24 Hour Fitness

Southpointe Plaza Sacramento 193,043 Seafood City Supermarket, Big 5 Sporting Goods, Discount Variety

Monterey Plaza 232,680 Wal-Mart, Albertson's Supermarket, Walgreens San Jose

Fashion Faire Place 95,255 Ross Dress for Less, Pier 1 Imports, Sleep Train, Michael's Arts & Crafts San Leandro Heritage Park Shopping Center Suisun City 167,051 Raley's Supermarket

Heritage Place 119,412 Save Mart Supermarket, Rite Aid Tulare

Blossom Valley Plaza Turlock 111,612 Raley's Supermarket Ukiah Crossroads Ukiah 110,565 Raley's Supermarket Glen Cove Center Vallejo 66,000 Safeway Supermarket & Drug Park Place Vallejo 150,766 Raley's Supermarket, 24 Hour Fitness Mineral King Visalia 115,336 Vons Supermarket, Longs Drugs

143,059 Century Theatres, Cost Plus, Bombay, Bombay Kids Olympia Place Walnut Creek Lakewood Shopping Center Windsor 107,769 Raley's Supermarket, U.S. Post Office Lakewood Village Windsor 127,237 Safeway Supermarket, Long's Drugs

127.148 Raley's Supermarket, JC Penney, Wal-Mart Yreka Junction Yreka

> Total: 5,747,688

NEVADA/OTHER Sq.ft Major Retailers

Country Club Center Albuquerque 120,631 Raley's Supermarket Eagle Station Carson City

174,258 Raley's Supermarket, Mervyn's Elko Junction Shopping Center 170,812 Raley's Supermarket, Builder's Mart Elko Green Valley Town & Country Henderson 130,773 Albertson's/Sav-On Superstore Alamosa Plaza Las Vegas 77,650 Albertson's Supermarket

Las Vegas 362.758 Wal-Mart, 24 Hour Fitness, Marshall's, Ross Dress for Less Chevenne Commons Decatur Meadows Las Vegas 111.245 Von's Supermarket, Dollar Tree Cort Furniture Rental

228,279 United Artists Theatres, Barnes & Noble, Linens 'N Things, Office Max, Cost Plus Rainbow Promenade Las Vegas

Las Vegas Renaissance West 168,600 Food 4 Less

Sahara Pavilion North Las Vegas 333,679 Von's Supermarket, T.J. Maxx, Shepler's, Borders Books, Gold's Gym, Floors N More

Sahara Pavilion South Las Vegas 160,842 Sports Authority, Office Max, Pier One Winterwood Pavilion Las Vegas 144,653 Von's Supermarket & Drug, Aaron Rents Maysville Marketsquare 216,119 Kroger Supermarket, JC Penney Marysville 91,542 Hancock Fabrics, Family Dollar Memphis Retail Center Memphis Caughlin Ranch 113,488 Scolari's Supermarket

Mira Loma Center Reno 102,907 Scolari's Supermarket, Long's Drugs, Dollar Tree North Reno Reno 126,840 Sak 'n Save

Jordan Landing Salt Lake City 1,900,000 Wal-Mart, Target, Sears, Sam's ClubKohl's, Lowe's Cinemark, Bed Bath & Beyond, Best Buy, TJ

Maxx, 24 Hour Fitness,

West Town Winnemucca 65,424 Raley's Supermarket

Total: 4,800,500

PACIFIC NORTHWEST

Sq.ft Major Retailers

Albany Plaza Albany Pasa Albany 140,889 Albertson's Supermarket, Rite Aid, Big Lots, Dollar Tree
Auburn North Auburn 171,032 Albertson's Supermarket, Rite Aid, Office Depot, Craft Outlet

Sunset Square Bellingham 386,657 Cost Cutter Supermarket, K-Mart, Jo-Ann Fabrics & Crafts, Rite Aid, Office Max

Blaine International Center Blaine 127,572 Cost Cutter Supermarket, Rite Aid Canby Square Shopping Center Canby 115,701 Safeway Supermarket, Rite Aid Claremont Village Plaza Everett 88,770 QFC Supermarket & Drug

Gresham Town Fair Gresham 265,765 Ross Dress for Less, GI Joe's, PetsMart Craft Warehouse

Oregon Trail Center Gresham 208,276 Wild Oats Supermarket, Office Depot, Big 5 Sporting Goods, Big Lots, Michael's Arts & Crafts

Powell Valley Junction Gresham 107,583 Food 4 Less Supermarket, Cascade Athletic Club Rockwood Plaza Gresham 92,872 Dollar Tree, Volunteers of America

Hermiston Plaza Hermiston 150,396 Safeway Supermarket & Drug, Big Lots, Dollar Tree

Sunset Esplanade Hillsboro 357,943 Safeway Supermarket, Target, Petco, Dollar Tree, Jo-Ann Fabrics & Crafts, Rite Aid, Staples

Tanasbourne Village Hillsboro 212,201 Safeway Supermarket, Rite Aid, Hillsboro Library
Hood River Shopping Center Hood River 108,554 Rosauer's Supermarket, Hi School Pharmacy
Canyon Ridge Plaza Kent 268,209 Target, Top Foods Supermarket, Ross Dress for Less
Panther Lake Kent 113,327 Albertson's Supermarket, Rite Aid
Frontier Village Shopping Ctr Lake Stevens 195,937 Safeway Supermarket, Bartell Drugs, GI Joe's

Bear Creek Plaza Medford 195,937 Sateway Supermarket, Bartell Drugs, Gl Joe's 183,850 Bi-Mart Drug, TJ Maxx, Big Lots, Dollar Tree

Medford Center Medford 415,314 Tinseltown, Sears, Rite Aid, Safeway, Circuit City, 24 Hour Fitness, Ashley's Furniture

Gateway Shopping Center Mill Creek 96,671 Safeway Supermarket

Milwaukie Marketplace Milwaukie 196,182 Albertson's Supermarket, Rite Aid, Jo-Ann Fabrics & Crafts

Southgate Shopping Center Milwaukie 50,862 Office Max

Olympia Square Olympia 168,209 Albertson's Supermarket & Drug, Ross Dress for Less

Olympia West Center Olympia 73,012 Barnes & Noble, Good Guys, Petco

Oregon City Shopping Center Oregon City 246,855 Rite Aid, Fisherman's Marine Supply, Michael's Arts & Crafts, Coastal Farm and Home

38,363 QFC Supermarket & Drug East Burnside Plaza Portland 112,755 Walgreens, Staples Menlo Park Plaza Portland 118,135 Safeway Supermarket & Drug Sunset Mall Portland Sandy Marketplace Sandy 101,438 Hi School Pharmacy, Dollar Tree 146,829 Safeway, Bartell Drug Jefferson Square Seattle 170,332 Safeway Supermarket, Rite Aid, Staples Silverdale Plaza Silverdale

Silverdale Shopping Center Silverdale 67,287 Ross Dress for Less

Pacific Commons Spanaway 206,474 The Marketplace Supermarket, K-Mart

Pioneer Plaza Springfield 100,321 Safeway Supermarket & Drug

Tacoma Central Tacoma 322,435 Target, Top Food & Drug, Petsmart, Office Depot, TJ Maxx

Troutdale Market Troutdale 90,137 Lamb's Thriftway
Garrison Square Vancouver 69,790 Ace Hardware, Supermax

6,086,935

Total: 53,610,863