Recording requested by:

2005-0468750 DOC


06/14/2005 08:00A Fee:NC Page 1 of 6 Recorded in Official Records County of Riverside

Larry W. Ward

DOCUMENTARY TRANSFER TAX = \$0.00 NO CONSIDERATION

And when recorded, mail to:

Surveyor's Office City of Riverside **Public Works Department** 3900 Main Street Riverside, California 92522



FOR RECORDER'S OFFICE USE ONLY -

Project: CO-PO3-0725

Riverside Water Co. Canal Quitclaim

A.P.N. 239-291-015

CO - PO3-0725

CITY OF RIVERSIDE CERTIFICATE OF COMPLIANCE

Property Owner(s):

ALFONSO IBARRA and OLIVIA IBARRA, husband and wife as joint tenants.

Pursuant to Section 66499.35(a) of the Government Code of the State of California, and Section 18.39 of the Riverside Municipal Code, the real property located in the City of Riverside, County of Riverside, State of California, as described in Exhibit "A" attached hereto and incorporated herein by this reference, complies with the applicable divisions of the California Subdivision Map Act and Title 18 of the Riverside Municipal Code and is hereby issued this Certificate of Compliance.

THIS CERTIFICATE **RELATES** ONLY TO ISSUES OF COMPLIANCE NONCOMPLIANCE WITH THE SUBDIVISION MAP ACT AND LOCAL ORDINANCES ENACTED PURSUANT THERETO INCLUDING TITLE 18 OF THE RIVERSIDE MUNICIPAL CODE. THE PARCEL DESCRIBED HEREIN MAY BE SOLD, LEASED, OR FINANCED WITHOUT FURTHER COMPLIANCE WITH THE SUBDIVISION MAP ACT OR ANY LOCAL ORDINANCE ENACTED PURSUANT THERETO.

THE ISSUANCE OF THIS CERTIFICATE OF COMPLIANCE DOES NOT SUPERSEDE. MODIFY, OR AFFECT ANY REQUIREMENTS OF THE BUILDING OR ZONING REGULATIONS OF THE CITY OF RIVERSIDE. DEVELOPMENT OF THE PARCEL MAY REQUIRE ISSUANCE OF A PERMIT OR PERMITS, OR OTHER GRANT OR GRANTS OF APPROVAL.

ZONING ADMINISTRATOR CITY OF RIVERSIDE

KEN GUTIERREZ PLANNING DIRECTOR

PRINCIPAL PLANNER DATE

GENERAL ACKNOWLEDGEMENT	
	OPTIONAL SECTION
State of California	CAPACITY CLAIMED BY SIGNER
County of Riverside ss	() Attorney-in-fact () Corporate Officer(s)
On Harch 4 2005, before me Francisca Andrade (name)	Title
a Notary Public in and for said State, personally appeared	() Guardian/Conservator () Individual(s)
Name(s) of Signer(s)	() Trustee(s) () Other
personally known to me - OR - proved to me on the basis of satisfactory evidence to be the person(s) whose name(s) is/are subscribed to the within instrument and acknowledged to me that he/sho/they executed the same in	() Partner(s) () General () Limited
his/her/their authorized capacity(ies), and that by his/her/their signature(s) on the instrument the person(s), or the entity upon behalf of which the person(s) acted, executed the instrument.	The party(ies) executing this document is/are representing:
WITNESS my hand and official seal.	
Signature	



2005-0468750 06/14/2005 08:00A 2 of 6

LARRY W. WARD COUNTY OF RIVERSIDE ASSESSOR-COUNTY CLERK-RECORDER

Recorder P.O. Box 751 Riverside, CA 92502-0751 (951) 486-7000

http://riverside.asrclkrec.com

NOTARY CLARITY

Under the provisions of Government Code 27361.7, I certify under the penalty of perjury that the notary seal on the document to which this statement is attached reads as follows:

Name of Notary: FRANCISCA AND RADE
Commission #:
Place of Execution: RIVERSIDE COUNTY
Date Commission Expires: 5-6-0-7
Date: 6-14-05
Signature: M & Oaly
Print Name: MJ DALY
Fill Name. /// U P/1 Cy



ACKNOWLEDGMENT OF LOT LINE ADJUSTMENT **CONSENT TO RECORD**

THIS IS TO CERTIFY that (I)(we), hereby consent to the recordation of the attached CERTIFICATE OF COMPLIANCE and understand that the real property(ies) described therein (is) are recognized by the City of Riverside as (an) individual parcel(s) pursuant to Section 66412 Government Code of the State of California and Section 18.37 of the City of Riverside Municipal Code. (I)(We) also agree that the individual parcel(s) therein described, unless modified in conformance with applicable State Code or City Ordinance, must be transferred as (an) individual parcel(s) and that we hereby intend that any sale, lease, transfer, or foreclosure on any part of any the individual parcel(s) shall be presumed to include all of said individual parcel(s) as described therein.

Dated_NOV 18 2003


State California County of Riverside

On 18 NOV 2003, before me JUDI E.MARQULLAN (name)

a Notary Public in and for said State, personally appeared:

ALFONSO /BARRA, OLIVIA IBARRA

Name(s) of Signer(s)



 \square personally known to me -OR $ot \square$ proved to me on the basis of satisfactory evidence to be the person(s) whose name(s) is are subscribed to the within instrument and acknowledged to me that he/she/they executed the same his/her/their authorized capacity(ies), and that by his/her(their signature(s) on the instrument the person(s), or the entity upon behalf of which the person(s) acted, executed the instrument.

WITNESS my hand and official seal.

idi E. Margulla

OPTIONAL SECTION

CAPACITY CLAIMED BY SIGNER

- () Attorney-in-fact
- () Corporate Officer(s)

- () Guardian/Conservator
- () Individual(s)
- () Trustee(s)
- () Other
- () Partner(s)
 - () General
 - () Limited

The party(ies) executing this document is/are representing:



2005-0468750

EXHIBIT "A"

That certain parcel of land located in the City of Riverside, County of Riverside, State of California, described as follows:

PARCEL 1

Lot 15 of Tract No 5513, as shown by map on file in Book 80, Pages 91 through 94 of Maps, Records of Riverside County, California, together with all that portion of the Riverside Water Company Canal, located in Block 13 of Arlington Heights, as shown by map on file in Book 11. Pages 20 and 21 of Maps, records of San Bernardino County, California, adjoining the northwesterly line of said Lot 15;

EXCEPTING THEREFROM that portion of said Riverside Water Company Canal lying northeasterly of the westerly prolongation of the northerly line of said Lot 15 and that portion lying southwesterly of the westerly prolongation of the southerly line of said Lot 15.

The City of Riverside makes no warranty as to discrepancies, defects, or conflicts in boundary lines, shortage in area, encroachments, adverse claims, or any other facts that a correct survey and/or research of public records would disclose.

IBARRA 15 COC.DOC

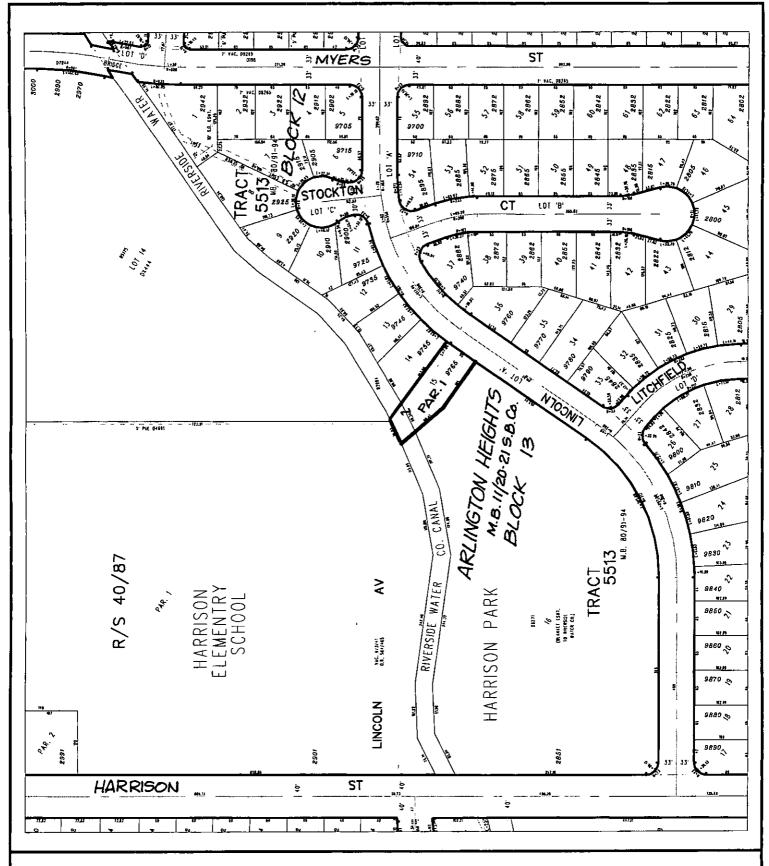
This description was prepared by me or under my direction in conformance with the requirements of the Land Surveyors Act.

Mark S. Brown, L.S. 5655

License Expires 9/30/03



Exp. 9/30/03



CITY OF RIVERSIDE, CALIFORNIA

THIS PLAT IS SOLELY AN AID IN LOCATING THE PARCEL(S) DESCRIBED IN THE ATTACHED DOCUMENT. IT IS NOT A PART OF THE WRITTEN DESCRIPTION THEREIN.

Sheet 1 of 1



Scale: 1" = 150'

Drawn by: sken

Date: 06/25/03

Subject: RIVERSIDE WATER CO. CANAL - CO'S