IN THE CITY OF RIVERSIDE, COUNTY OF RIVERSIDE, STATE OF CALIFORNIA.

BEING A SUBDIVISION OF BLOCKS 4, 10, 11 AND 12 AND A PORTION OF BLOCKS 6, 7 AND 13, IN RANGE 1, AND A PORTION OF BLOCKS 5, 6, 8 AND 10, IN RANGE 2 OF THE TOWN OF RIVERSIDE, AS SHOWN BY A MAP FILED IN BOOK 7, PAGE 17 OF MAPS, RECORDS OF SAN BERNARDINO COUNTY, CALIFORNIA, LOT 10 AND A PORTION OF LOTS 8, 9 AND 11 OF D.C. TWOGOOD'S SUBDIVISION AS SHOWN BY A MAP FILED IN BOOK 5, PAGE 61 OF MAPS, RECORDS OF SAN BERNARDINO COUNTY, CALIFORNIA, LOTS 9, 10 AND 12 AND A PORTION OF LOTS 1, 2, 8 AND 11 OF MULBERRY HILL TRACT AS SHOWN BY A MAP FILED IN BOOK 10, PAGE 98 OF MAPS, RECORDS OF RIVERSIDE COUNTY, CALIFORNIA, LOT 2 AND A PORTION OF LOT 1 OF P.T. EVANS SUBDIVISION OF THE EAST HALF OF BLOCK 10, RANGE 2, AS SHOWN BY A MAP FILED IN BOOK 5, PAGE 134 OF MAPS, RECORDS OF RIVERSIDE COUNTY, CALIFORNIA, A PORTION OF THE RIVERSIDE FRUIT COMPANY'S SUBDIVISION OF BLOCK 8 RANGE 1 AND BLOCK 9 RANGE 1 AS SHOWN BY A MAP FILED IN BOOK 5, PAGE 24 OF MAPS, RECORDS OF SAN BERNARDINO COUNTY, CALIFORNIA, THE H. JARECKI RESUBDIVISION OF BLOCK 5, RANGE 1, AS SHOWN BY A MAP FILED IN BOOK 5, PAGE 63 OF MAPS, RECORDS OF SAN BERNARDINO COUNTY, CALIFORNIA, AND A PORTION OF HEWITT'S SUBDIVISION OF BLOCK 3 OF RANGE 1 AS SHOWN BY A MAP FILED IN BOOK 3, PAGE 9 OF MAPS, RECORDS OF RIVERSIDE COUNTY, CALIFORNIA, TOGETHER WITH PORTIONS OF FOURTH STREET, FIFTH STREET, SIXTH STREET, NINTH STREET, ELEVENTH STREET, THERET, THRITEENTH STREET, VINE STREET, SALT LAKE AVENUE, SUBWAY STREET, SANTA FE AVENUE AND CERTAIN ALLEYS, ALL AS VACATED BY THE CITY OF RIVERSIDE.

PSOMAS AND ASSOCIATES RIVERSIDE, CALIFORNIA

JANUARY. 1992

CITY ENGINEER'S STATEMENT

THIS MAP HAS BEEN EXAMINED BY ME THIS 181 \_, 1992, AND IT CONFORMS WITH THE REQUIREMENTS OF THE SUBDIVISION MAP ACT AND TITLE 18 OF THE RIVERSIDE MUNICIPAL CODE. THE TENTATIVE MAP WAS APPROVED JUNE 20, 1991

> BARRY BECK, CITY ENGINEER R.C.E. 20900 (LIC. EXP. 9/30/93)

#### SURVEYOR'S STATEMENT

THIS MAP WAS PREPARED BY ME OR UNDER MY DIRECTION AND IS BASED UPON A FIELD SURVEY IN CONFORMANCE WITH THE REQUIREMENTS OF THE SUBDIVISION MAP ACT AND LOCAL ORDINANCE AT THE REQUEST OF BIRTCHER COMPANY ON APRIL 23, 1990. I HERE BY STATE THAT THIS PARCEL MAP SUBSTANTIALLY CONFORMS TO THE APPROVED OR CONDITIONALLY APPROVED TENTATIVE MAP, IF ANY. I HEREBY STATE THAT ALL MONUMENTS ARE OF THE CHARACTER AND OCCUPY THE POSITIONS INDICATED, AND THAT SAID MONUMENTS ARE SUFFICIENT TO ENABLE THE SURVEY TO BE RETRACED.

RECORDER'S STATEMENT

DATED: 8-14-92

ANDREW Y. OROSCO, L.S. 5491 (LIC. EXP.  $9-30 \angle 92$ )



SHEET 1 OF 10 SHEETS

ALM. IN BOOK DAY OF AUGUST 1992, AT

8/ AT THE REQUEST OF THE CITY CLERK.

Kuntley

SUBDIVISION GUARANTEE: /CHIZAGO TITLE COMPANY

WILLIAM E, CONERLY, COUNTY RECORDER

#### CITY CLERK'S CERTIFICATE

RESOLVED: THAT THIS MAP CONSISTING OF TEN (10) SHEETS BE, AND THE SAME IS HEREBY ACCEPTED AS, THE FINAL MAP OF PARCEL MAP NO. 26301, AND THE STREETS AND EASEMENTS ARE HEREBY ACCEPTED AS PUBLIC STREETS AND EASEMENTS, AND THE CITY CLERK IS HEREBY AUTHORIZED AND DIRECTED TO ATTEST SAID MAP BY SIGNING HER NAME THERETO AS CITY CLERK OF THE CITY OF RIVERSIDE, STATE OF CALIFORNIA, AND AFFIX THE OFFICIAL SEAL OF SAID CITY THERETO.

I HEREBY CERTIFY THAT THE FORGOING RESOLUTION WAS ACCEPTED BY THE MAYOR AND COUNCIL OF THE CITY OF RIVERSIDE THIS 18 DAYONATED 1992.

KAREN E. LINDQUIST, CITY CLERK CITY OF RIVERSIDE, CALIFORNIA

## CITY TREASURER'S CERTIFICATE

I HEREBY CERTIFY THAT ACCORDING TO THE RECORDS OF THIS OFFICE AS OF THIS DATE, THE REAL PROPERTY SHOWN ON THIS MAP IS NOT SUBJECT TO ANY SPECIAL ASSESSMENTS, BONDS AND/OR LIENS WHICH HAVE NOT BEEN PAID IN FULL. THIS CERTIFICATE DOES NOT INCLUDE ANY SPECIAL ASSESSMENTS. THE BONDS OF WHICH HAVE NOT BECOME A LIEN UPON SAID PROPERTY.

### TAX COLLECTOR'S STATEMENT

I HEREBY STATE THAT ACCORDING TO THE RECORDS OF THIS OFFICE, AS OF THIS DATE, THERE ARE NO LIENS AGAINST THE PROPERTY SHOWN ON THE WITHIN MAP FOR UNPAID STATE, COUNTY, MUNICIPAL OR LOCAL TAXES OR SPECIAL ASSESSMENTS COLLECTED AS TAXES, EXCEPT TAXES OR SPECIAL ASSESSMENTS COLLECTED AS TAXES NOW A LIEN BUT NOT YET PAYABLE, WHICH ARE ESTIMATED TO BE \$ 157,000,000 This CARTIFICATION EXCLUDES AND

BUPPIEMENTAL TAX A SOCS & MENT NOT YET EXTENDED.

DATED: (Legist 18 1992. R. WAYNE WATTS, COUNTY TAX COLLECTOR

#### TAX BOND STATEMENT

I HEREBY STATE THAT A BOND IN THE SUM OF \$157,600,00 HAS BEEN EXECUTED AND FILED WITH THE BOARD OF SUPERVISORS OF THE COUNTY OF RIVERSIDE, CALIFORNIA, CONDITIONED UPON THE PAYMENT OF ALL TAXES, STATE, COUNTY, MUNICIPAL OR LOCAL AND ALL SPECIAL ASSESSMENTS COLLECTED AS TAXES WHICH AT THE TIME OF FILING OF THIS MAP WITH THE COUNTY RECORDER ARE A LIEN AGAINST SAID PROPERTY, BUT NOT YET PAYABLE, AND SAID BOND HAS BEEN DULY APPROVED BY SAID BOARD OF SUPERVISORS.

DATED:

CASH TAX BOND R. WAYNE WATTS, COUNTY TAX COLLECTOR

GERALD A. MALONEY CLERK OF THE BOARD OF SUPERVISORS

DEPUTY

#### WE HEREBY STATE THAT WE ARE THE OWNERS OF OR HAVE SOME RIGHT. TITLE OR INTEREST IN THE LAND INCLUDED WITHIN THE SUBDIVISION SHOWN HEREON; THAT WE ARE THE ONLY PERSONS WHOSE CONSENT IS NECESSARY TO PASS A CLEAR TITLE TO SAID LAND; AND THAT WE CONSENT TO THE PREPARATION AND RECORDATION OF THIS PARCEL MAP AS SHOWN WITHIN THE DISTINCTIVE BORDER LINE. WE HEREBY DEDICATE TO PUBLIC USE FOR STREET AND PUBLIC UTILITY PURPOSES, LOTS "A', "B", "C" AND "D". WE HEREBY DEDICATE TO THE CITY OF RIVERSIDE THE FOLLOWING EASEMENTS, ALL AS SHOWN ON SAID MAP: THE EASEMENT FOR STORM DRAIN AND WATERLINE FACILITIES: THE EASEMENT FOR WATERLINE FACILITIES: THE EASEMENTS FOR STORM DRAIN FACILITIES; THE EASEMENT FOR SANITARY SEWER FACILITIES; THE EASEMENTS FOR SIDEWALKS, LANDSCAPING AND PUBLIC UTILITIES; THE EASEMENT FOR PUBLIC UTILITIES; THE EASEMENTS FOR SIDEWALKS AND LANDSCAPING; THE EASEMENT FOR SLOPE PURPOSES; AND THE EASEMENT FOR WATER CANAL FACILITIES; THE EASEMENTS FOR ELECTRICAL FACILITIES.

BIRTCHER RIVERSIDE MARKETPLACE PARTNERS, LTD., A CALIFORNIA LIMITED PARTNERSHIP

BIRTCHER RIVERSIDE MARKETPLACE, INC., A CALIFORNIA CORPORATION

ROBERT M. CAMPBELL. PRESIDENT

MICHAEL H. VOSS, EXECUTIVE VICE PRESIDENT

ROBERT A. SLAMAL AND LESLIE ANN SLAMAL, HUSBAND AND WIFE

Mund

OWNER'S STATEMENT

THOMAS M. SLAMAL AND MARILYN M. SLAMAL, TRUSTEES OF THE SLAMAL

FAMILY TRUST DATES 10/16/91. Thomas Mr. Slama THOMAS M. SLAMAL, TRUSTEE

Jamas SLAMAL, TRUSTEE

RIVERSIDE REDEVELOPMENT AGENCY, A BODY POLITIC

ROBERT C. WALES EXECUTIVE DIRECTOR

**BENEFICIARY** 

THE TOKAI BANK, LTD. LOS ANGELES AGENCY, \_\_\_ BENEFICIARY UNDER DEED OF TRUST

RECORDED DECEMBER 26, 1990, AS INSTRUMENT NO. 464828, O.R., RIV. CO.

K HIRATA MANAGER

PRINT NAME AND TITLE

PRINT NAME AND TITLE

### BENEFICIARY

RICHARD L. BAILEY AND MARY L. BAILEY BENEFICIARIES UNDER DEED OF TRUST RECORDED MARCH 23, 1984 AS INSTRUMENT NO. 63882, O.R., RIV. CO.

**BENEFICIARY** 

CITY OF RIVERSIDE, A MUNICIPAL CORPORATION, BENEFICIARY UNDER DEED OF TRUST RECORDED 7-10-92 AS INST. NO. 255700 O.R., RIV. CO.

KAREN E. LINDQUIST, CITY CLERK



NOTE: SEE SHEET 10 FOR NOTARY ACKNOWLEDGEMENTS AND SHEET 2 FOR SIGNATURE OMISSIONS AND EASEMENT CERTIFICATES.

SHEET 2 OF 10 SHEETS

IN THE CITY OF RIVERSIDE.

COUNTY OF RIVERSIDE, STATE OF CALIFORNIA.

## PARCEL MAP NO. 26301

BEING A SUBDIVISION OF BLOCKS 4, 10, 11 AND 12 AND A PORTION OF BLOCKS 6, 7 AND 13, IN RANGE 1, AND A PORTION OF BLOCKS 5, 6, 8 AND 10, IN RANGE 2 OF THE TOWN OF RIVERSIDE, AS SHOWN BY A MAP FILED IN BOOK 7, PAGE 17 OF MAPS, RECORDS OF SAN BERNARDINO COUNTY, CALIFORNIA, LOT 10 AND A PORTION OF LOTS 8, 9 AND 11 OF D.C. TWOGOOD'S SUBDIVISION AS SHOWN BY A MAP FILED IN BOOK 5, PAGE 61 OF MAPS, RECORDS OF SAN BERNARDINO COUNTY, CALIFORNIA, LOTS 9, 10 AND 12 AND A PORTION OF LOTS 1, 2, 8 AND 11 OF MULBERRY HILL TRACT AS SHOWN BY A MAP FILED IN BOOK 10, PAGE 98 OF MAPS, RECORDS OF RIVERSIDE COUNTY, CALIFORNIA, LOT 2 AND A PORTION OF LOT 1 OF P.T. EVANS SUBDIVISION OF THE EAST HALF OF BLOCK 10, RANGE 2, AS SHOWN BY A MAP FILED IN BOOK 5, PAGE 134 OF MAPS, RECORDS OF RIVERSIDE COUNTY, CALIFORNIA, A PORTION OF THE RIVERSIDE FRUIT COMPANY'S SUBDIVISION OF BLOCK 8 RANGE 1 AND BLOCK 9 RANGE 1 AS SHOWN BY A MAP FILED IN BOOK 5, PAGE 24 OF MAPS, RECORDS OF SAN BERNARDINO COUNTY, CALIFORNIA, THE H. JARECKI RESUBDIVISION OF BLOCK 5, RANGE 1, AS SHOWN BY A MAP FILED IN BOOK 5, PAGE 63 OF MAPS, RECORDS OF SAN BERNARDINO COUNTY, CALIFORNIA, AND A PORTION OF HEMIT'S SUBDIVISION OF BLOCK 3 OF RANGE 1 AS SHOWN BY A MAP FILED IN BOOK 3, PAGE 9 OF MAPS, RECORDS OF RIVERSIDE COUNTY, CALIFORNIA, TOGETHER WITH PORTIONS OF FOURTH STREET, FIFTH STREET, SIXTH STREET, NINTH STREET, TENTH STREET, ELEVENTH STREET, TWELFTH STREET, THIRTEENTH STREET, VINE STREET, SALT LAKE AVENUE, SUBWAY STREET, SANTA FE AVENUE AND CERTAIN ALLEYS, ALL AS VACATED BY THE CITY OF RIVERSIDE.

PSOMAS AND ASSOCIATES RIVERSIDE, CALIFORNIA

JANUARY. 1992

THE STATE OF CALIFORNIA, OWNER OF AN EASEMENT FOR HIGHWAY SLOPES PER INST. NO. 44314, REC. 5-22-59, O.R., RIV. CO. RELINQUISHED TO THE CITY OF RIVERSIDE.

SOUTHERN CALIFORNIA COLONY CORPORATION, OWNER OF AN EASEMENT FOR WATER DITCHES AND INCIDENTAL PURPOSES PER BOOK L, PAGE 496, DEEDS, SAN BERNARDINO CO. SAID EASEMENT CANNOT BE LOCATED FROM RECORD.

ALVENLINA I. CROM, OWNER OF MINERAL RIGHTS PER INST. NO. 128894, REC. 12-24-70, O.R., RIV. CO.

UNION PACIFIC LAND RESOURSES CORPORATION, OWNER OF MINERAL RIGHTS PER INST. NO. 66059, REC. 4-3-79, INST. NOS. 199182, 199183 AND 199184, REC. 7-13-87, AND INST. NO. 201115, REC. 7-14-87, ALL O.R., RIV. CO.

3-20-62, 2381/203, AND 2381/214, ALL O.R., RIV. CO.

LOS ANGELES AND SALT LAKE RAILROAD COMPANY, OWNER OF MINERAL RIGHTS PER INST. NO. 28851, REC. 4-24-56, INST. NO. 278, REC. 10-2-46, INST. NO. 30, REC. 9-1-39, INST. NO. 77021, REC. 9-8-61, 2381/203, 2381/214, 613/257 AND 614/218, ALL O.R., RIV. CO.

LAS VEGAS LAND AND WATER COMPANY, OWNER OF MINERAL RIGHTS PER 2429/310 O.R., RIV. CO.

#### UTILITIES CERTIFICATE

#### I HEREBY CERTIFY AS FOLLOWS:

#### WATER FACILITIES

THE SUBDIVIDER NAMED ON THIS MAP HAS DEPOSITED WITH THE CITY OF RIVERSIDE PUBLIC UTILITIES DEPARTMENT SUFFICIENT FUNDS OR MADE THE REQUIRED ARRANGEMENTS AND PROVISIONS FOR THE INSTALLATION OF WATER FACILITIES NECESSARY TO PROVIDE SERVICE TO ALL PARCELS AS SHOWN ON THIS MAP.

### ELECTRIC FACILITIES

THE SUBDIVIDER HAS NOT INSTALLED ELECTRIC FACILITIES, HAS NOT DEPOSITED FEES NOR MADE ARRANGEMENTS AND PROVISIONS FOR INSTALLATION OF ELECTRIC FACILITIES NECESSARY TO PROVIDE SERVICE TO ALL PARCELS AS SHOWN ON THIS MAP.

#### EASEMENTS

ALL PUBLIC UTILITY EASEMENTS SHOWN ARE SUFFICIENT FOR ALL REQUIREMENTS OF THE WATER AND ELECTRIC DIVISIONS OF THE DEPARTMENT OF PUBLIC UTILITIES OF THE CITY OF RIVERSIDE.

> BILL D. CARNAHAN DIRECTOR OF PUBLIC UTILITIES

DATED: AUG 17, 1992

#### SIGNATURE OMISSIONS (CONT.)

UNION PACIFIC RAILROAD COMPANY, OWNER OF MINERAL RIGHTS PER INST. NO 25240, REC.

#### UTILITY EASEMENTS CERTIFICATE

THE CITY OF RIVERSIDE, BEING THE OWNER OF THE FOLLOWING DESCRIBED EASEMENTS, HEREBY CONSENTS TO THE MAKING AND FILING OF THE ANNEXED FINAL MAP:

EASEMENTS FOR: 1 ELECTRICAL ENERGY TRANSMISSION AND DISTRIBUTION FACILITIES; WATERLINE FACILITIES; AND PUBLIC UTILITIES

AS RESERVED PER RESOLUTION NO. 17870, RECORDED \$\(\begin{align\*}
\text{AS /18/92, 1992, AS INSTRUMENT}
\end{align\* NO. 308 502, O.R., RIV. CO.

EASEMENTS FOR: 4 ELECTRICAL ENERGY TRANSMISSION AND DISTRIBUTION FACILITIES; WATERLINE FACILITIES; AND PUBLIC UTILITIES

AS RESERVED PER RESOLUTION NO. 17871, RECORDED 8-18-92, 1992, AS INSTRUMENT NO. 308503, O.R., RIV. CO.

EASEMENTS FOR: TELECTRICAL ENERGY TRANSMISSION AND DISTRIBUTION FACILITIES; WATERLINE FACILITIES; AND PUBLIC UTILITIES

AS RESERVED PER RESOLUTION NO. 17872, RECORDED 8-18-92, 1992, AS INSTRUMENT NO. 308564, O.R., RIV. CO.

EASEMENTS FOR: 10 ELECTRICAL ENERGY TRANSMISSION AND DISTRIBUTION FACILITIES; WATERLINE FACILITIES; AND PUBLIC UTILITIES

AS RESERVED PER RESOLUTION NO. 17873, RECORDED <u>8-18-92</u>, 1992, AS INSTRUMENT NO. 308505, O.R., RIV. CO.

EASEMENTS FOR PUBLIC UTILITIES AS RESERVED PER DEED. RECORDED August 20 1992, AS INSTRUMENT NO. 311381, O.R., RIV. CO.

EASEMENT FOR WATERLINE FACILITIES RESERVED PER ORDINANCE NO. 4394, RECORDED APRIL 11, 1977 AS INSTRUMENT NO. 60985. O.R., RIV. CO.

EASEMENT FOR PUBLIC UTILITIES FACILITIES RECORDED DECEMBER 18, 1970 AS

INSTRUMENT NO. 127141, O.R., RIV. CO. EASEMENT FOR PUBLIC UTILITIES FACILITIES RECORDED FEBRUARY 26, 1971 AS INSTRUMENT NO. 19208, O.R., RIV. CO.

EASEMENT FOR PUBLIC UTILITIES AS RESERVED PER RESOLUTION NO. 8842, RECORDED MARCH 10, 1960 AS INSTRUMENT NO. 21628 IN BOOK 2652, PAGE 210, O.R., RIV. CO.

EASEMENT FOR CONDUITS, WIRES AND EQUIPMENT AS RESERVED PER RESOLUTION ON FILE IN VOLUME 11, PAGES 180 AND 181, RECORDS OF THE CITY COUNCIL.

19 EASEMENT FOR PUBLIC UTILITIES PER 2652/211, O.R. RIV. CO.

RIGHT OF WAY FOR IRRIGATING DITCHES, FLUMES, PIPES OR OTHER CONDUITS AS RESERVED BY THE RIVERSIDE WATER COMPANY PER 729/379, DEEDS, RIV. CO.

RIGHT OF WAY FOR IRRIGATING DITCHES, FLUMES, PIPES OR OTHER CONDUITS AS RESERVED BY THE RIVERSIDE WATER COMPANY PER 598/379, DEEDS, RIV. CO.

EASEMENT FOR WATER PIPES, DITCHES, FLUMES AND CONDUITS FOR IRRIGATION AND DOMESTIC USE PER 45/198 DEEDS, S.B. CO. CANNOT BE LOCATED FROM THE RECORD.

RIGHTS OF WAY FOR ALL WATER PIPES. DITCHES AND OTHER CONDUITS THAT MAY BE REQUIRED FOR IRRIGATION AND OTHER PURPOSES AS RESERVED TO THE RIVERSIDE WATER COMPANY. THE RIVERSIDE LAND AND IRRIGATION COMPANY AND THE RIVERSIDE CANAL COMPANY. SAID RIGHTS OF WAY ARE BLANKET IN NATURE.

BILL D. CARNAHAN

3

EASEMENTS FOR THE FOLLOWING PURPOSES HAVE BEEN RESERVED BY THE CITY OF RIVERSIDE PER RESOLUTION NO. 17870, RECORDED 8-18-02, 1992, AS INSTRUMENT NO. 208502, O.R., RIV. CO.: 1 PUBLIC UTILITIES: STORM DRAIN FACILITIES; SANITARY SEWER FACILITIES;

PURSUANT TO SECTION 66436 OF THE SUBDIVISION MAP ACT, THE SIGNATURES OF

THE FOLLOWING OWNERS OF EASEMENTS AND/OR INTERESTS HAVE BEEN OMITTED:

SIDEWALKS AND LANDSCAPING: NATURAL GAS DISTRIBUTION FACILITIES;

THE CITY OF RIVERSIDE, OWNER OF THE FOLLOWING:

SIGNATURE OMISSIONS

AERIAL AND UNDERGROUND TELEPHONE, TELEGRAPH AND COMMUNICATION FACILITIES; AND

CABLE TELEVISION DISTRIBUTION FACILITIES.

EASEMENTS FOR THE FOLLOWING PURPOSES HAVE BEEN RESERVED BY THE CITY OF RIVERSIDE PER RESOLUTION NO. 17871, RECORDED 8-18-92, 1992, AS INSTRUMENT NO. 308 503 , O.R., RIV. CO.:

PUBLIC UTILITIES, STORM DRAIN FACILITIES, SANITARY SEWER FACILITIES AND SIDEWALKS AND LANDSCAPING;

NATURAL GAS DISTRIBUTION FACILITIES; AND

AERIAL AND UNDERGROUND TELEPHONE, TELEGRAPH AND COMMUNICATION

EASEMENTS FOR THE FOLLOWING PURPOSES HAVE BEEN RESERVED BY THE CITY OF RIVERSIDE PER RESOLUTION NO. 17872, RECORDED 8-12-02 1992, AS INSTRUMENT NO. 308504, O.R., RIV. CO.:

PUBLIC UTILITIES, STORM DRAIN FACILITIES, SANITARY SEWER FACILITIES AND SIDEWALKS AND LANDSCAPING;

NATURAL GAS DISTRIBUTION FACILITIES;

AERIAL AND UNDERGROUND TELEPHONE, TELEGRAPH AND COMMUNICATION FACILITIES; AND

STORM DRAIN FACILITIES.

EASEMENTS FOR THE FOLLOWING PURPOSES HAVE BEEN RESERVED BY THE CITY OF RIVERSIDE PER RESOLUTION NO. 17873, RECORDED 8-18-92, AS INSTRUMENT NO. 308 505, O.R., RIV. CO.:

PUBLIC UTILITIES, STORM DRAIN FACILITIES, SANITARY SEWER FACILITIES AND SIDEWALKS AND LANDSCAPING:

NATURAL GAS DISTRIBUTION AND SANITARY SEWER FACILITIES;

CABLE TELEVISION DISTRIBUTION FACILITIES.

EASEMENTS FOR THE FOLLOWING PURPOSES HAVE BEEN RESERVED BY THE CITY OF RIVERSIDE PER DEED, RECORDED August 20, 1992, AS INSTRUMENT NO. 311381 O.R., RIV. CO.:

18 PUBLIC UTILITIES;

STORM DRAIN FACILITIES;

SIDEWALKS AND LANDSCAPING; AND

28851 AND 28852, REC. 4-24-56, O.R., RIV. CO.

SLOPE PURPOSES.

EASEMENT FOR PUBLIC UTILITIES FACILITIES REC. 12-18-70, INST. NO. 127141, O.R., RIV. CO.

EASEMENT FOR PUBLIC UTILITIES FACILITIES (AERIAL ONLY) REC. 2-26-71, INST. NO. 19208, O.R., RIV. CO.

EASEMENT FOR PUBLIC SEWER REC. 3-26-1902. BK. 147/81. DEEDS. RIV. CO.

EASEMENT FOR STORM WATER DRAIN PER RES. NO. 3241, REC. 1-20-39, INST. NO. 1795, BK. 405/90, O.R., RIV. CO.

EASEMENT FOR SANITARY SEWERS, STORM DRAINS AND PUBLIC UTILITIES PER RES. NO. 8842, REC. 3-10-60, INST. NO. 21628, BK. 2652/210, O.R., RIV. CO.

RIGHT TO LAY SEWER PIPES PER RES. ON FILE IN VOLUME 11, PAGES 180

AND 181, RECORDS OF THE CITY COUNCIL. EASEMENT FOR PUBLIC UTILITIES, STORM DRAINS AND SEWERS PER 1403/398,

O.R. RIV. CO. AN UNRECORDED EASEMENT FOR A 42-INCH STORM DRAIN AS DISCLOSED PER INST. NOS.

EASEMENT FOR SEWERS PER 170/381, DEEDS, RIV. CO. SAID EASEMENT CANNOT BE PLOTTED FROM RECORD.

PM.B.

PM.B.

9

SURVEYOR'S NOTES

THIS SUBDIVISION CONTAINS 32.048 ACRES.

UNLESS OTHERWISE NOTED.

905014, UNLESS OTHERWISE NOTED.

[\_\_] INDICATES RECORD DATA PER R.S. 72/51.

INDICATES FOUND MONUMENTS AS NOTED.

THE BASIS OF BEARINGS IS THE CENTERLINE OF OLIVE STREET (VACATED)

BEING NORTH 28°54'50" EAST AS SHOWN ON A MAP FILED IN BOOK 72, PAGE 51 OF RECORD OF SURVEYS OF RIVERSIDE COUNTY, CALIFORNIA.

ALL DISTANCES ARE MEASURED IN FEET AND DECIMAL PARTS THEREOF.

O INDICATES SET 1" O.D. X 18" I.P. TAGGED L.S. 5491, FLUSH,

(\_\_\_) INDICATES RECORD DATA PER CALIF. DEPT. OF TRANS. RIGHT OF

WAY MAP NOS. 417095, 419061, 415601, 415602, 415603 AND

IN THE CITY OF RIVERSIDE,
COUNTY OF RIVERSIDE, STATE OF CALIFORNIA.

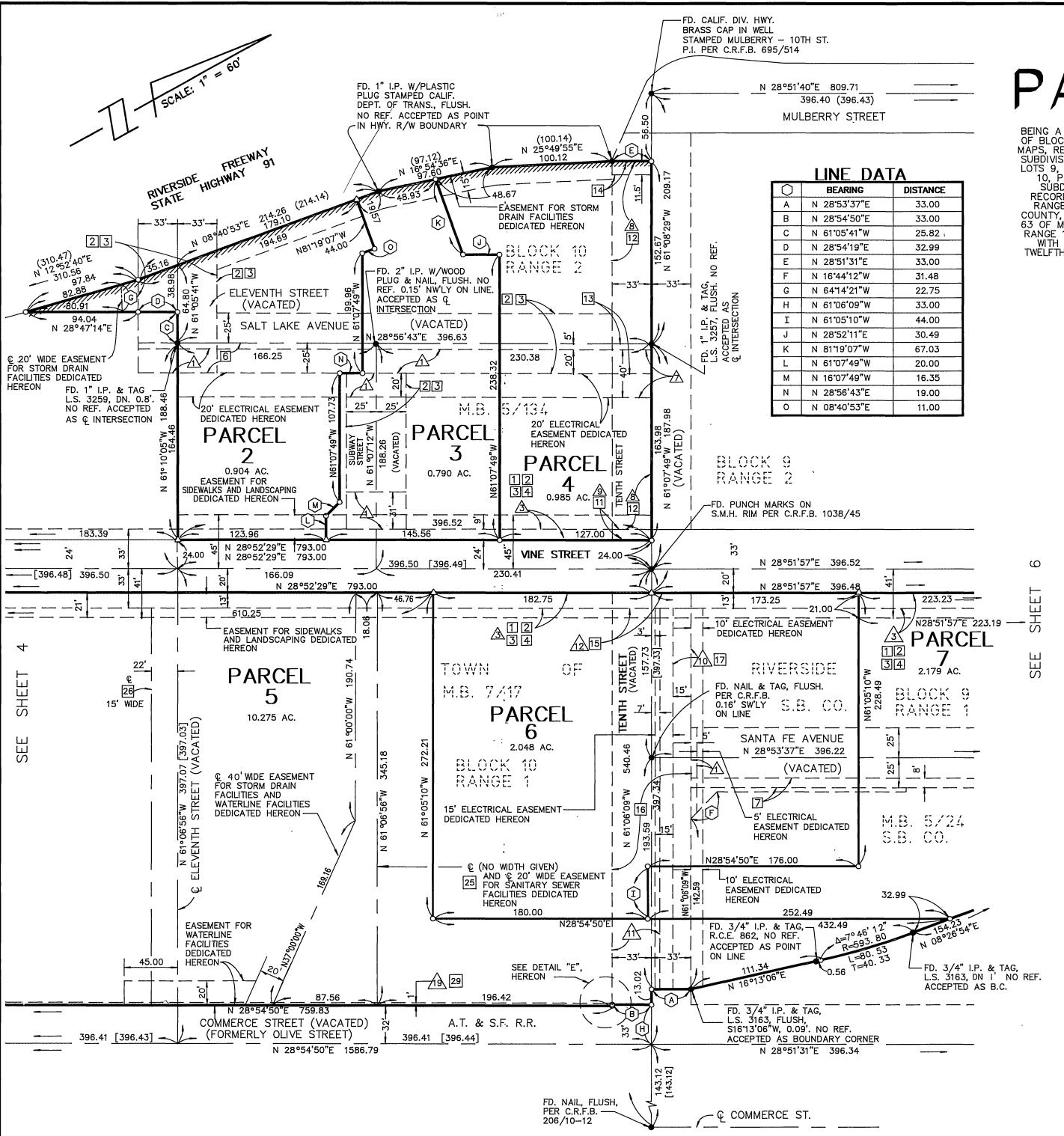
# PARCEL MAP NO. 26301

BEING A SUBDIVISION OF BLOCKS 4, 10, 11 AND 12 AND A PORTION OF BLOCKS 6, 7 AND 13, IN RANGE 1, AND A PORTION OF BLOCKS 5, 6, 8 AND 10, IN RANGE 2 OF THE TOWN OF RIVERSIDE, AS SHOWN BY A MAP FILED IN BOOK 7, PAGE 17 OF MAPS, RECORDS OF SAN BERNARDINO COUNTY, CALIFORNIA, LOT 10 AND A PORTION OF LOTS 8, 9 AND 11 OF D.C. TWOGOOD'S SUBDIVISION AS SHOWN BY A MAP FILED IN BOOK 5, PAGE 61 OF MAPS, RECORDS OF SAN BERNARDINO COUNTY, CALIFORNIA, LOTS 9, 10 AND 12 AND A PORTION OF LOTS 1, 2, 8 AND 11 OF MULBERRY HILL TRACT AS SHOWN BY A MAP FILED IN BOOK 10, PAGE 98 OF MAPS, RECORDS OF RIVERSIDE COUNTY, CALIFORNIA, LOT 2 AND A PORTION OF LOT 1 OF P.T. EVAN'S SUBDIVISION OF THE EAST HALF OF BLOCK 10, RANGE 2, AS SHOWN BY A MAP FILED IN BOOK 5, PAGE 134 OF MAPS, RECORDS OF RIVERSIDE COUNTY, CALIFORNIA, A PORTION OF THE RIVERSIDE FRUIT COMPANY'S SUBDIVISION OF BLOCK 8 RANGE 1 AND BLOCK 9 RANGE 1 AS SHOWN BY A MAP FILED IN BOOK 5, PAGE 24 OF MAPS, RECORDS OF SAN BERNARDINO COUNTY, CALIFORNIA, THE H. JARECKI RESUBDIVISION OF BLOCK 5, RANGE 1, AS SHOWN BY A MAP FILED IN BOOK 3 OF RANGE 1 AS SHOWN BY A MAP FILED IN BOOK 3, PAGE 9 OF MAPS, RECORDS OF RIVERSIDE COUNTY, CALIFORNIA, TOGETHER WITH PORTIONS OF FOURTH STREET, FIFTH STREET, SIXTH STREET, NINTH STREET, TENTH STREET, ELEVENTH STREET, TWELFTH STREET, THIRTEENTH STREET, VINE STREET, SALT LAKE AVENUE, SUBWAY STREET, SANTA FE AVENUE AND CERTAIN ALLEYS, ALL AS VACATED BY THE CITY OF RIVERSIDE.

	LINE DA	_	
$\Box$	BEARING	DISTANCE	7
Α	N 61°07'48"W	61.90	
В	N 26'59'36"E	10.01	,
С	N 28'51'40"E	38.74	
D	N 61°07'22"W	56.27	
E	N 15°40'57"E	16.43	(16.43)
F	N 61°08'45"W	30.88	
G	N 28°54'35"E	12.00	
Н	N 61'08'20"W	13.00	
1	N 61°06'27"W	143.00	
J	N 28'52'12"E	33.19	
K	N 85'44'24"E	54.40	

SHEET 4 OF 10 SHEETS

<\_\_> INDICATES RECORD DATA PER R.S. 36/8. INDICATES ACCESS RIGHTS RESTRICTED PER 1740/457 AND 1751/58 PSOMAS AND ASSOCIATES JANUARY. 1992 BOTH OF DEEDS, RIV. CO., 1545/563, 1546/22, 1547/307, 1586/427, INST. NO. 7858, REC. 2-17-54, INST. NO. 14847, REC. 3-25-54, RIVERSIDE, CALIFORNIA FD. TAG, RCE 9876, FLUSH IN CONC. FOOTING NO REF.-INST. NO. 101242, REC. 11-27-59, INST. NO. 53043, REC. 11-5-53, INST. NO. 3231, REC. 1-21-54, AND INST. NO. 85655, REC. 10-3-60, FD. 1" I.P. W/PLASTIC PLUG STAMPED CALIF. ALL O.R., RIV. CO. DEPT. OF TRANS., FLUSH INDICATES EASEMENT AS DESCRIBED BELOW AND MORE FULLY IN NO REF. ACCEPTED AS POINT  $\triangle$  THE UTILITY EASEMENTS STATEMENT ON SHEET 1. IN HWY. R/W BOUNDARY 1 ELECTRICAL ENERGY 2 WATERLINE 3 PUBLIC UTILITIES FD. CALIF. DIV. HWY. BRASS CAP STAMPED C 12TH, WATERLINE 15 PUBLIC UTILITIES 16 PUBLIC UTILITIES FLUSH, NO. REF. ACCEPTED 실호 FD. 1" I.P. W/PLASTIC AS POINT ON LINE PLUG STAMPÉD CALIF. PUBLIC UTILITIES 20 DITCHES, FLUMES, PIPES 21 DITCHES, FLUMES, PIPES SEE DETAIL N 17° 55'34"E 275.61 (275.51)
"A" SHEET 3 209.60 SEE DETAIL "C" PLUG STAMPED CALIF. DEPT. OF TRANS., FLUSH. N 19 044' 42"E N 19 044'42"E 170.15 DEPT. OF TRANS., UP NO REF. ACCEPTED AS POINT INDICATES EASEMENT AS DESCRIBED BELOW AND MORE FULLY IN FREEWAY 0.4', NO REF. -売品 IN HWY. R/W BOUNDARY.-THE SIGNATURE OMISSIONS ON SHEET 2 20- 16-24 FD. 2x2 HUB, W/TAG RCE 9876, RIVERSIDE DN. I.O', NO REF. SEE DETAIL "B" 1 PUBLIC UTILITIES 2 STORM DRAIN 3 SANITARY SEWER N 19°44'42"E
N 19°44'42"E
35' ELECTRICAL
EASEMENT
DEDICATED HEREON L SHEET 3 - 30' ELECTRICAL 4 SIDEWALKS AND LANDSCAPING 23 PUBLIC UTILITIES EASEMENT DEDICATED HEREON 24 PUBLIC UTILITIES (AERIAL ONLY) EASEMENT FOR SIDEWALKS AND **3**34 29 PUBLIC UTILITES, SEWERS, STORM DRAINS LANDSCAPING DEDICATED HEREON FD. CALIF. DIV. OF **1** N28**'**51**'**17"E 92.63 FD. CHIS. MARKS ON N28\*52'29"E 213.09 HWY. GRASS CAP. S.M.H. RIM PER N28 51 17 E 107.39  $\Omega$ STAMPED C VINE ST., 1.454 AC. SET FLUSH. C.R.F.B. 841/36 FLUSH. NO. REF. ACCEPTED AS POINT & R.S. 36/8 183.39 213.09 107.72 FD. CALIF. DIV. OF HWY. BRASS CAP ليا N 28°52'29"E 793.00 92.04 ON LINE. N 26°56'44"E 180.10 STAMPED & VINE ST. PER R.S. 36/8, FLUSH N 28°51'17"E N 28°52'29"E 793.00 N 28°51'40"E \ 397.22 N 28°51'17"E 396.76 [396.78] 0 198.61 <199.07> 198.61 <198.00> 396.50 [396.48] VINE STREET 0.89 <0.90> عر 10.11 >33.00 N 28°52'29"E 793.00 N 28°51'40"E 159.88 N 28°51'17"E 396.76 610.25 11.00 N28'51'17"E N27,54'00"E 180.03 N28'51'40"E / 198.62 N28'51'17"E 125.12 FD. CHIS. MARKS ON EASEMENT FOR SIDEWALKS S.M.H. RIM PER AND LANDSCAPING DEDICATED HEREON 34 C.R.F.B. 224/23 26 RIVERSIDE 15' WIDE TOWN S.B. COUNTY BLOCK RANGE PARCEL STREET ED) BLOCK 13 ATED) 10.275 AC. RANGE 61°06'56" ELEVENT (VACA 10' ELECTRICAL EASEMENT DEDICATED HEREON **FOURTEENTH** °07'48"W <396.20> ىي ۲| - € 20' WIDE CANAL EASEMENT DEDICATED ➤ (VACATED) Z HEREON N 27°01'58"E 155.67 <155.09> -10' ELECTRICAL EASEMENT EASEMENT FOR WATERLINE DEDICATED HEREON —FD. 1" I.P. & TAG, L.S. 3163, PER FACILITIES DEDICATED SEE DETAIL "D' HEREON R.S. 72/51, FLUSH SHEET 3 <u>—19</u> 29 N 28°54'50"E 760.97 N 28°54'50"E 759.83 (VACATED) 396.80 [396.84] COMMERCE STREET (FORMERLY OLIVE ST.) 77' 397.17 396.41 [396.43] N 28°54'50"E 1586.79 FD. 1" I.P. & TAG, L.S. 3163 PER R.S. A.T. & S.F. R.R. - FD. 2 1/4" BRASS DISK FLUSH, 72/51, FLUSH STAMPED CALIF. DIV. OF HWY'S. PER CALTRANS F.B. 26162/83 E HOWARD AVE.



## PARCEL MAP NO. 26301

IN THE CITY OF RIVERSIDE, COUNTY OF RIVERSIDE, STATE OF CALIFORNIA.

BEING A SUBDIVISION OF BLOCKS 4, 10, 11 AND 12 AND A PORTION OF BLOCKS 6, 7 AND 13, IN RANGE 1, AND A PORTION OF BLOCKS 5, 6, 8 AND 10, IN RANGE 2 OF THE TOWN OF RIVERSIDE, AS SHOWN BY A MAP FILED IN BOOK 7, PAGE 17 OF MAPS, RECORDS OF SAN BERNARDINO COUNTY, CALIFORNIA, LOT 10 AND A PORTION OF LOTS 8, 9 AND 11 OF D.C. TWOGOOD'S SUBDIVISION AS SHOWN BY A MAP FILED IN BOOK 5, PAGE 61 OF MAPS, RECORDS OF SAN BERNARDINO COUNTY, CALIFORNIA, LOTS 9, 10 AND 12 AND A PORTION OF LOTS 1, 2, 8 AND 11 OF MULBERRY HILL TRACT AS SHOWN BY A MAP FILED IN BOOK 10, PAGE 98 OF MAPS, RECORDS OF RIVERSIDE COUNTY, CALIFORNIA, LOT 2 AND A PORTION OF LOT 1 OF P.T. EVANS SUBDIVISION OF THE EAST HALF OF BLOCK 10, RANGE 2, AS SHOWN BY A MAP FILED IN BOOK 5, PAGE 134 OF MAPS, RECORDS OF RIVERSIDE COUNTY, CALIFORNIA, A PORTION OF THE RIVERSIDE FRUIT COMPANY'S SUBDIVISION OF BLOCK 8 RANGE 1 AND BLOCK 9 RANGE 1 AS SHOWN BY A MAP FILED IN BOOK 5, PAGE 24 OF MAPS, RECORDS OF SAN BERNARDINO COUNTY, CALIFORNIA, THE H. JARECKI RESUBDIVISION OF BLOCK 5, RANGE 1, AS SHOWN BY A MAP FILED IN BOOK 5, PAGE COUNTY, CALIFORNIA, THE H. JARECKI RESUBDIVISION OF BLOCK 5, RANGE 1, AS SHOWN BY A MAP FILED IN BOOK 5, PAGE 63 OF MAPS, RECORDS OF SAN BERNARDINO COUNTY, CALIFORNIA, AND A PORTION OF HEWITT'S SUBDIVISION OF BLOCK 3 OF RANGE 1 AS SHOWN BY A MAP FILED IN BOOK 3, PAGE 9 OF MAPS, RECORDS OF RIVERSIDE COUNTY, CALIFORNIA, TOGETHER WITH PORTIONS OF FOURTH STREET, FIFTH STREET, SIXTH STREET, NINTH STREET, TENTH STREET, ELEVENTH STREET, TWELFTH STREET, THIRTEENTH STREET, VINE STREET, SALT LAKE AVENUE, SUBWAY STREET, SANTA FE AVENUE AND CERTAIN ALLEYS, ALL AS VACATED BY THE CITY OF RIVERSIDE.

> PSOMAS AND ASSOCIATES RIVERSIDE, CALIFORNIA

JANUARY, 1992

#### SURVEYOR'S NOTES

THE BASIS OF BEARINGS IS THE CENTERLINE OF OLIVE STREET (VACATED) BEING NORTH 28'54'50" EAST AS SHOWN ON A MAP FILED IN BOOK 72, PAGE 51 OF RECORD OF SURVEYS OF RIVERSIDE COUNTY, CALIFORNIA.

ALL DISTANCES ARE MEASURED IN FEET AND DECIMAL PARTS THEREOF.

THIS SUBDIVISION CONTAINS 32.048 ACRES.

- INDICATES FOUND MONUMENTS AS NOTED.
- INDICATES SET 1" O.D. X 18" I.P. TAGGED L.S. 5491, FLUSH, UNLESS OTHERWISE NOTED
- (\_\_\_) INDICATES RECORD DATA PER CALIF. DEPT. OF TRANS. RIGHT OF WAY MAP NOS. 417095, 419061, 415601, 415602, 415603 AND 905014, UNLESS OTHERWISE NOTED.
- [\_\_] INDICATES RECORD DATA PER R.S. 72/51.
- INDICATES ACCESS RIGHTS RESTRICTED PER 1740/457 AND 1751/58, BOTH OF DEEDS, RIV. CO., 1545/563, 1546/22, 1547/307, 1586/427, INST. NO. 7858, REC. 2-17-54, INST. NO. 14847, REC. 3-25-54, INST. NO. 101242, REC. 11-27-59, INST. NO. 53043, REC. 11-5-53, INST. NO. 3231, REC. 1-21-54, AND INST. NO. 85655, REC. 10-3-60, ALL O.R., RIV. CO.

INDICATES EASEMENT AS DESCRIBED BELOW AND MORE FULLY IN THE UTILITY EASEMENTS STATEMENT ON SHEET 1.

1\ ELECTRICAL ENERGY

/3\ PUBLIC UTILITIES

7\ ELECTRICAL ENERGY

8 WATERLINE 9 PUBLIC UTILITIES

10 ELECTRICAL ENERGY

12 PUBLIC UTILITIES 11 WATERLINE

19 PUBLIC UTILITIES

INDICATES EASEMENT AS DESCRIBED BELOW AND MORE FULLY IN THE SIGNATURE OMISSIONS ON SHEET 2

1 PUBLIC UTILITIES | 2 STORM DRAIN

3 SANITARY SEWER

4 SIDEWALKS AND LANDSCAPING 6 TELEPHONE 7 CABLE T.V.

12 GAS 13 TELEPHONE 14 STORM DRAIN

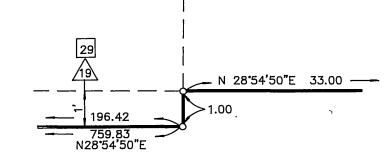
11 PUBLIC UTILITIES, STORM DRAIN, SEWER, SIDEWALKS, LANDSCAPING

15 PUBLIC UTILITIES, STORM DRAIN, SEWER, SIDEWALKS, LANDSCAPING

16 GAS AND SEWER 17 CABLE T.V. 25 SEWER

26 STORM DRAIN 29 PUBLIC UTILITIES, SEWERS, STORM DRAINS

INDICATES LEAD & TAG, LS 5491, SET FLUSH.



DETAIL "E" NO SCALE

SHEET 6 OF 10 SHEET

IN THE CITY OF RIVERSIDE, COUNTY OF RIVERSIDE, STATE OF CALIFORNIA.

LOCKS 4, 10, 11 AND 12 AND A PORTION OF BLOCKS 6, 7 AND 13, IN RANGE 1, AND A PORTION 0, IN RANGE 2 OF THE TOWN OF RIVERSIDE, AS SHOWN BY A MAP FILED IN BOOK 7, PAGE 17 OF ERNARDINO COUNTY, CALIFORNIA, LOT 10 AND A PORTION OF LOTS 8, 9 AND 11 OF D.C. TWOGOOD'S A MAP FILED IN BOOK 5, PAGE 61 OF MAPS, RECORDS OF SAN BERNARDINO COUNTY, CALIFORNIA, PORTION OF LOTS 1, 2, 8 AND 11 OF MULBERRY HILL TRACT AS SHOWN BY A MAP FILED IN BOOK RECORDS OF RIVERSIDE COUNTY, CALIFORNIA, LOT 2 AND A PORTION OF LOT 1 OF P.T. EVANS AST HALF OF BLOCK 10, RANGE 2, AS SHOWN BY A MAP FILED IN BOOK 5, PAGE 134 OF MAPS, COUNTY, CALIFORNIA, A PORTION OF THE RIVERSIDE FRUIT COMPANY'S SUBDIVISION OF BLOCK 8 RANGE 1 AS SHOWN BY A MAP FILED IN BOOK 5, PAGE 24 OF MAPS, RECORDS OF SAN BERNARDINO H. JARECKI RESUBDIVISION OF BLOCK 5, RANGE 1, AS SHOWN BY A MAP FILED IN BOOK 5, PAGE SAN BERNARDINO COUNTY, CALIFORNIA, AND A PORTION OF HEWITT'S SUBDIVISION OF BLOCK 3 OF MAP FILED IN BOOK 3, PAGE 9 OF MAPS, RECORDS OF RIVERSIDE COUNTY, CALIFORNIA, TOGETHER RTH STREET, FIFTH STREET, SIXTH STREET, NINTH STREET, ELEVENTH STREET, LEVENTH STREET, NITH STREET, VINE STREET, SALT LAKE AVENUE, SUBWAY STREET, SANTA FE AVENUE AND CERTAIN ALLEYS, ALL AS VACATED BY THE CITY OF RIVERSIDE.

PSOMAS AND ASSOCIATES RIVERSIDE, CALIFORNIA

JANUARY, 1992

#### SURVEYOR'S NOTES

THE BASIS OF BEARINGS IS THE CENTERLINE OF OLIVE STREET (VACATED) BEING NORTH 28'54'50" EAST AS SHOWN ON A MAP FILED IN BOOK 72, PAGE 51 OF RECORD OF SURVEYS OF RIVERSIDE COUNTY, CALIFORNIA. ALL DISTANCES ARE MEASURED IN FEET AND DECIMAL PARTS THEREOF.

THIS SUBDIVISION CONTAINS 32.048 ACRES.

- INDICATES FOUND MONUMENTS AS NOTED.
- o INDICATES SET 1" O.D. X 18" I.P. TAGGED L.S. 5491, FLUSH, UNLESS OTHERWISE NOTED
- (\_\_\_) INDICATES RECORD DATA PER CALIF. DEPT. OF TRANS. RIGHT OF WAY MAP NOS. 417095, 419061, 415601, 415602, 415603 AND 905014, UNLESS OTHERWISE NOTED.

INDICATES EASEMENT AS DESCRIBED BELOW AND MORE FULLY IN INDICATES EASEMENT AS DESCRIBED BELOW AND INTERPOLATION THE UTILITY EASEMENTS STATEMENT ON SHEET 1.

1 ELECTRICAL ENERGY 2 WATERLINE 3 PUBLIC UTILITIES

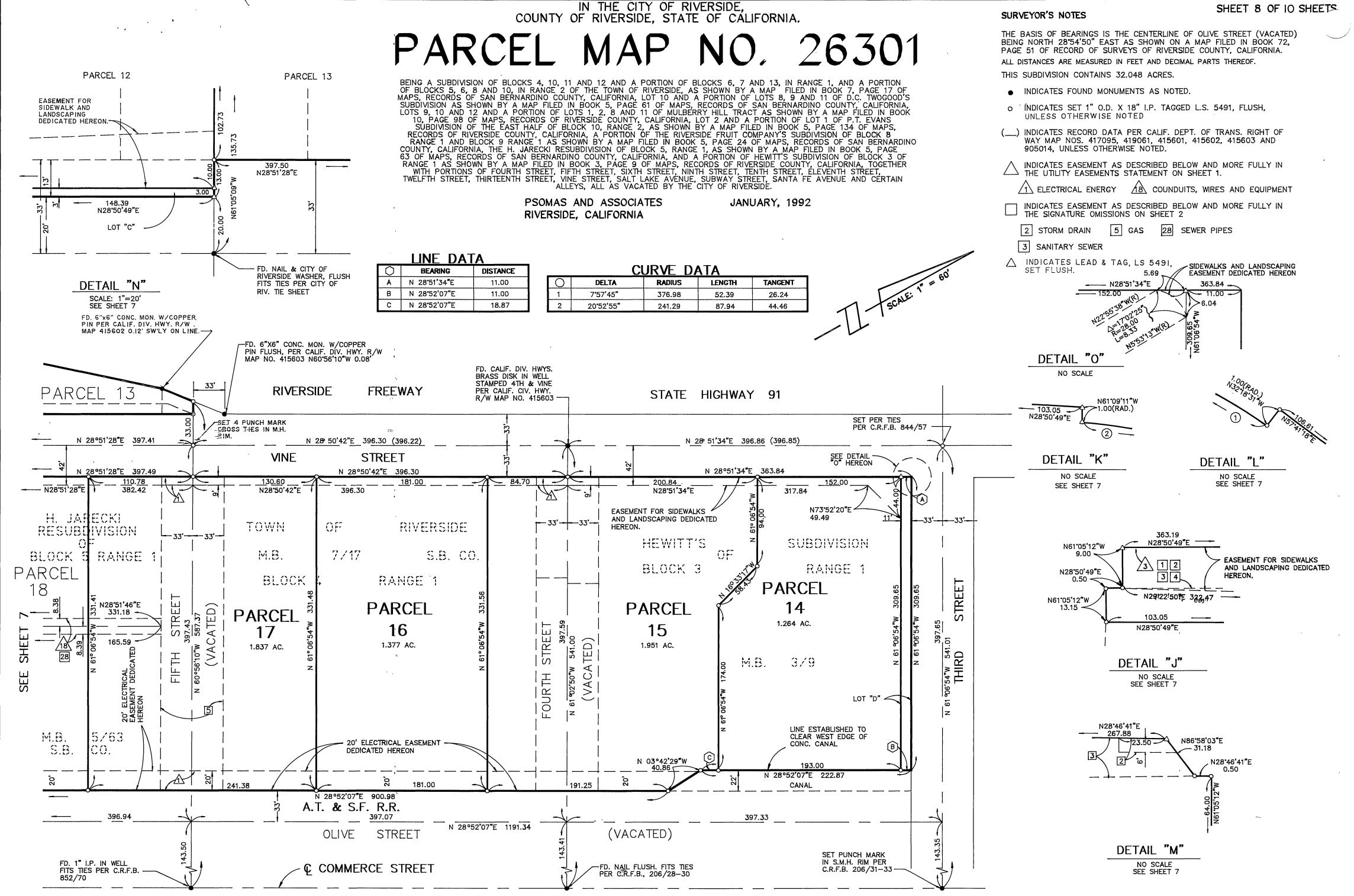
PUBLIC UTILITIES

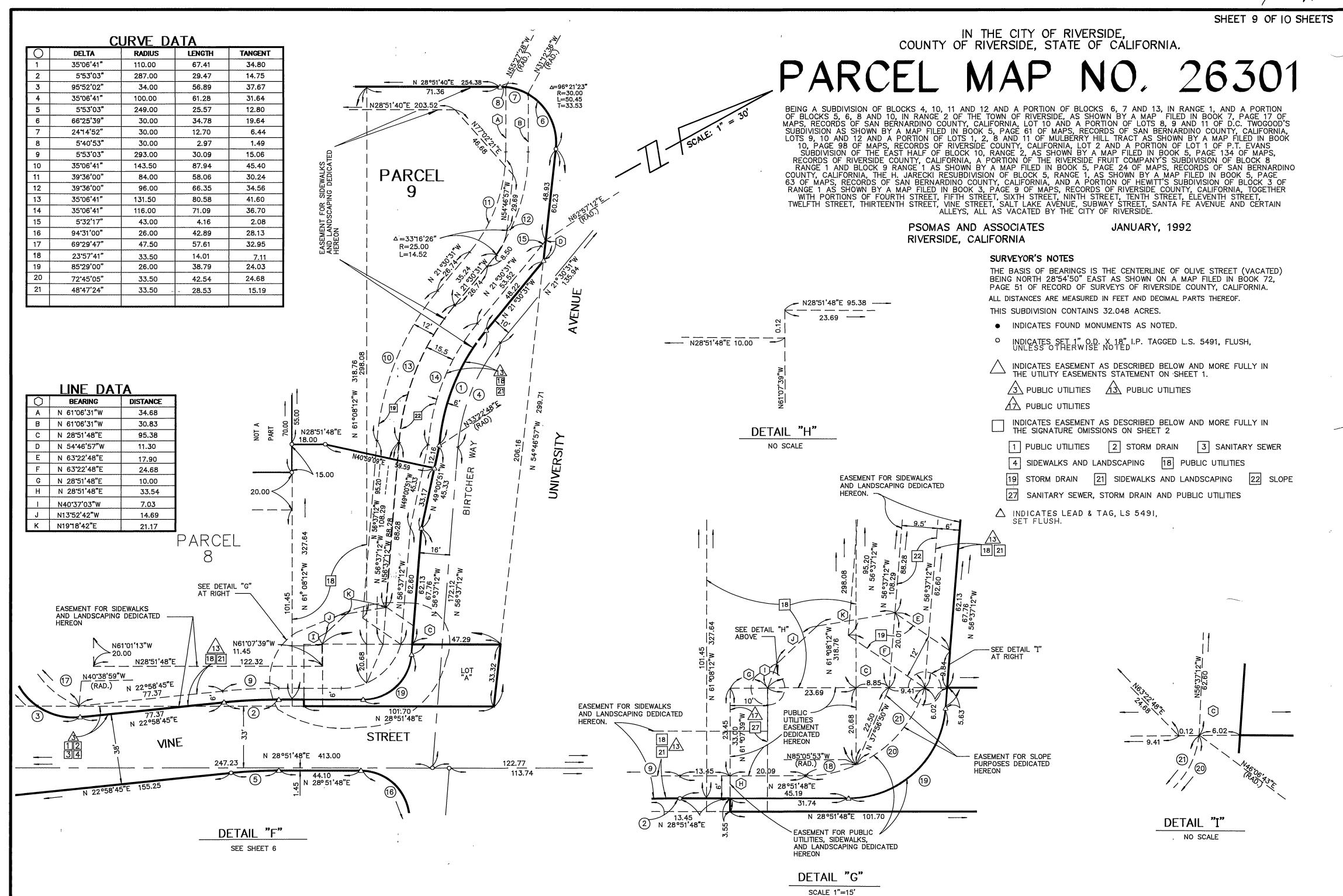
- INDICATES EASEMENT AS DESCRIBED BELOW AND MORE FULLY IN THE SIGNATURE OMISSIONS ON SHEET 2
  - 1 PUBLIC UTILITIES 2 STORM DRAIN 3 SANITARY SEWER
- 4 SIDEWALKS AND LANDSCAPING 5 GAS 7 CABLE T.V.
- 18 PUBLIC UTILITIES 19 STORM DRAIN 20 ACCESS
- 21 SIDEWALKS AND LANDSCAPING
- INDICATES LEAD & TAG, LS 5491, SET FLUSH.

**CURVE DATA** RADIUS LENGTH TANGENT 5'53'03" 251.00 12.90 5.53'03" 249.00 94°31'00" 26.00 95\*52'02" 34.00 37.67 40'20'05" 34.00 23.93 96'21'23" 50.45 33.53 35'06'41" 100.00 61.28 31.64 16'47'39" 150.00 90'00'53" 34.51 34.50 54.20 69'29'46" 47.50 57.61 32.95

FD. CALIF. DIV. HWY.————————————————————————————————————	EASEMENTS FOR SIDEWALKS AND LANDSCAPING DEDICATED HEREON. —7	FD. SPK. & C.E. WASHER PER C.R.F.B. LL 11-71, FLUSH.		
MULBERRY	N69 <sup>10</sup> '52"E (RAD.) N 28°51'40"E 809.71		7 60	
396.40 (396.43)	1		SCALE.	PARCE
20	N 28°51'40"E 254.38  N 28°51'40"E 257.13  N 28°51'40"E 253.13  N 28°51'40"E 203.53  N 28°51'4	71.36 6 9 9 9 9 9 9 9 9 9 9 9 9 9 9 9 9 9 9	EASEMENTS FOR SIDEWALKS AND LANDSCAPING DEDICATED HEREON.  07.268 M. 15.90019	BEING A SUBDIVISION OF BLO OF BLOCKS 5, 6, 8 AND 10, MAPS, RECORDS OF SAN BERI SUBDIVISION AS SHOWN BY A LOTS 9, 10 AND 12 AND A F 10, PAGE 98 OF MAPS, R SUBDIVISION OF THE EAS RECORDS OF RIVERSIDE COI RANGE 1 AND BLOCK 9 RA COUNTY, CALIFORNIA, THE H. 63 OF MAPS, RECORDS OF S RANGE 1 AS SHOWN BY A M WITH PORTIONS OF FOURT TWELFTH STREET, THIRTEENT
TOWN OF M.B. 7/17  FD. P.K. NAIL PER CITY—OF RIV. TIE SHEET, FLUSH.  VINE 3 34	79.05  79.05  151.04  20.00  46'  8.5' N 28°51'48"E  STREET  N 28°51'48"E 413.00	BIRTCHER WAY  LOZ. 12.12"  A 56 °37'12"W  HELEON.	TENDET 9  AVENUE 18  A	
N 28°51'57"E 396.52  N 28°51'57"E 396.48   223.23  N28'51'57"E 223.19  N38'51'57"E 223.19	247.23  N 22°58'45"E 155.25  Q P N  EASEMENT FOR SIDEWALKS  AND LANDSCAPING DEDICATED	LOT "B" 66 T T 155.54 N 56°37'12"W C 99.92 N 61°06'37"W C 157.92	FD. STATE OF CALIF. DIV. OF HWY. BRASS CAP STAMPED 8TH & VINE ST. BRIDGE, FLUSH. NO REF. ACCEPTED AS & INTERSECTION.	LINE DATA
	270.09	90.01	F	BEARING   DISTANCE
N 28°53′37″E E D	N 28°51'48"E 323.32 N 28°51'48"E 413.32	172.38		B N 28'51'48"E 44.10 C N 28'51'48"E 45.38
SEE 8' 8' N 61 '07' 48" W	SANTA FE AVENUE  FD. SPK. FLUSH. NO REF. ACCEPTED AS CINTERSECTION	132.32 FS. 45°39'27"E	\ <b>\$</b> \	D N 28'53'37"E 32.94 E N 60'59'33"W 24.97 F N 28'51'48"E 42.00 G N 28'51'40"E 32.42 H N 56'37'12"W 3.52
			SF	I N 45'39'27"E 2.45  J N 61'08'12"W 78.00  K N 28'51'48"E 52.50
383.10 38.37 239.37 4 STREE	5/24	, , , , , , , , , , , , , , , , , , , ,	S H H	L N 28'51'48"E 56.54  M N 28'51'48"E 72.00  N N28'51'48"E 69.50  O N61"10'47"W 2.45
FD. 3/4" IP & TAG LS. 3165, FLUSH NO. REF. ACCEPTED AS B.C.	CO. :	25	32.50	P N28'51'48"W 13.30 Q N61'10'47"W 8.00 R N28'51'48"W 79.59
				S         N61°50'30"W         10.45           T         N28E°51'48"E         69.12
<u> </u>	Ç OLIVE STREET (VACATED)		<i>)</i>	U         N61"16'36"W         9.55           V         N28'51'48"E         31.40
N 28°51'31"E 396.34	N 28°52'39"E 413.24			W N61°09'13"W 20.00 X N28°51'48"E 20.00
	A.T. & S.F. R.R.	43.57		Y N16°08'47"W 14.14

My Copy 176/





SHEET 10 OF 10 SHEETS

IN THE CITY OF RIVERSIDE, COUNTY OF RIVERSIDE, STATE OF CALIFORNIA.

## PARCEL MAP NO. 26301

BEING A SUBDIVISION OF BLOCKS 4, 10, 11 AND 12 AND A PORTION OF BLOCKS 6, 7 AND 13, IN RANGE 1, AND A PORTION OF BLOCKS 5, 6, 8 AND 10, IN RANGE 2 OF THE TOWN OF RIVERSIDE, AS SHOWN BY A MAP FILED IN BOOK 7, PAGE 17 OF MAPS, RECORDS OF SAN BERNARDINO COUNTY, CALIFORNIA, LOT 10 AND A PORTION OF LOTS 8, 9 AND 11 OF D.C. TWOGOOD'S SUBDIVISION AS SHOWN BY A MAP FILED IN BOOK 5, PAGE 61 OF MAPS, RECORDS OF SAN BERNARDINO COUNTY, CALIFORNIA, LOTS 9, 10 AND 12 AND A PORTION OF LOTS 1, 2, 8 AND 11 OF MULBERRY HILL TRACT AS SHOWN BY A MAP FILED IN BOOK 10, PAGE 98 OF MAPS, RECORDS OF RIVERSIDE COUNTY, CALIFORNIA, LOT 2 AND A PORTION OF LOT 1 OF P.T. EVANS SUBDIVISION OF THE EAST HALF OF BLOCK 10, RANGE 2, AS SHOWN BY A MAP FILED IN BOOK 5, PAGE 134 OF MAPS, RECORDS OF RIVERSIDE COUNTY, CALIFORNIA, A PORTION OF THE RIVERSIDE FRUIT COMPANY'S SUBDIVISION OF BLOCK 8 RANGE 1 AND BLOCK 9 RANGE 1 AS SHOWN BY A MAP FILED IN BOOK 5, PAGE 24 OF MAPS, RECORDS OF SAN BERNARDINO COUNTY, CALIFORNIA, THE H. JARECKI RESUBDIVISION OF BLOCK 5, RANGE 1, AS SHOWN BY A MAP FILED IN BOOK 5, PAGE 63 OF MAPS, RECORDS OF SAN BERNARDINO COUNTY, CALIFORNIA, AND A PORTION OF HEMIT'S SUBDIVISION OF BLOCK 3 OF RANGE 1 AS SHOWN BY A MAP FILED IN BOOK 3, PAGE 9 OF MAPS, RECORDS OF RIVERSIDE COUNTY, CALIFORNIA, TOGETHER WITH PORTIONS OF FOURTH STREET, FIFTH STREET, SIXTH STREET, NINTH STREET, TENTH STREET, ELEVENTH STREET, TWELFTH STREET, THIRTEENTH STREET, VINE STREET, SALT LAKE AVENUE, SUBWAY STREET, SANTA FE AVENUE AND CERTAIN ALLEYS, ALL AS VACATED BY THE CITY OF RIVERSIDE.

PSOMAS AND ASSOCIATES RIVERSIDE, CALIFORNIA

JANUARY, 1992

NOTARY	ACKNOWLEDGEMENT

y = # 1

STATE OF CALIFORNIA )
COUNTY OF ORANGE ) S.S.

ON THIS O DAY OF AUGUST 1992, BEFORE ME DEBEN BAKER

A NOTARY PUBLIC IN AND FOR SAID STATE, PERSONALLY APPEARED ROBERT M. CAMPBELL AND MICHAEL H. VOSS, PERSONALLY KNOWN TO ME (OR PROVED TO ME ON THE BASIS OF SATISFACTORY EVIDENCE) TO BE THE PERSONS WHO EXECUTED THE WITHIN INSTRUMENT AS PRESIDENT AND EXECUTIVE VICE PRESIDENT OF BIRTCHER RIVERSIDE MARKET PLACE, INC., A CALIFORNIA CORPORATION, WHICH CORPORATION IS THE GENERAL PARTNER OF BIRTCHER RIVERSIDE MARKETPLACE PARTNERS, LTD., A CALIFORNIA LIMITED PARTNERSHIP, THE LIMITED PARTNERSHIP THAT EXECUTED THE WITHIN INSTRUMENT, AND ACKNOWLEDGED TO ME THAT THEY EXECUTED THE WITHIN INSTRUMENT ON BEHALF OF BIRTCHER RIVERSIDE MARKETPLACE, INC., PURSUANT TO ITS BYLAWS OR RESOLUTIONS OF ITS BOARD OF DIRECTORS, THAT SUCH CORPORATION EXECUTED THE WITHIN INSTRUMENT ON BEHALF OF BIRTCHER RIVERSIDE MARKETPLACE PARTNERS, LTD., AND THAT BIRTCHER RIVERSIDE MARKETPLACE PARTNERS, LTD., EXECUTED THE SAME.

MY COMMISSION EXPIRES 7-17-96

WITNESS MY HAND

MY PRINCIPAL PLACE OF BUSINESS IS IN ORANGE COUNTY.

NOTARY PUBLIC IN AND FOR SAID STATE

DEBRA BAKER
NAME (PRINTED)

### NOTARY ACKNOWLEDGEMENT

STATE OF CALIFORNIA ) COUNTY OF [ALU-6.2] S.S.

ON THIS LATE DAY OF HUGUST . 1992, BEFORE ME, EIGHT JULIAS A NOTARY PUBLIC IN AND FOR SAID STATE, PERSONALLY APPEARED ROBERT A. SLAMAL AND LESLIE ANN SLAMAL, PERSONALLY KNOWN TO ME (OR PROVED TO ME ON THE BASIS OF SATISFACTORY EVIDENCE) TO BE THE PERSONS WHOSE NAMES ARE SUBSCRIBED TO THE WITHIN INSTRUMENT AND ACKNOWLEDGED TO ME THAT THEY EXECUTED THE SAME.

MY COMMISSION EXPIRES \_ 4-12-94

MY PRINCIPAL PLACE OF BUSINESS IS IN

WITNESS MY HAND

NOTARY PUBLIC IN AND FOR SAID STATE

EILEN Young NAME (PRINTED)

### NOTARY ACKNOWLEDGEMENT

RIVEYS ... COUNTY.

STATE OF CALIFORNIA )
COUNTY OF ALUATSIDA ) S.S.

MY COMMISSION EXPIRES 4-22-94

MY PRINCIPAL PLACE OF BUSINESS IS IN COUNTY.

WITNESS MY HAND

NOTARY PUBLIC IN AND FOR SAID STATE

E! ean young

#### NOTARY ACKNOWLEDGEMENT

STATE OF CALIFORNIA ) COUNTY OF RIVERSIDE ) S.S.

ON THIS 17th DAY OF August 1992, BEFORE ME Francisca T. Andrade A NOTARY PUBLIC IN AND FOR SAID STATE, PERSONALLY APPEARED ROBERT C. WALES PERSONALLY KNOWN TO ME TO BE THE PERSON WHO EXECUTED THIS INSTRUMENT AS EXECUTIVE DIRECTOR OF RIVERSIDE REDEVELOPMENT AGENCY, A BODY POLITIC AND ACKNOWLEDGED TO ME THAT THE BODY POLITIC EXECUTED IT.

MY COMMISSION EXPIRES 9-1-92

WITNESS MY HAND

MY PRINCIPAL PLACE OF BUSINESS IS IN Riverside COUNTY

NOTARY PUBLIC IN AND FOR SAID STATE

Francisca T. Andrade NAME (PRINTED)

#### NOTARY ACKNOWLEDGEMENT

STATE OF CALIFORNIA )
COUNTY OF RIVERSIDE ) S.S.

MY COMMISSION EXPIRES 4-22-94

WITNESS MY HAND

MY PRINCIPAL PLACE OF BUSINESS IS IN

Rivers: >= COUNTY

NOTARY PUBLIC IN AND FOR SAID STATE

NAME (PRINTED)

#### NOTARY ACKNOWLEDGEMENT

STATE OF CALIFORNIA ) COUNTY OF PULLYICE) S.S.

ON THIS 147H DAY OF ALL-UST, 1992, BEFORE ME, SALLY BLUMAN A NOTARY PUBLIC IN AND FOR SAID STATE, PERSONALLY APPEARED RICHARD L. BAILEY AND MARY L. BAILEY, PERSONALLY KNOWN TO ME (OR PROVED TO ME ON THE BASIS OF SATISFACTORY EVIDENCE) TO BE THE PERSONS WHOSE NAMES ARE SUBSCRIBED TO THE WITHIN INSTRUMENT AND ACKNOWLEDGED TO ME THAT THEY EXECUTED THE SAME.

MY COMMISSION EXPIRES NO 0 2 1994

WITNESS MY HAND

MY PRINCIPAL PLACE OF BUSINESS IS IN COUNTY.

NOTARY PUBLIC IN AND FOR SAID STATE

SALLY BLUM
NAME (PRINTED)

NOTARY ACKNOWLEDGEMENT

STATE OF CALIFORNIA ) COUNTY OF RIVERSIDE ) S.S.

ON THIS \_\_\_\_\_\_ DAY OF \_\_\_\_\_\_, 1992, BEFORE ME \_\_\_\_\_,
A NOTARY PUBLIC IN AND FOR SAID STATE, PERSONALLY APPEARED TERRY FRIZZEL AND KAREN E.
LINDQUIST, PERSONALLY KNOWN TO ME TO BE THE PERSONS WHO EXECUTED THIS INSTRUMENT
AS MAYOR AND CITY CLERK OF THE CITY OF RIVERSIDE, A MUNICIPAL CORPORATION, AND ACKNOWLEDGED
TO ME THAT THE MUNICIPAL CORPORATION EXECUTED IT.

MY COMMISSION EXPIRES

WITNESS MY HAND

MY PRINCIPAL PLACE OF BUSINESS IS IN

\_\_\_\_\_ COUNTY

NOTARY PUBLIC IN AND FOR SAID STATE

NAME (PRINTED)