PARCEL MAP NO. 26236

BEING A PORTION OF LOTS 23 AND 30 OF THE LANDS OF THE SOUTHERN CALIFORNIA COLONY ASSOCIATION, AS SHOWN BY MAP ON FILE IN BOOK 7 PAGE 3 OF MAPS, RECORDS OF SAN BERNARDINO COUNTY, CALIFORNIA

OWNER'S STATEMENT

WE HEREBY STATE THAT WE ARE THE OWNERS OF THE LAND INCLUDED WITHIN THE SUBDIVISION SHOWN HEREON; THAT WE ARE THE ONLY PERSONS WHOSE CONSENT IS NECESSARY TO PASS A CLEAR TITLE TO SAID LAND; THAT WE CONSENT TO THE MAKING AND RECORDING OF THIS SUBDIVISION MAP AS SHOWN WITHIN THE DISTINCTIVE BORDER LINE AND WE HEREBY DEDICATE TO THE PUBLIC USE FOR ELECTRICAL ENERGY DISTRIBUTION FACILITIES, THE EASEMENT DESIGNATED AS "P.U.E.".

THE SALVATION ARMY

A CALIFORNIA CORPORATION

J.S. Hur

Vice President

Secretar

NOTARY ACKNOWLEDGEMENT

STATE OF CALIFORNIA COUNTY OF LOS Angeles)

ON THIS 16 DAY OF Suptember, 1992, BEFORE ME P.B. Mc/M Lyre. A NOTARY PUBLIC IN AND FOR SAID STATE, PERSONALLY APPEARED RG INVISIO, EVILUAR J HELM FOR (PERSONALLY KNOWN TO ME/PROVED TO ME ON THE BASIS OF SATISFACTORY EVIDENCE) TO BE THE PERSONSWHO EXECUTED THE WITHIN INSTRUMENT AS _____ PRESIDENT/ ______ SECRETARY) OF THE CORPORATION THEREIN NAMED; AND ACKNOWLEDGED THAT THE CORPORATION EXECUTED (THE SAME/IT).

MY COMMISSION EXPIRES 1994

WITNESS MY HAND AND OFFICIAL SEAL

P.B. Mc Insyre

- · 、 .

$\Delta \Delta \Delta \Delta \Delta \Delta$	1 .	
ICIAL SEAL	\$	
B Mointyre	\$	
PUP IT THEORNIA		
OUNTY		
Exp _s July 12 1994	\rangle	
~~~~~~~~~~~~~~~~~~~~~~~~~~~~~~~~~~~~~~~	·	

-...:

TAX COLLECTOR'S STATEMENT

<u>₩ 52,600.00</u>

DATED: May 10 1993

Br Eastern Wallace

# TAX BOND STATEMENT

I HEREBY STATE THAT A BOND IN THE SUM OF A 52,600. HAS BEEN EXCUTED AND FILED WITH THE BOARD OF SUPERVISORS OF THE COUNTY OF RIVERSIDE, CALIFORNIA, CONDITIONED UPN THE PAYMENT OF ALL TAXES, STATE, COUNTY, MUNICIPAL, OR LOCAL AND ALL SPECIAL ASSESSMENTS COLLECTED AS TAXES, WHICH AT THE TIME OF FILLING OF THIS MAP WITH THE COUNTY RECORDER ARE THE LIEN AGAINST SAID PROPERTY BUT NOT YET PAYABLE AND SAID BOND HAS BEEN DULY APPROVED BY SAID BOARD OF SUPERVISORS.

DATED: 5/20 ,19 93

GERALD A. MALONY CLERK OF THE BOARD OF SUPERVISORS Maria Bross BY: DEPUTY

•

-....

 $\leq$ Ψ  $\overline{0}$ 

J.

City

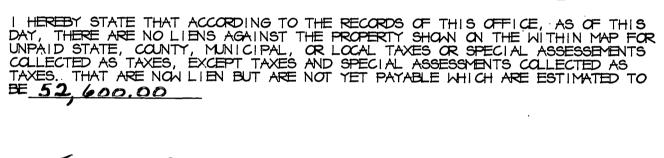
SHEET | OF 3

IN THE CITY OF RIVERSIDE, COUNTY OF RIVERSIDE, STATE OF CALIFORNIA

FORREST L. SWITZER, RCE 25089

ALTADENA, CALIFORNIA

APRIL, 1992



COUNTY TAX COLLECTOR

DEPUTY

CASH TAX BOND

R. WAYNE WATTS COUNTY TAX COLLECTOR BY: DEPUTY

### RECORDER'S CERTIFICATE

FLED THIS 26 DAY OF MAY 1993, AT 2:00 P.M. N BOOK 180 OF PARCEL MAPS, AT PAGE 9-11, AT THE REQUEST OF THE CITY CLERK NO. 198195 FEE \$10.00 WILLIAM E. CONERLY, COUNTY RECORDER BY: Soria Lagon, DEPUTY

## SUBDIVISION GUARANTEE:

WORLD TITLE COMPANY

## ENGINEER'S STATEMENT

THIS MAP WAS PREPARED BY ME OR UNDER MY SUPERVISION AND IS BASED ON A FIELD SURVEY IN CONFORMANCE WITH THE REQUIREMENTS OF THE SUBDIVISION MAP ACT AND LOCAL ORDINANCE AT THE REQUEST OF THE SALVATION ARMY ON 23 NOVEMBER 1991.

I HEREBY STATE THAT ALL MONUMENTS ARE OF THE CHARACTER AND OCCUPY THE POSITIONS INDICATED, OR WILL BE IN ACCORDANCE WITH THE TERMS OF THE MONUMENT AGREEMENT FOR THE MAP; AND THAT SAID MONUMENTS ARE SUFFICIENT TO ENABLE THE SURVEY TO BE RETRACED. I HEREBY STATE THAT THIS PARCEL MAP SUBSTANTIALLY CONFORMS TO THE APPROVED OR CONDITIONALLY APPROVED TENTATIVE MAP, IF ANY.



FORREST L. SWITZER, R.C.E. 25089 REGISTRATION EXPIRES 12/31/93

# CITY ENGINEER'S STATEMENT


THIS MAP HAS BEEN EXAMINED BY ME THIS 12 DAY OF 1, 1997 AND IT CONFORMS WITH THE REQUREMENTS OF THE SUBDIVISION MAP ACT AND TITLE IS OF THE RIVERSIDE MUNICIPAL CODE. THE TENTATIVE MAP WAS APPROVED ON JAN. 3, 1991

BARRY BECK, R.C.E. 20900 CITY ENGINEER EXPIRES 9/30/93 BY:


# CITY CLERK'S CERTIFICATE

RESOLVED: THAT THIS MAP CONSISTING OF THREE (3) SHEETS BE AND THE SAME IS HEREBY ACCEPTED AS THE FINAL MAP OF PARCEL MAP NO. 26236, AND THE EASEMENTS ARE HEREBY ACCEPTED AS PUBLIC EASEMENTS, AND THE CITY CLERK IS HEREBY AUTHORIZED AND DIRECTED TO ATTEST SAID MAP BY SIGNING HER NAME THERETO AS CITY CLERK OF THE CITY OF RIVERSIDE, STATE OF CALIFORNIA, AND AFFIX THE OFFICIAL SEAL OF SAID CITY THERETO.

I HEREBY CERTIFY THAT THE FOREGOING RESOLUTION WAS ACCEPTED BY THE MAYOR AND COUNCIL OF THE CITY OF RIVERSIDE THIS 1822 Day of 23.



KAREN E. LINDQUIST CITY CLERK OF THE CITY OF RIVERSIDE



PARCEL MAP NO. 26236

BEING A PORTION OF LOTS 23 AND 30 OF THE LANDS OF THE SOUTHERN CALIFORNIA COLONY ASSOCIATION, AS SHOWN BY MAP ON FILE IN BOOK 7 PAGE 3 OF MAPS, RECORDS OF SAN BERNARDINO COUNTY, CALIFORNIA

ALTADENA, CALIFORNIA

APRIL, 1992

### PUBLIC UTILITIES CERTIFICATE

I HEREBY CERTIFY AS FOLLOWS:

WATER FACILITIES

NO WATER FEES AND CHARGES COLLECTED FOR PARCELS # AND #2.

### ELECTRIC FACILITIES

NO ELECTRIC FEES COLLECTED AND ARRANGEMENTS HAVE NOT BEEN MADE FOR PARCELS # AND #2.

### EASEMENTS

ALL PUBLIC UTILITY EASEMENTS SHOWN ARE SUFFICIENT FOR ALL REQUIREMENTS OF THE WATER AND ELECTRIC DIVISIONS OF THE DEPARTMENT OF PUBLIC UTILITIES OF THE CITY OF RIVERSIDE.

BY: MARCH 2, 1993

# CITY TREASURER'S CERTIFICATE

I HEREBY CERTIFY THAT ACCORDING TO THE RECORDS OF THIS OFFICE AS OF THIS DATE, THE REAL PROPERTY SHOWN ON THIS MAP IS NOT SUBJECT TO ANY SPECIAL ASSESSMENTS, BONDS AND/OR LIENS WHICH HAVE NOT BEEN PAID IN FULL. THIS CERTIFICATE DOES NOT INCLUDE ANY SPECIAL ASSESSMENTS, THE BONDS OF WHICH HAVE NOT BECOME A LIEN UPON SAID PROPERTY.

DATED: 12/1,1992

£

-, .:

### SIGNATURE OMISSIONS

PURSUANT TO SECTION 66436 OF THE SUBDIVISION MAP ACT, THE SIGNATURES OF THE FOLLOWING OWNERS OF EASEMENTS AND/OR OTHER INTERESTS HAVE BEEN OMITTED:

EASEMENT FOR PUBLIC UTILITIES AND INCIDENTAL PURPOSES AS PROVIDED IN DEED RECORDED SEPTEMBER 30, 1912 IN BOOK 359, PAGE 184, OR DEEDS, IN FAVOR OF PACIFIC ELECTRIC RAILWAY COMPANY.

EASEMENT FOR HIGHWAY AND INCIDENTAL PURPOSES AS PROVIDED IN DEED RECORDED OCTOBER 30, 1935 IN BOOK 256, PAGE 420, OFFICIAL RECORDS, IN FAVOR OF CITY OF RIVERSIDE.

MINERAL RIGHTS FOR THAT PORTION LYING BELOW A DEPTH OF 500 FEET, MEASURED VERTICALLY FROM THE CONTOUR OF THE SURFACE OF SAID PROPERTY, HOWEVER, FRANTOR OR ITS SUCCESSORS AND ASSIGNS, SHALL NOT HAVE THE RIGHT FOR ANY PURPOSE WHATSOEVER TO ENTER UPON, INTO OR THROUGH THE SURFACE OF SAID PROPERTY OR ANY PART THEREOF LYING BETWEEN SAID SURFACE AND 500 FEET BELOW SAID SURFACE, BY DEED RECORDED DECEMBER 16, 1985 AS INSTRUMENT NO. 282805 OF OFFICIAL RECORDS OF RIVERSIDE COUNTY, CALIFORNIA, IN FAVOR OF SOUTHERN PACIFIC TRANSPORTATION COMPANY.

P.M.B. 180/10 - 5

IN THE CITY OF RIVERSIDE, COUNTY OF RIVERSIDE, STATE OF CALIFORNIA

FORREST L. SWITZER, RCE 25089

BLL D. CARNAHAN DIRECTOR OF PUBLIC UTILITIES

BARBARA J. STECKEL CITY TREASURER MA Hannen BY:

# SHEET 2 OF 3

UTILITIES EASEMENT CERTIFICATE

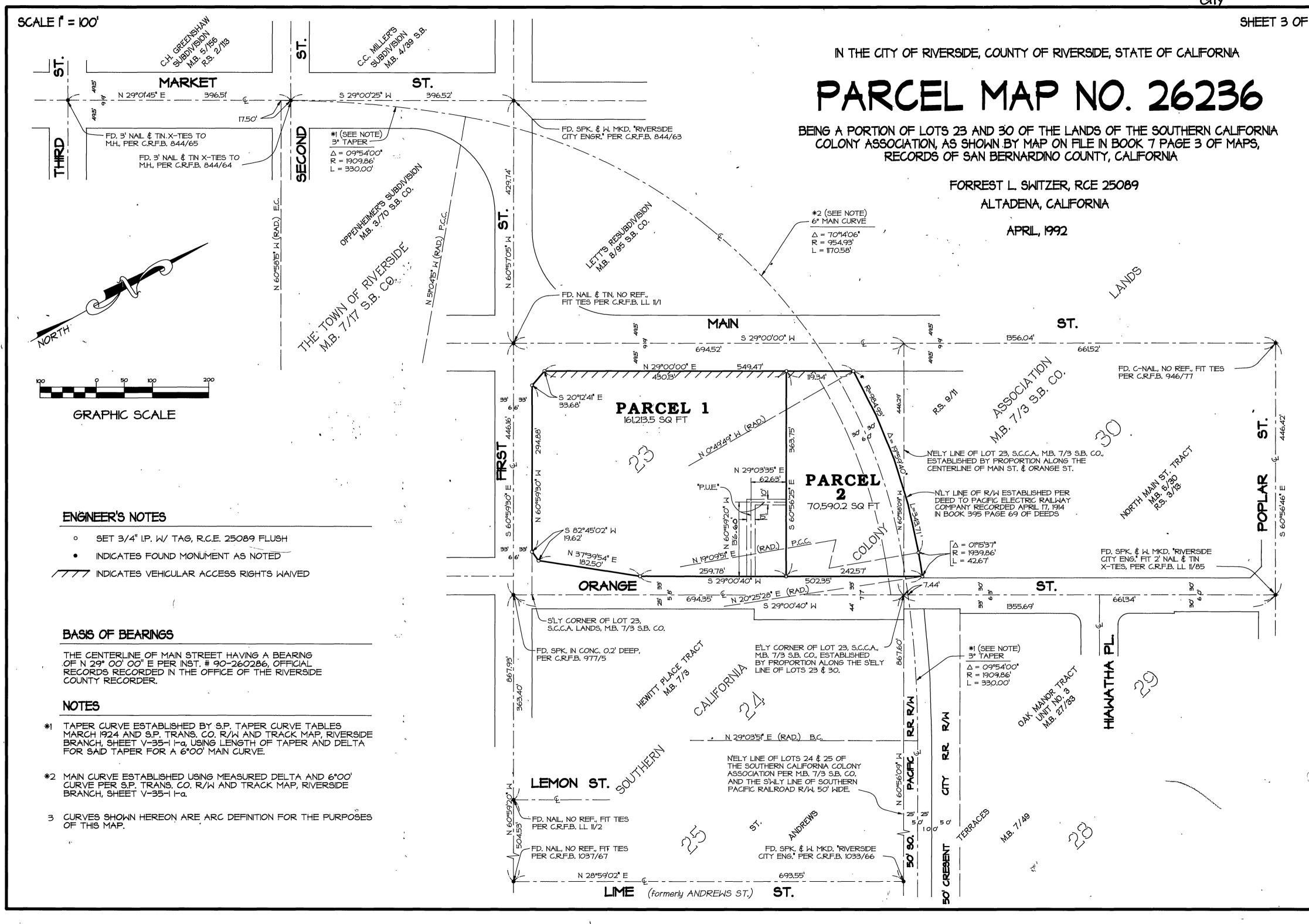
THE CITY OF RIVERSIDE BEING THE OWNER OF THE FOLLOWING DESCRIBED EASEMENT(S) HEREBY CONSENTS TO THE PREPARATION AND RECORDATION OF THE ANNEXED MAP.

THE LOCATION OF A RIGHT OF WAY CONVEYED TO THE RIVERSIDE WATER COMPANY FOR THE CONSTRUCTION AND MAINTENANCE OF ALL NECESSARY WATER DITCHES, PIPES, FLUMES AND APPARATUS FOR THE PURPOSES OF IRRIGATION AND DOMESTIC USE BY DEED RECORDED IN BOOK 25, PAGE 135 OF DEEDS CANNOT BE PLOTTED.

DATED: MAR(H 2 , 19 93

BLL D. CARNAHAN DIRECTOR OF PUBLICUTLITES Jeter V. Wirt, lel





J.

 $\leq$ 

Ū

 $\overline{\infty}$ 

 $\mathbb{C}$ 

7. - .

 $\overline{T}$ .

.

Спу

SHEET 3 OF 3

 $\sim$ 

