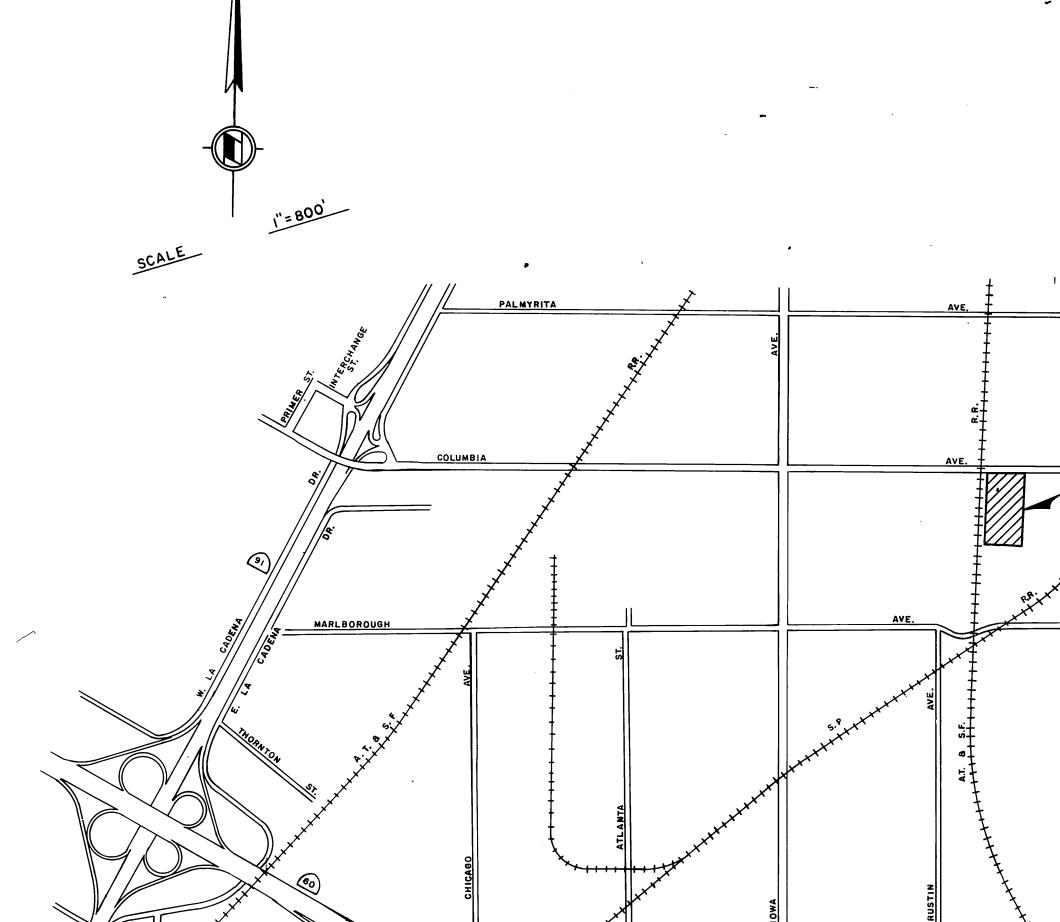
IN THE CITY OF RIVERSIDE IN THE COUNTY OF RIVERSIDE **RECORD OF SURV**

BEING A SURVEY OF LOT 12 AND A PORTION OF LOT 11, TWOGOOD AND SUBDIVISION, MAP BOOK 7, PG.29, RECORDS OF SAN BERNARDINO, COL SECTION 18, TOWNSHIP 2 SOUTH, RANGE 4 WEST, S.B.B.& M.

RIVERSIDE COUNTY FLOOD CONTROL AND WATER CONSERVATION

SEPTEMBER 1979



VICINITY MAP

.

-16 4 - 17

J S **の の** N

·	COUNTY SURVEYOR'S COPY
	SHEET NO. 1 OF 2 SHEETS
	RECORDER'S CERTIFICATE
EY	Filed this <u>14</u> day of <u>DEC</u> . 19 <u>79 at 1:30 PM</u> . in Book <u>66 of Record of Surveys at pages <u>28-2</u>at the request of the County Surveyor. DONALD D. SULLIVAN</u>
ND HERRICKS OUNTY, CALIFORNIA.	Fee <u>\$ 9</u> . County Recorder No. <u>266494</u> . By <u>D.Q. Storgen</u> Deputy
N DISTRICT	
	NOTE:
~	PARCEL II22-0 INDICATES RIVERSIDE COUNTY FLOOD CONTROL AND WATER CONSERVATION DISTRICT RIGHT OF WAY PARCEL NUMBERS.

COLUMBIA

BASIN

SURVEYOR'S NOTE:

- I.IRON PIPE OR MONUMENTS FOUND AS NOTED, SHOWN THUS _____ ____
- 2.NOTHING SET, POSITION DETERMINED BY CALCULATION UNLESS OTHERWISE NOTED,
- 3. SET 3/4" IRON PIPE WITH PLASTIC PLUG MKD. R.C.F.C. & W.C.D. SHOWN THUS (SET FLUSH) ____ .
- 4.BASIS OF BEARINGS FOR THIS SURVEY IS THE CENTERLINE OF MARLBOROUGH AVENUE TAKEN AS S89°42'45"E AS SHOWN ON PARCEL MAP 20 PAGE 15 RECORDS OF RIVERSIDE COUNTY.
- 5. DISTANCES SHOWN THUS () ARE RECORD DISTANCES AS SHOWN ON THE "MAP OF TWOGOOD AND HERRICKS SUBDIVISION." M.B. 7/29 SAN BERNARDINO CO.

SURVEYOR'S CERTIFICATE

This map correctly represents a survey made by me or under my direction in conformance with the requirements of the Land Surveyors' Act at the request of Riverside County Flood Control and Water Conservation District in August 1979

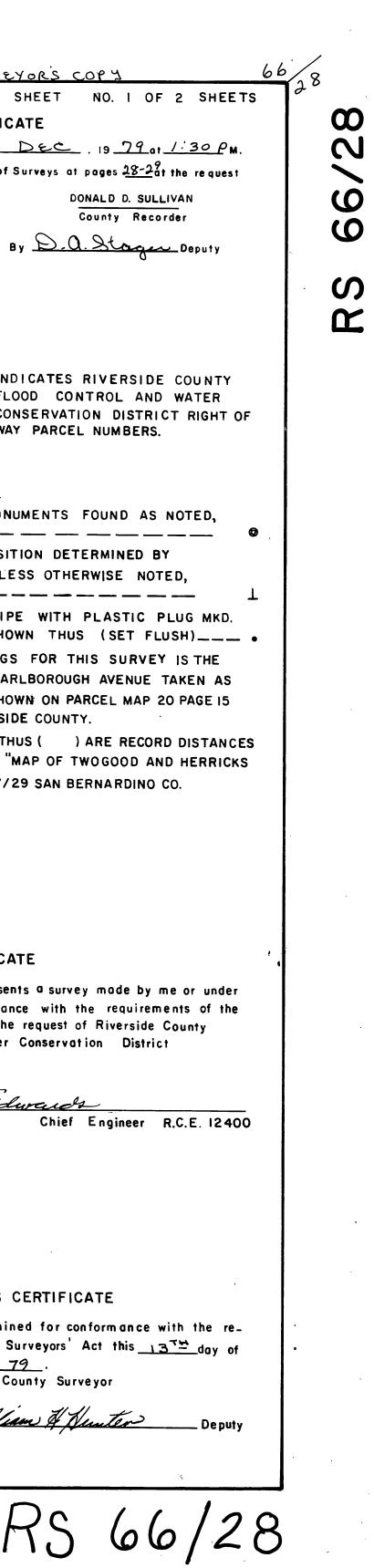
L'Edwards KENNETH L. EDWARDS

Chief Engineer R.C.E. 12400

COUNTY SURVEYOR'S CERTIFICATE

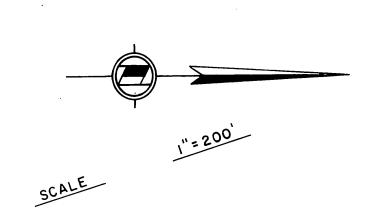
This map has been examined for conformance with the requirements of the Land Surveyors' Act this <u>13⁺</u>day of DECEMBER, 19 79. A.E. NEWCOMB County Surveyor

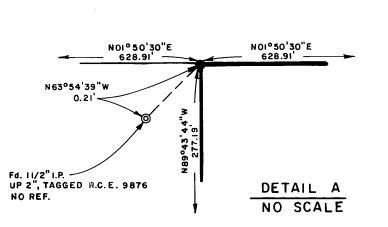
By Walliam & Au Deputy

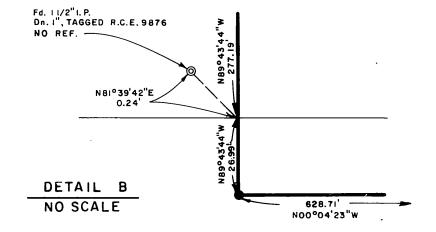


in the same provide the COUNTY SURVEYOR'S COPY SHEET NO. 2 OF 2 SHEETS IN THE CITY OF RIVERSIDE IN THE COUNTY OF RIVERSIDE **RECORD OF SURVEY**

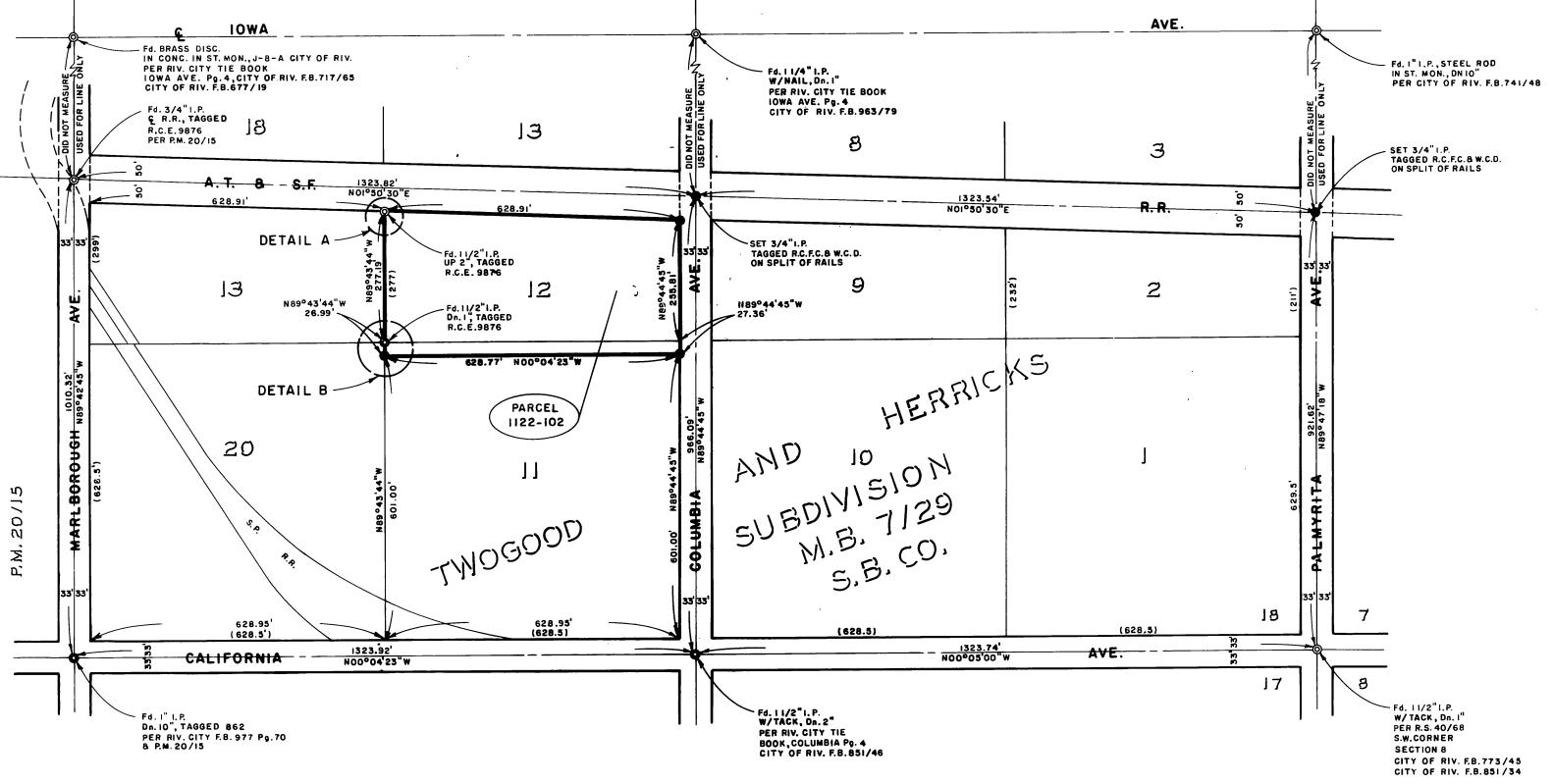








•



-

S **6**00 29

 \mathbf{R}

