8/6/

SURVE REC

74()

ENGINEFRS RIVERSIDE, CA

2009 JULY,

S STATEMENT OCHOIDER, 2009 A AT THE REQUEST OF THE COUNTY SURVEY NO. 2009-0511625EE \$ 10 RECORDER'S

THIS LATE DAY OF 0

OOK 131 OF RECORD

CLEF

STATEMENT SURVEYOR'S COUNTY

BEEN EXAMINED IN ACCORDANCE WITH SECTION MAL LAND SURVEYORS' ACT THIS 33'4

UNDER HE LAND

THIS MAP CORRECTLY REPRESENTS A SURVEY MADE BY ME OR MY DIRECTION IN CONFORMANCE WITH THE REQUIREMENTS OF T. SURVEYORS' ACT AT THE REQUEST OF TED WEGGLAND.

STATEMENT

SURVEYOR'S

9-16 DATE

EDY P. ADKISON, L.S. 5390 LICENSE EXPIRES: 9-30-10












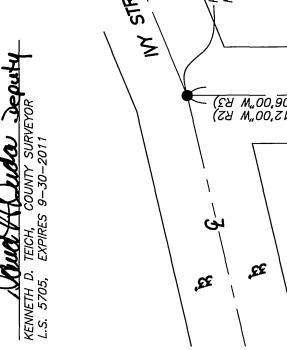


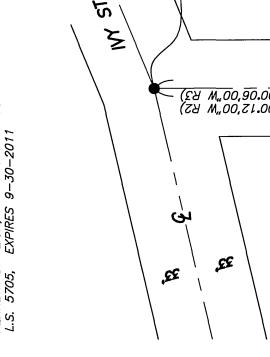


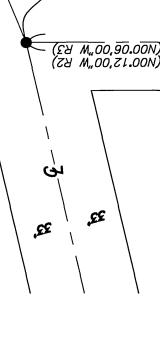








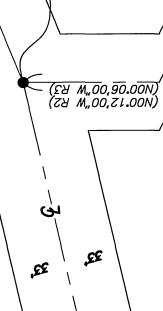


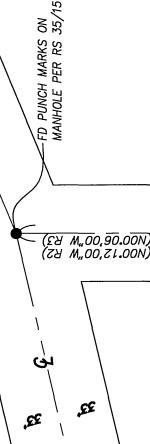


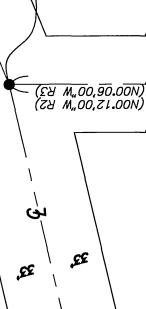
BASIS OF BEARING
THE SOUTHERLY LINE OF PARCEL 1 PER PMB 28/80-81 BEING 89:58'10"W WAS HELD AS THE BASIS OF BEARING PER THIS MA

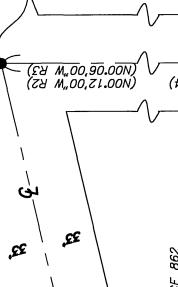
OF THIS S

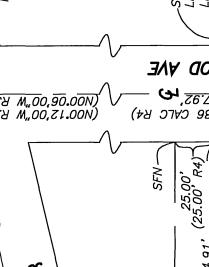
PURPOSE OF THE PURPOSE OF PM 55/54-55



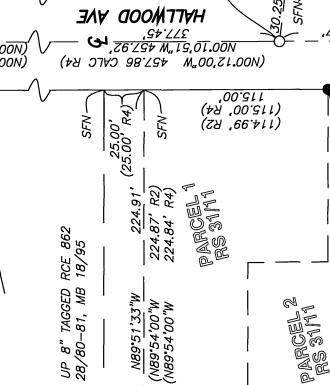








~FD 2" IP, PER PMB



(65.00° R4)

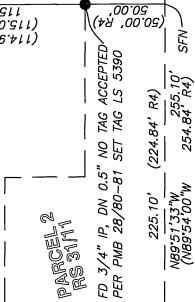
402.78° R2)

SCALE


GRAPHIC

RS 35115

FD 3/4" IP FLUSH TAGGI RCE 862 PER RS 35/15



(IN FEET 1 inch = 60





,96.204

Parcel map 28 / 80-81







(NO0.06'00"W R3) NO0'26'02"W 208.4; TRANSIT TIE FROM CALCULATED POSITION













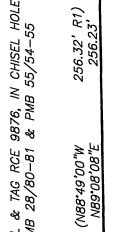


M. 95, Z0.00N



TAGGED 55/54-

FD 3/4" IP, DN 6" RCE 862 PER PMB



" IRON PIPE FLUSH TAGGED 9876 PER PMB 28/80—81

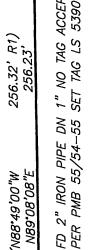
JP 3/4" IRON PIPE RUSTED UP 6", NO TAG ACCEPTED PER RS 19/56 & PMB 28/80—81 REPLACED WITH 1" IRON PIPE LS 5390, FLUSH


PARCEL 2

253.48' -58'10"W (S88'17'45'


(BASIS OF BEARING) 190.00' (190.00' R2) 443.48' (443.57' R2)


95.05







IG RCE 862 ON WALL PER PMB

























320.74° R1)

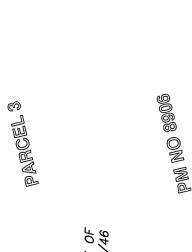
(RECENT GRADING, FILL DIRT IN AREA)

(NO3'14'30"E 116.32

CT 13

TRA RS





24


25


26

MONTEREY MANOR

NB 55 | 54-55

I.,80,2£.60N I.,00,9£.01N)





APPROX 5.6' TO CENTER O BLOCK WALL

INDICATES FOUND 3/4 IRON PIPE, FLUSH NO TAG, ACCEPTED PER PMB 55/54—55 SET TAG L.S. 5390

SURVEYORS NOTES

FOUND MONUMENT AS NOTES FOUND 3/4 IR

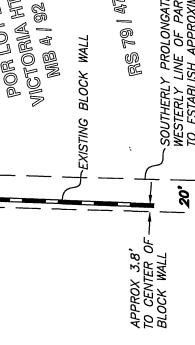
INDICATES SEARCH FOUND NOTHING INDICATES SET 1" IP, FLUSH, TAGGED L.S. 5390 UNLESS OTHERWISE NOTED

DRIVE

RUMSEY

ىلى

N16'54'53"W 109.25' (N15'31'30"W 109.26' R1)



INDICATES RECORD DATA PER PM NO 8906, PMB 55/54–55
INDICATES RECORD DATA PER PMB 28/80–81
INDICATES RECORD DATA PER RS 35/15
INDICATES RECORD DATA PER RS 31/11
INDICATES RECORD DATA PER RS 31/11
INDICATES RECORD DATA PER RS 19/56

(R2) (R3) (R4) (R5) APPROX

(R1)

SFN O

