BEING A SUBDIVISION OF PARCELS 1, 2 AND 3 TOGETHER WITH LETTERED LOTS A AND B AS SHOWN BY PARCEL MAP 18386, ON FILE IN BOOK 135, PAGE 77, OF PARCEL MAPS, RECORDS OF RIVERSIDE COUNTY, CALIFORNIA, AND A PORTION OF DI 13 IN BLOCK 52, BLOCKS 70 AND 71, LOT 16 IN BLOCK 56 OF SUBDIVISION DISTRIBUTION SOLVED IN BOOK 1, PAGE 10 OF MAPS, AND A PORTION OF SECTION 27 T. 3 S., R. 6 W., IN THE RANCHO EL SOBRANTE DE SAN JACINTO, RECORDED IN BOOK 7, PAGE 10 OF MAPS, BOTH OFFICIAL RECORDS OF JACINTO, RECORDED IN BOOK 7, PAGE 10 OF MAPS, BOTH OFFICIAL RECORDS OF JACINTO, RECORDED IN BOOK 7, PAGE 10 OF MAPS, BOTH OFFICIAL RECORDS OF JACINTO, RECORDED IN BOOK 7, PAGE 10 OF MAPS, BOTH OFFICIAL RECORDS OF JACINTO, RECORDED IN BOOK 7, PAGE 10 OF MAPS, BOTH OFFICIAL RECORDS OF JACINTO, RECORDED IN BOOK 7, PAGE 10 OF MAPS, BOTH OFFICIAL RECORDS OF JACINTO, RECORDED IN BOOK 7, PAGE 10 OF MAPS, BOTH OFFICIAL RECORDS OF JACINTO, RECORDED IN BOOK 7, PAGE 10 OF MAPS, BOTH OFFICIAL RECORDS OF JACINTO, RECORDED IN BOOK 7, PAGE 10 OF MAPS, BOTH OFFICIAL RECORDS OF JACINTO, RECORDED IN BOOK 7, PAGE 10 OF MAPS, BOTH OFFICIAL RECORDS OF JACINTO, RECORDED IN BOOK 7, PAGE 10 OF MAPS, BOTH OFFICIAL RECORDS OF JACINTO, RECORDED IN BOOK 7, PAGE 10 OF MAPS, BOTH OFFICIAL RECORDS OF JACINTO, RECORDED IN BOOK 7, PAGE 10 OF MAPS, BOTH OFFICIAL RECORDS OF JACINTO, RECORDED IN BOOK 7, PAGE 10 OF MAPS, BOTH OFFICIAL RECORDS OF JACINTO, RECORDED IN BOOK 1, PAGE 10 OF MAPS, BOTH OFFICIAL RECORDS OF JACINTO, RECORDED IN BOOK 1, PAGE 10 OF MAPS, BOTH OFFICIAL RECORDS OF JACINTO DE JACIN

FILED THIS THE DAY OF TOUNG 1988, AT THE CLERK OF THE BOARD.

NO. 18038/
FEE. 4946

NO. 18038/
FEE. 4946

FEE. 4946

FONERLY COUNTY RECORDER

SHEET

-

AM E. CONER

BDIVISION GUARANTEE

FIRST AMERICAN TITLE INSURANCE COMPANY

CEMBE

D

9

 $\infty$ 

25 Ш NGINEERING

WE HEREBY STATE THAT WE ARE THE OWNERS OF THE LAND INCLUDED WITHIN THE SUBDIVISION SHOWN HEREON: THAT WE ARE THE ONLY PERSONS WHOSE CONSENT IS NECESSARY TO PASS A CLEAR TITLE TO SAID LAND; THAT WE CONSENT TO THE MAKING AND RECORDING OF THIS SUBDIVISION MAP AS SHOWN WITHIN THE DISTINCTIVE BORDER LINE. WE HEREBY DEDICATE TO PUBLIC USE FOR STREET AND PUBLIC UTILITY PURPOSES LOTS "A" THROUGH ME" TO PUBLIC USE FOR STREET AND PUBLIC USIVE TO ACCUST AND THE OWNERS OF LOTS IN THROUGH 11 INCLUSIVE, SE THROUGH 63 INCLUSIVE TO AND TO. ABUTTING THIS HIGHWAY AND DURING SUCH TIME WILL HAVE NO RIGHTS OF ACCESS EXCEPT THE GENERAL EASEMENT OF TRAVEL. ANY CHANGE OF ALIGNMENT OR WIDTH THAT RESULTS WY WASCATION THEREOF SHALL TERMINATE THIS CONDITION OF ACCESS AND TO. AND THE PART VACATED. WE ALSO HEREBY DEDICATE TO PUBLIC USE THE DRAINAGE EASEMENTS AS SHOWN HEREON, FOR CONSTRUCTION AND MAINTENANCE OF DRAINAGE FACILITIES. WE ALSO HEREBY DEDICATE TO PUBLIC USE THE DRAINAGE EASEMENT AS SHOWN HEREON, FOR CONSTRUCTION AND MAINTENANCE OF SEWER FACILITIES. WE ALSO HEREBY DEDICATE TO PUBLIC USE THE COUNTY OF RIVERSIDE LOT'G".

(1) ONE FOOT BARRIER STRIP, FOR ROAD, ACCESS CONTROL.

LINCOLN GARDENS LTD., A CALIFORNIA LIMITED PARTNERSHIP BY: VAN DAELE DEVELOPMENT CORPORATION, A CALIFORNIA CORPORATION

MICHAEL VAN DAELE PRESIDENT

BENEFICIARY

WELLS FARGO E BENEFICIARY L NO. 6312 OFF] BANK, UNDER FICIAL NATIONAL ASSOCIATION, A DEED OF TRUST RECORDED RECORDS. JANUARY 8. BANKING 1988 AS

DAVID E. RITCHIE

لA. VICE

# ACKNOWLEDGEMENT

CALIFORNIA RIVERSIDE S.S.

ON THIS 15 DAY OF 30 No 1717 BEFORE ME. THE UNDERSIGNED, A NOTARY PUBLIC IN AND FOR SAID STATE, PERSONALLY APPEARED MICHAEL VAN DAELE, PERSONALLY KNOWN TO ME (OR PROVED TO ME ON THE BASIS OF SATISFACTORY EVIDENCE) TO BE THE PERSON WHO EXECUTED THE WITHIN INSTRUMENT AS PRESIDENT OF VAN DAELE DEVELOPMENT CORPORATION, A CALIFORNIA CORPORATION THE CORPORATION THAT EXECUTED THE WITHIN INSTRUMENT ON BEHALF OF SAID CORPORATION, SAID CORPORATION BEING A GENERAL PARTNER OF THE LINCOLN GARDENS LTD., THE LIMITED PARTNERSHIP THAT EXECUTED THE WITHIN INSTRUMENT AND ACKNOWLEDGED TO ME THAT SAID CORPORATION EXECUTED THE SAME AS GENERAL PARTNER AND THAT SAID LIMITED PARTNERSHIP EXECUTED THE SAME COMMISSION EXPIRES:

IN AND FOR SAID STATE

PRINCIPAL RIVERSIDE PLACE OF COUNTY BUSINESS SI

NOTARY ACKNOWLEDGEMENT

STATE OF CALIFORNIA COUNTY OF RIVERSIBE camp s.s.

ON THIS AND OF JUNE. 1988 BEFORE ME SCHOOL RAVID E. NOTARY PUBLIC IN AND FOR SAID STATE PERSONALLY APPEARED DAVID E. RITCHIE JR., PERSONALLY KNOWN TO ME OR PROVED TO ME ON THE BASIS OF SATISFACTORY EVIDENCE TO BE THE PERSON WHO EXECUTED THE WITHIN INSTRUMENT AS VICE—PRESIDENT OF WELLS FARGO BANK, NATIONAL ASSOCIATION. A NATIONAL BANKING ASSOCIATION, AND ACKNOWLEDGED THAT THE ASSOCIATION EXECUTED THE SAME.

NOTARY IN AND FOR SAID STATE

보폭 ₹ PRINCIPAL PAVENSIBE COMMISSION PLACE OF EXPIRES BUSINESS may 26, 1990

# REPORT

PRELIMINARY SOIL THE 16TH DAY OF O SAFETY CODE OF REPORT WAS PREPARED BUUNE 1987 AS REQUIRED CALIFORNIA.

### BOARD 유 SUPERVISOR R'S STATEMENT

THE COUNTY OF RIVERSIDE, STATE OF CALIFORNIA, BY ITS BOARD OF SUPERVISORS HEREBY APPROVES THE TRACT MAP AND ACCEPTS THE OFFERS OF DEDICATION MADE HEREON FOR PUBLIC ROAD AND PUBLIC UTILITY PURPOSES, AND AS PART OF THE COUNTY MAINTAINED ROAD SYSTEM. THE AND SEWER EASEMENTS AS SHOWN HEREON ARE HEREBY NOT ACCEPTED.

COUNTY OF RIVERSIDE STATE OF CALIFORNIA CHAIRMAN OF THE BOARD OF SUPERV SUPERVISORS

ATTEST: GERALD A. CLERKUDF T A. MALONEY
F THE BOARD OF SUPER RVISORS

## COUNTY SURVE YOR

THIS MAP COMFORMS WITH THE REAND LOCAL ORDINANCES. I HERE AND FOUND IT TO BE SUBSTANTIATED TENTATIVE MAP OF TRACT NO. 22 THE BOARD OF SUPERVISORS ON FREING DECEMBER 15, 1989; AND THE CORRECT. THE REQUIREMENTS OF THE SUBDIVISION MAP ACT I HEREBY STATE THAT I HAVE EXAMINED THIS MAP STANTIALLY THE SAME AS IT APPEARED ON THE NO. 22649 AS FILED, AMENDED, AND APPROVED BY ORS ON DECEMBER 15, 1987, THE EXPIRATION DATE 89; AND THAT! AM SATISFIED THIS MAP IS TECHNICALLY PROFESSION. No. CE 12103

DATED: June 24, 1988

CERTIFICATE

Exp. 3-31-89
CIVIL

TAX

COLLECTOR'S

I HEREBY CERTIFY THAT ACCORDING TO THE RECORDS OF THIS OFFICE. AS OF THIS DATE, THERE ARE NO LIENS AGAINST THE PROPERTY SHOWN ON THE WITHIN MAP FOR UNPAID STATE, COUNTY, MUNICIPAL OR LOCAL TAXES OR SPECIAL ASSESSMENTS COLLECTED AS TAXES, EXCEPT TAXES OR SPECIAL ASSESSMENTS COLLECTED AS TAXES NOW A LIEN BUT NOT YET PAYABLE WHICH ARE ESTIMATED TO BE \$ 13 MOTOR OF THE PAYABLE WHICH DATED 10 BE \$ 13 MOTOR OF THE PAYABLE WHICH

ж. . Ха R. WAYNE WATTS, RIVERSIDE COUNTY TAX COLLECTOR Hallace DEPUTY

# BOND

I HEREBY CERTIFY THAT A BON HAS BEEN EXECUTED AND FILED THE COUNTY OF RIVERSIDE, CATHER COUNTY OF ALL TAXES, STATE ALL SPECIAL ASSESSMENTS COUTINE OF FILING OF THIS MAP A LIEN AGAINST SAID PROPERTISM BOND HAS BEEN DULY APPONENTISORS. BOND IN THE SUM OF \$ 13 400.00
LED WITH THE BOARD OF SUPERVISORS OF CALIFORNIA, CONDITIONED UPON THE ATE, COUNTY, MUNICIPAL OR LOCAL, AND COLLECTED AS TAXES, WHICH AT THE AP WITH THE COUNTY RECORDER ARE ERTY BUT NOT YET PAYABLE AND APPROVED BY SAID BOARD OF AND 무

BOND:

CLERK GERALD OF THE A. MALONEY BOARD OF SUPERVISORS

DEPUTY

R. WAYNE WATTS, RIVERSIDE COUNTY TAX COLLECTOR

## ENGINEER'S EMENT

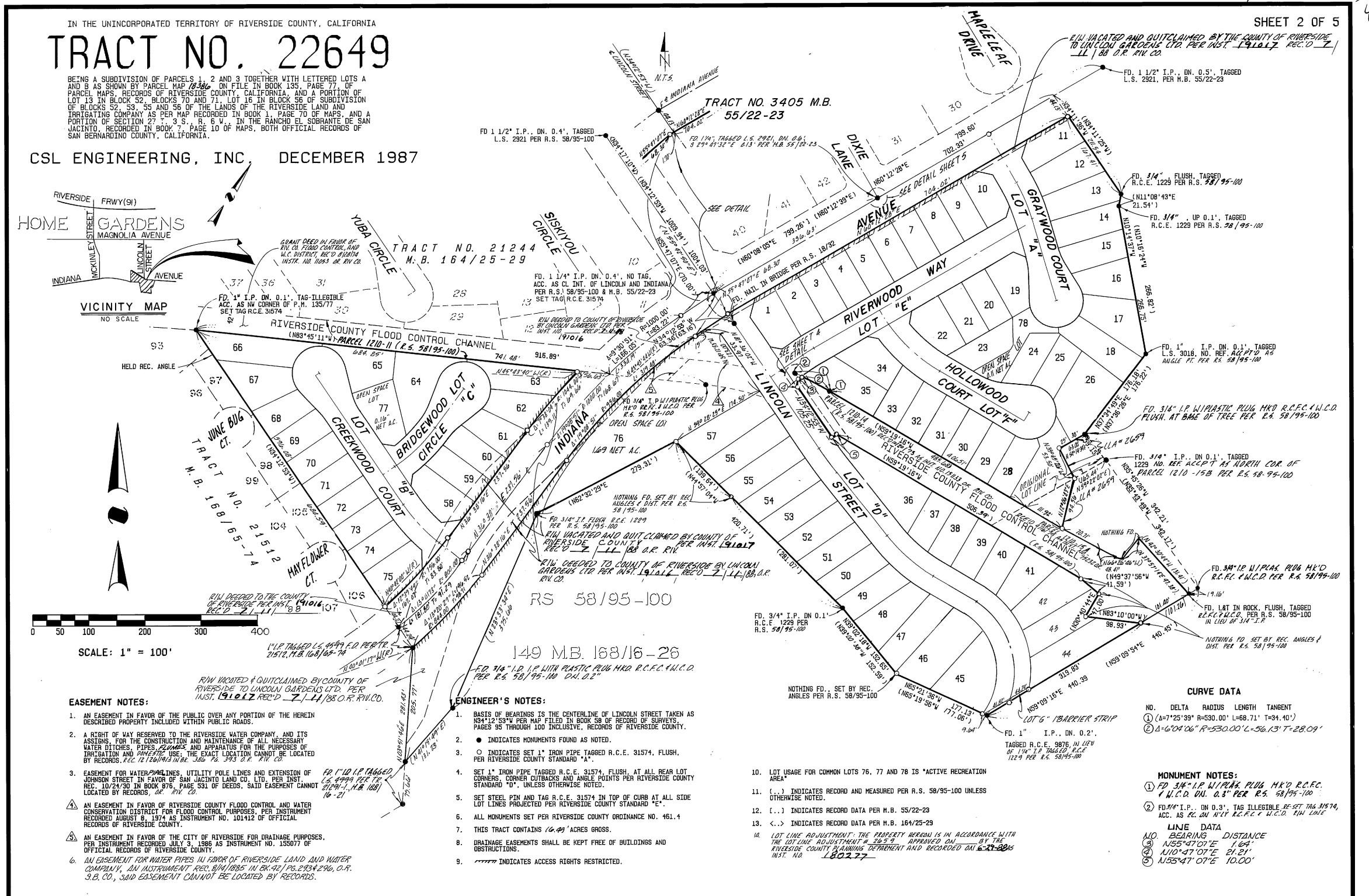
I HEREBY STATE . THAT I AM A ENGINEER FIXE STATE OF CALIFO CONSISTING OF FIVE (5) SHEET MADE UNDER MY SUPERVISION DATED: 6 - /3 SHOWN HEREON ACTUAL ARE CORRECTLY SHOWN, OR WILLE FROM RECORDATION OF THIS MAF SUFFICIENT TO ENABLE THE SUFFICIENT TO AM A REGISTERED CIVIL
ALIFORNIA AND THAT THIS MAP
SHEETS CORRECTLY REPRESENTS A SURVEY
ON DURING MAY 1987, THAT ALL
ACTUALLY EXIST AND THEIR POSITIONS
WILL BE IN PLACE WITHIN ONE (1) YEAR
S MAP. THE MONUMENTS WILL BE
E SURVEY TO BE RETRACED. THE SURVEY
SHOWN. 

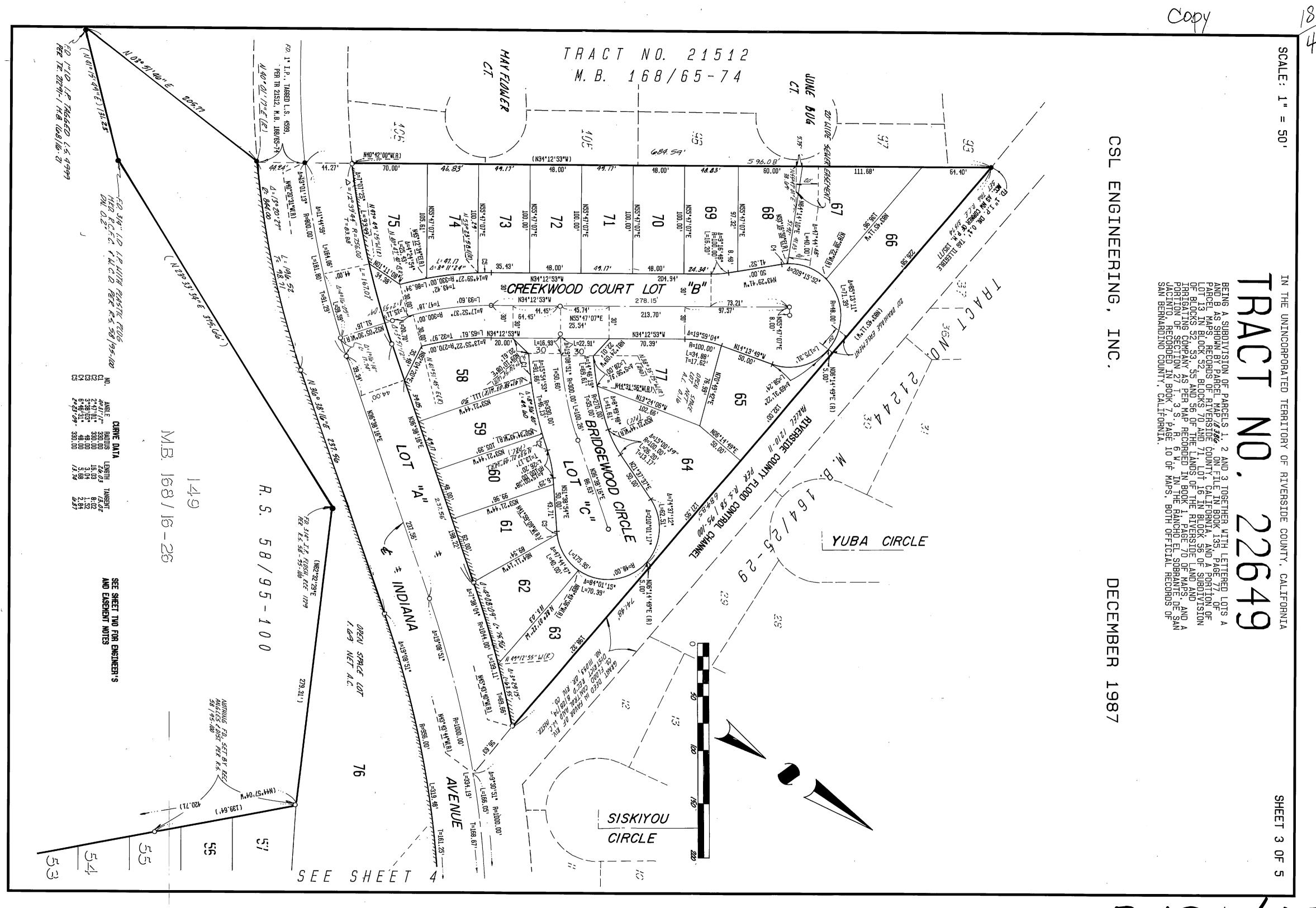
DAVID E. CORYELL REGISTERED CIVIL ENGINEER NO. 31574 EXPIRES 12/31/88



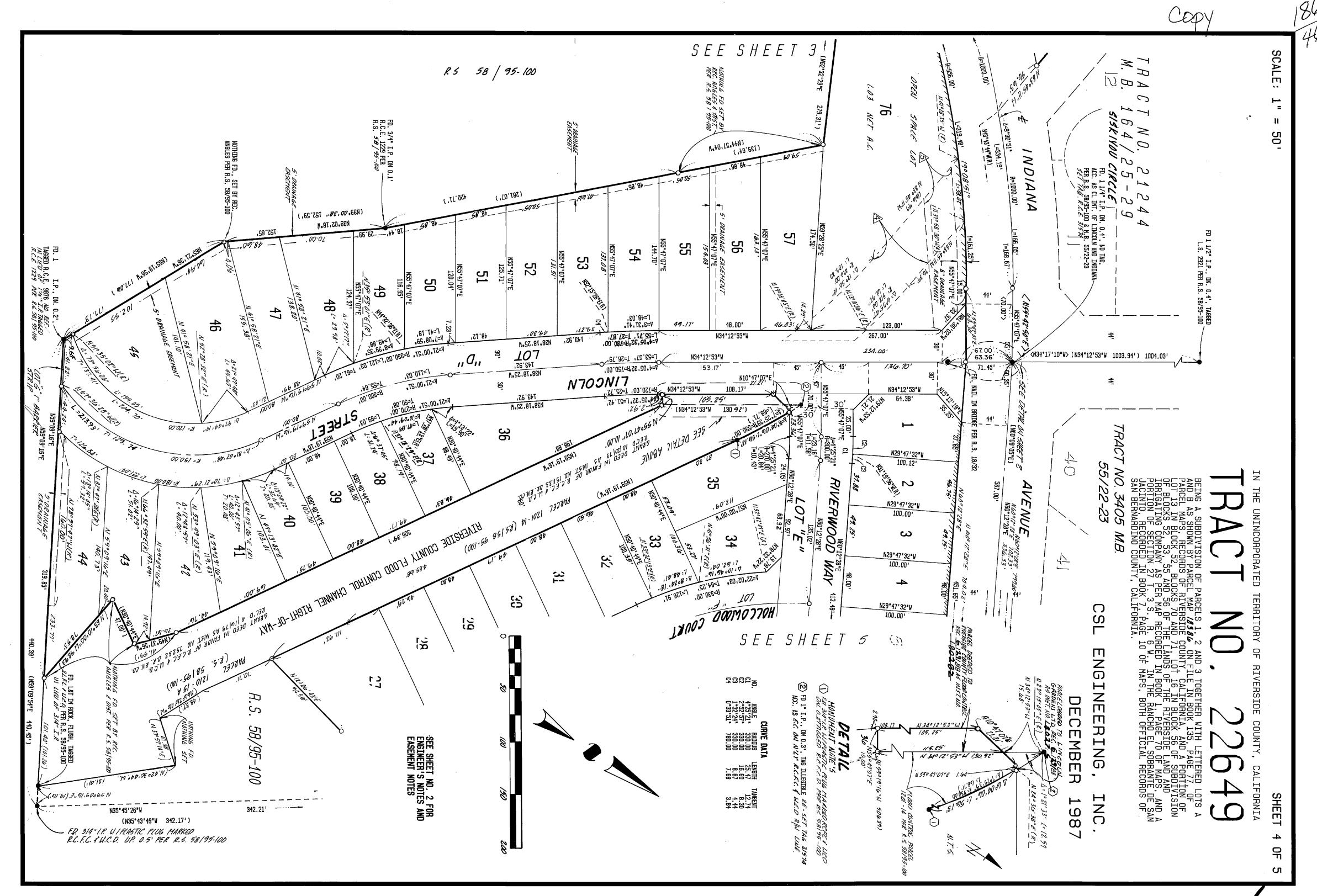
1

유 CI

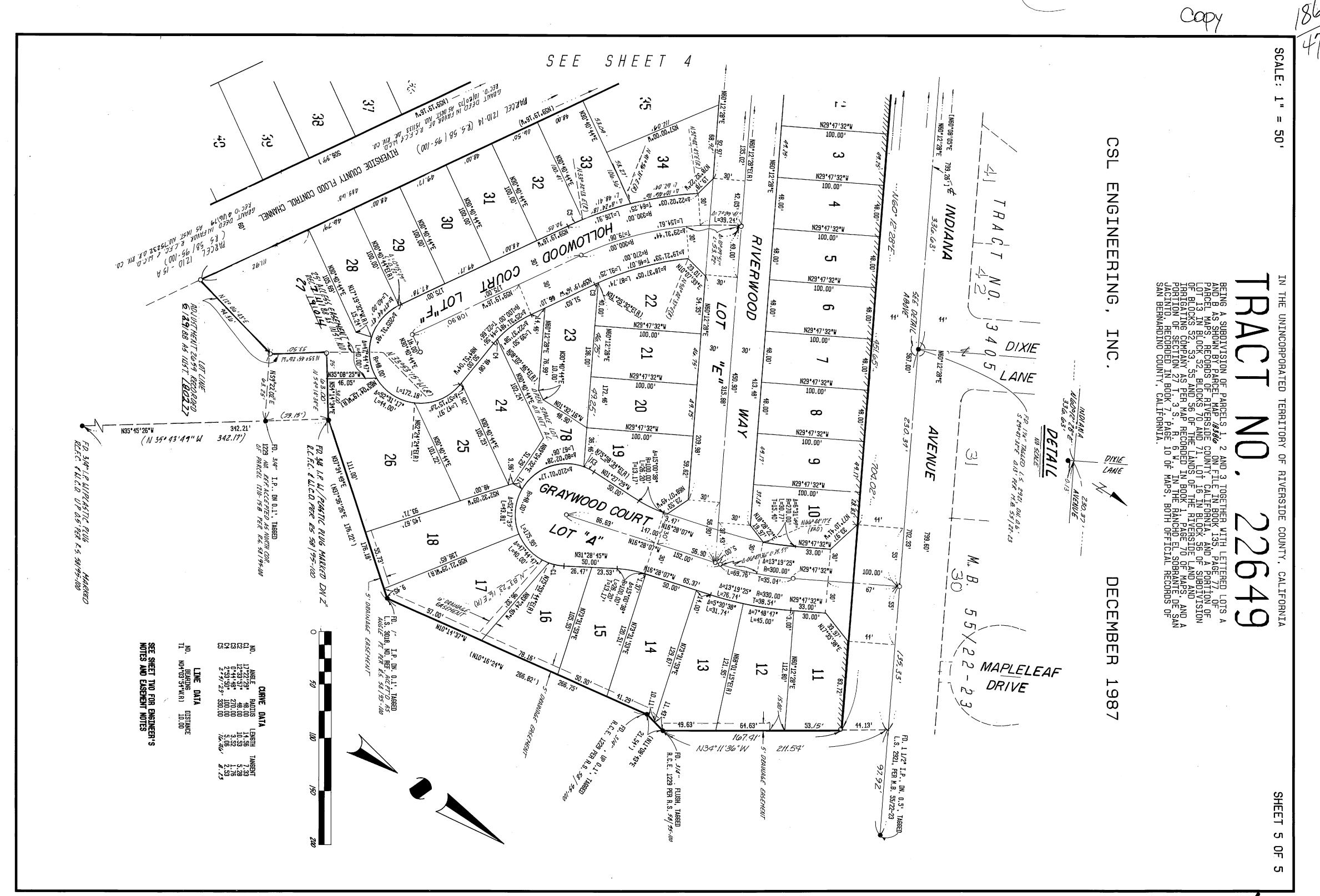




MB 186/45



MB186/46



MB 186/47