#### OWNER'S STATEMENT

We hereby stole that we are the owners of or have some right, title, or interest in the land included within the land subdivided as shown on the annexed map; that we are the only persons whose consent, is necessary to pass clear title to said land, and we consent to the preparation and recordation of this Subdivision Map as shown within the distinctive border line. We hereby dedicate to public use for street and public utility purposes, Lots "A" through "H" inclusive. Further, we the undersigned owners and our successors and assigns in interest hereby release and relinquish to the City of Riverside, a Municipal Corporation, all vehicular access rights appurtenant to Lots 29 through 49 on, over and across Orange Terrace Parkway and Lots 49 through 61 on, over and across Van Buren Boulevard adjoining said lots as shown on the annexed map. We hereby dedicate for the construction and maintenance of landscaping slopes and blockwalls, the easements designated as "LANDSCAPE, SLOPE And BLOCKWALL EASEMENT."

CENTEX REAL ESTATE CORPORATION, a Nevada
Any Paulance Maximum ar
ma St
NOTARY ACKNOWLEDGEMENT
STATE OF CALIFORNIA ) SS
COUNTY OF Quange ) 55
On this <u>10<sup>TL</sup></u> day of <b>January</b> , 19 <u>89</u> , before me, <b>Allen M. Alterno</b> , a Notary Public in and for said State, personally
appeared <u>performentation</u> (personally known to me) (proved to me on the basis of satisfactory evidence) to be the <b>Durklon</b> President, and
M. A. Uclicette (personally known to me) (proved to me on the basis of satisfactory evidence) to be the the sol. Secretary of Contex Beal
<b>Extraction</b> basis of satisfactory evidence) to be the <b>ASO</b> . Secretary of <u>Confex Beal</u> Corporation, the corporation that executed
the within instrument, and known to me to be the persons who executed the within instrument on behalf of the corporation therein named, and acknowledged to me that such corporation executed the within instrument pursuant to its by-laws or a resolution of its Board of Directors.
My commission expires _/-10-89 Witness my hand and official seal.
Notary Public in and for said State
SIGNATURE OMISSION
Pursuant to Section 66436 (c) (l) of the Subdivision Map Act, the following signatures have been omitted.
51 percent of the oil, gas, hydrocarbon and mineral substances underlying said land below 500 feet from the surface of the same, without right of surface entry as reserved by Mary H. Trautwein, et al in deed recorded August 7, 1964 as Instrument No. 96956, Official Records of Riverside County, California.
) Indicates an easement for sewer facilities in favor of the City of Riverside as dedicated on Tract 22551 as shown by map on file in Book 187 of Maps at pages 62 through 66 there- of, Records of Riverside County, California. (See sheets 3,9,5,6)
) Indicates an easement for telephone related uses in favor of GTE CALIFORNIA INCORPORATED Rec. Oct. 21, 1988 as Inst. No. 307024, O.R. Riv. Co., Calif (See Sheet 5) UTILITIES EASEMENT
The City of Riverside, being the owner of the following described easements hereby consents to the preparation and recordation of the annexed map.
) Indicates an easement for electric facilities in favor of the City of Riverside as dedicated on Tract 22551 as shown by map on file in Book 187 of Maps at pages 62 through 66 thereof, Records of Riverside County, California. (See sheets 3 & 4).
Dated: <u>JAN 18 (989</u> BILL D. CARNAHAN Director of Public Utilities By: <u>Utilities</u> By: <u>Utilities</u>
WATER FACILITIES CERTIFICATE
I hereby certify that the subdivider named on this map has deposited with the Western Municipal Water District of Riverside County, sufficient funds to cover required fees. Once the fire hydrants, water mains and service laterals have been installed and accepted by the District, the District will supply water to each lot. The easements shown are sufficient for all requirements of water

R.C.E. 17984, Chief Engineer

# IN THE CITY OF RIVERSI

**BEING A SUBDIVISION OF ALL OF** LOT 6 OF TRACT 22551 AS SHOWN BY MAP ON FILE IN BOOK 187 OF MAPS AT PAGES 62 THROUGH 66 THEREOF, RECORDS OF RIVERSIDE COUNTY, CALIFORNIA-IN SEC. 21, T.3S., R.4W., S.B.M. August 1987

U.F. DAVIDSON ASSOCIATES, INC. RIVERSIDE, CALIFORNIA

#### CITY CLERK'S CERTIFICATE

RESOLVED: That this map, consisting of  $\underline{six}(6)$  sheets be, and the same is hereby accepted as the final map of Tract <u>21834</u> and the streets and easements are hereby accepted as public streets and easements <u>except Lot "H" which is hereby accepted as l'Barrier Strip to deny</u> <u>Access from adjoining private property to Lot "E"</u> and the City Clerk is hereby authorized and directed to attest said map by signing her name thereto as City Clerk of the City of Riverside, State of California, and affix the official seal of said City thereto.

I hereby certify that the foregoing resolution was accepted by the Mayor and Council of the City of Riverside this 24th day of January, 19 89.

CORPORATED

UTILITIES CERTIFICATE

I hereby certify that the Subdivider named on this map has deposited with the City of Riverside, Public Utilities Department, sufficient funds or made the required arrangements and provisions for the installation of electric facilities necessary to provide service to all lots as shown on this map; and that all public utilities easements shown are sufficient for all requirements of the Electric Division of the Department of Public Utilities of the City of Riverside. Arrangements for water service must be made with the Western Municipal Water District.

Dated: JAN 18, 1989

#### CITY ENGINEER'S CERTIFICATE

I hereby certify that I have examined the within map; that the subdivision as shown hereon is substantially the same as it appeared on the tentative map of Tract <u>21834</u> which was approved by the Riverside City Planning Commission on <u>AUGUST 7, 1986</u> and any approved alterations thereof; that all provisions of the Subdivision Map Act (Division 2 of Title 7 of the California Government Code) and of Title 18 of the Riverside Municipal Code applicable at the time of the approval of the tentative map have been complied with; that I am satisfied that the map is technically correct; that the easements for sewers and drainage facilities as shown on the map have been approved; that plans for drains, drainage works, and sewers sufficient to protect all lots in the subdivision from flood have been approved; that a complete set of plans covering all improvements has been filed with the Department of Public Works and that the same have been checked and approved; and that all improvements have been completed in accordance with the approved plans or that the subdivider has entered into an agreement with the City of Riverside covering completion of all improvements and specifying the time for completing the same.

Dated Jan. 19, 1989

M.B.197/4

N

distribution.

Dated

IN THE CITY OF RIVERSIDE, COUNTY OF RIVERSIDE, CALIFORNIA

21834

ALICE A. HARE City Clerk of the City of Riverside, California

By alice a Hare

BILL D. CARNAHAN Director of Public Utilities

By: alieter B. Wirtfeld

BARRY BECK , R.C.E. 20900 City Engineer

By Bany Beel

SHEET 1 OF 6 SHEETS <u>RECORDER'S STATEMENT</u> Filed this 25th day of Augary 1989, at 2:00 P.M. in Book /97 of Maps at Pages 42-47 at the request of the <u>CITY CLERK</u> No. 24988 Fee: 4/600 WILLIAM E. CONERLY, County Recorder By: Augar, Deputy

City

Subdivision Guarantee: CONTINENTAL LAND TITLE CO.

#### CITY TREASURER'S CERTIFICATE

I hereby certify that according to the records of this office as of this date, the real property shown on this map is not subject to any special assessments, bonds, and/or liens which have not been paid in full.

This certificate does not include any special assessments, the bonds of which have not become a lien upon said property.

Dated \_\_\_\_\_\_\_\_

BARBARA J. STECKEL City Treasurer

By Sarbara Stechel

#### TAX COLLECTOR'S STATEMENT

I hereby **stole** .that according to the records of this office, as of this date, there are no liens against the property shown on the within map for unpaid State, County, Municipal or local taxes or special assessments collected as taxes.

Date January 10, 1989

R. WAYNE WATTS County Tax Collector

By Preter L. Mooneyham

#### SOIL REPORT

A preliminary soil report was prepared on <u>FEBRUARY 20,1987</u> as required by the Health and Safety Code of California, Section 17953 by \_\_\_\_\_\_ ARAGON GEOTECHNICAL CONSULTANT

#### TAX BOND STATEMENT

I hereby store that a bond in the sum of \$ has been executed and filed with the Board of Supervisors of the County of Riverside, California, conditioned upon the payment of all taxes, State, County, Municipal or local, and all special assessments collected as taxes which at the time of filing of this map with the County Recorder are a lien against said property, but not yet payable, and said bond has been duly approved by said Board of Supervisors.

Date

GERALD A. MALONEY Clerk of the Board of Supervisors CASH TAX BOND R. WAYNE WATTS County Tax Collector

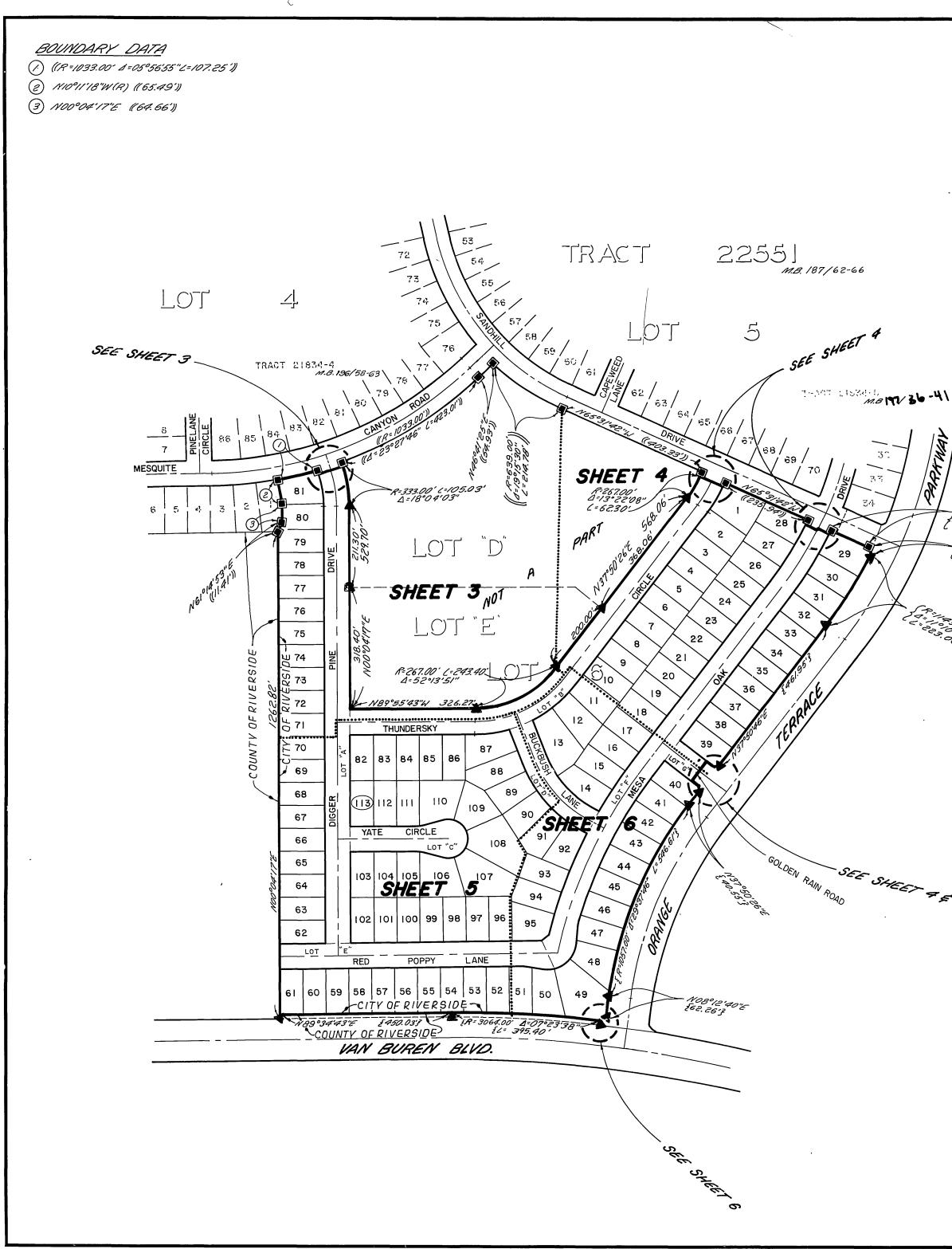
Reputy

#### SURVEYOR'S STATEMENT

I hereby state that I am a Licensed Land Surveyor of the State of California and that this map consisting of  $\underline{Six}$  (6) sheets correctly represents a survey made under my supervision during <u>Morch</u>, 1987 and that all monuments shown hereon actually exist and their positions are correctly shown or will be in place within one year from the recordation of this map. The monuments will be sufficient to enable the survey to be retraced. The survey is true and complete as shown.

Dated 1-9-89 L.S. 3018 Exe. 6-20.02 W.O. 88 10979







SHEET 2 OF 6 SHEETS

IN THE CITY OF RIVERSIDE, COUNTY OF RIVERSIDE, CALIFORNIA

834

BEING A SUBDIVISION OF ALL OF LOT 6 OF TRACT 22551 AS SHOWN BY MAP ON FILE IN BOOK 187 OF MAPS AT PAGES 62 THROUGH 66 THEREOF, RECORDS OF RIVERSIDE COUNTY, CALIFORNIA - IN SEC. 21, T.3S., R. 4W., S.B.M. August 1987

Scale: |"=200'

U.F. DAVIDSON ASSOCIATES, INC. RIVERSIDE, CALIFORNIA

- [N65031:42:4] \$109.58

<sup>7</sup>56

### SURVEYOR'S NOTES

.

Bearings are based upon the Westerly Line of Lot 6 of Tract 22551 as being NO0°04'17"E as shown by map on file in Book 187 of Maps at Pages 62 through 66 thereof, Records of Riverside County, California.

- Indicates I" I.P. with plastic plug stamped L.S. 3018, to be set flush per Tract 22551 M.B. 187 /62-66 Unless otherwise noted.
- Indicates I" I.P. with plastic plug stamped L.S. 3018, to be set flush per Tract 22551 M.B. 187 /62-66 and Tract 21834-4 M.B. 196 / 58-63 unless otherwise noted.


-- Indicates Set I" I.P. with plastic plug stamped L.S. 3018, flush unless otherwise noted. Set I"I.P. with plastic plug stamped L.S. 3018, flush unless otherwise noted at all rear lot corners and angle points in side lot lines.

Set nail and L.S. 3018 tag in top of curb at the prolongation of side lot lines.

{~} Indicates measured data, also record data per Tract 22551 M.B. 187/62-66

(~)) Indicates measured data, also record data per Tract 22551 M.B. 187/62-66 and Tract 21834-4 M.B. 196 / 58-63.

[[] Indicates Access Rights Restricted. This Tract contains 28.211 Acres



747791 B.M.

## SURVEYOR'S NOTES

5/3

Cery

Bearings are based upon the Westerly Line of Lot 6 of Tract 22551 as being N.00°04'17"E. as shown by map on file in Book 181 of Maps at pages 62 66 through thereof, Records of Riverside County, California.

- A Indicates I" I.P. with plastic plug stamped L.S. 3018, to be set flush per Tract 22551 M.B. 187/62-66 unless otherwise noted.
- Indicates I" I.P. with plastic plug stamped L.S. 3018, to be set flush per Tract 22551 M.B. 187 /62-66 and Tract 21834-4 M.B. 196 /58-63 unless otherwise noted.
- -- Indicates Set I"I.P. with plastic plug stamped L.S. 3018, flush unless otherwise noted.

Set I"I.P. with plastic plug stamped L.S. 3018, flush unless otherwise noted at all rear lot corners and angle points in side lot lines.

- Set nail and L.S. 3018 tag in top of curb at the prolongation of side lot lines.
- {~} Indicates measured data, also record data per Tract 22551 M.B. 187 /62-66
- (~)) Indicates measured data, also record data per Tract 22551 M.B. 187 162-66 and Tract 21834-4 M.B. 196 158-63 .
- 1" I.P. WITH PLASTIC 5TAMPED LS. JOIB, STAMPED LS. PER STAMPED LS. PER 18. 196 [58-63. 18. 196 [58-63. (A) Indicates an easement for electric facilities and sewer facilities in favor of the City of Riverside. (See Sheet 1)
- IIII Indicates Access Rights Restricted.

1" I.P. WITH PLASTIC PLUG STAMPED L.S. 3018, TO BE STAMPED L.S. 3018, TO BE SET FLUSH PER TR. 21834-4 SET FLUSH PER TR. 21834-4 M.B. 196 | 58-63

84

85

83

(1 R=1000'

<u> (( Δ= 17° 27'45)</u>

This Tract contains 28.271 Acres

SHEET 3 OF 6 SHEETS

IN THE CITY OF RIVERSIDE, COUNTY OF RIVERSIDE, CALIFORNIA

RACT 21834

BEING A SUBDIVISION OF ALL OF LOT 6 OF TRACT 22551 AS SHOWN BY MAP ON FILE IN BOOK /87 OF MAPS THROUGH 66 THEREOF, RECORDS OF AT PAGES 62 RIVERSIDE COUNTY, CA. - IN SECTION 21, T.3S., R.4W., *S*,*B*,*M*,

U.F. DAVIDSON ASSOCIATES, INC.

57

58

<\*.5<sub>64</sub>8>,

59

\*\* J= 304.831/2

L:235.00')

0<sub>R</sub>

60

61

\ (100.00iv

4

Ŀ

SHEI

SEE

165°31'42" W ((403.33'4)

N. S.S. Ok. Ok.

56

MR boo

 $3^{2}$ 

NROS

76

140° 41253

ROAD

77

T= 391.62' 11

1

78

L: 44: 74.11

CANYON

-i 196158-63

79

"A" L= 746.52'

MESQUITE

N63°37'02"", MR (R=29.50)

((Δ=00°50'30")) (L=0.43'))

80

87

82

L= 304.78'

A= 42° 46 21"

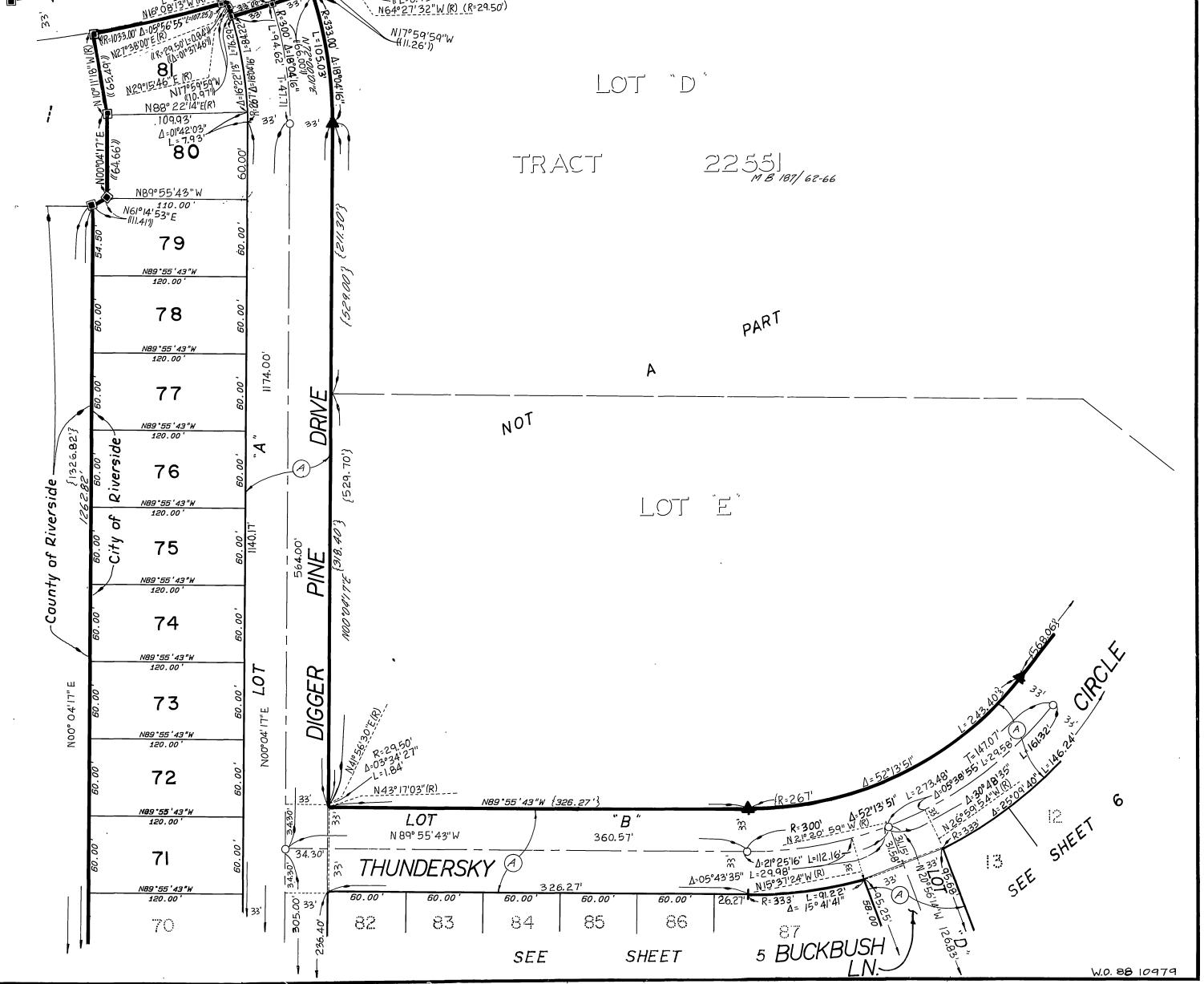
CT L. LOT

2.02°

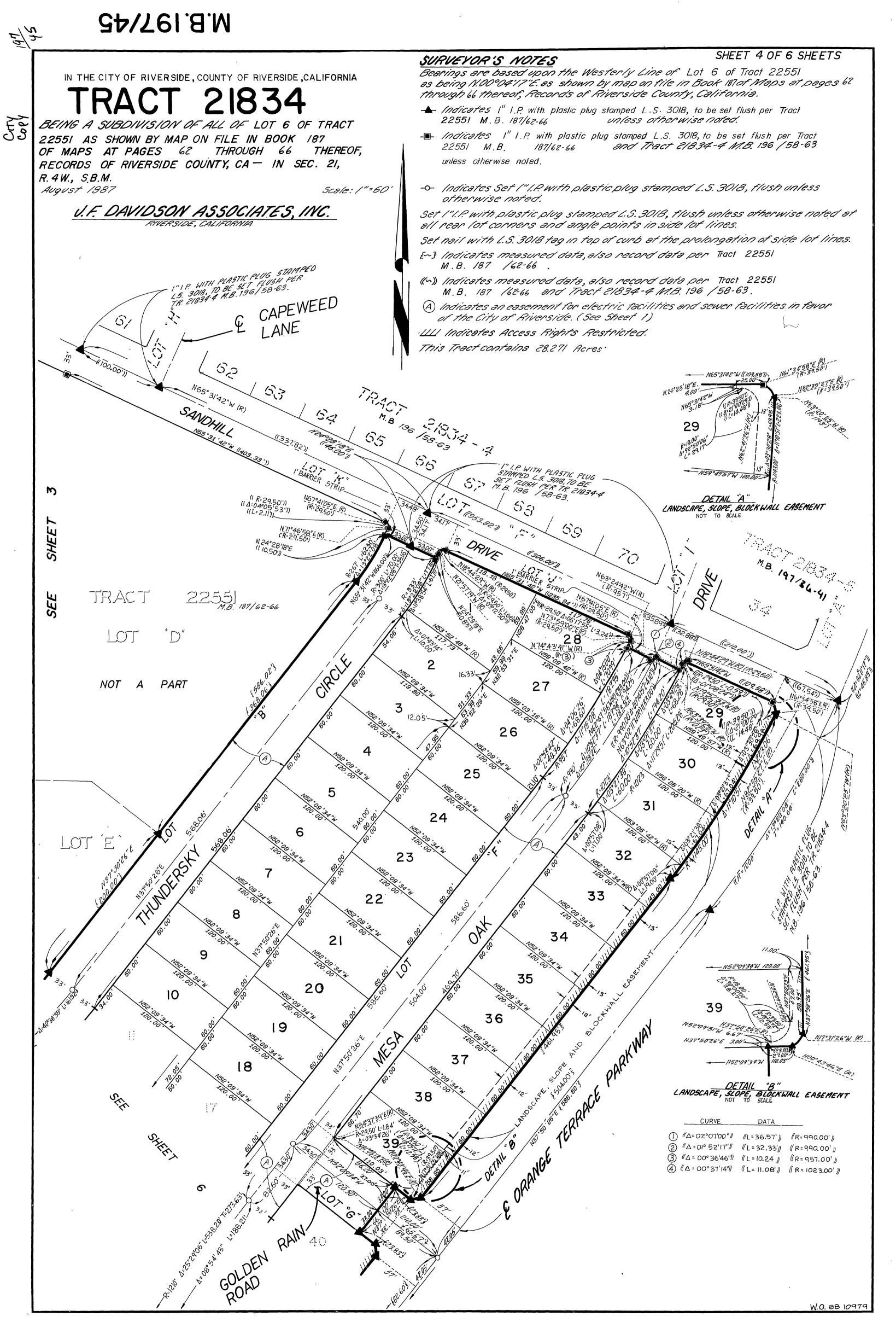
RIVERSIDE, CALIFORNIA

August 1987

Scale: ["=60'

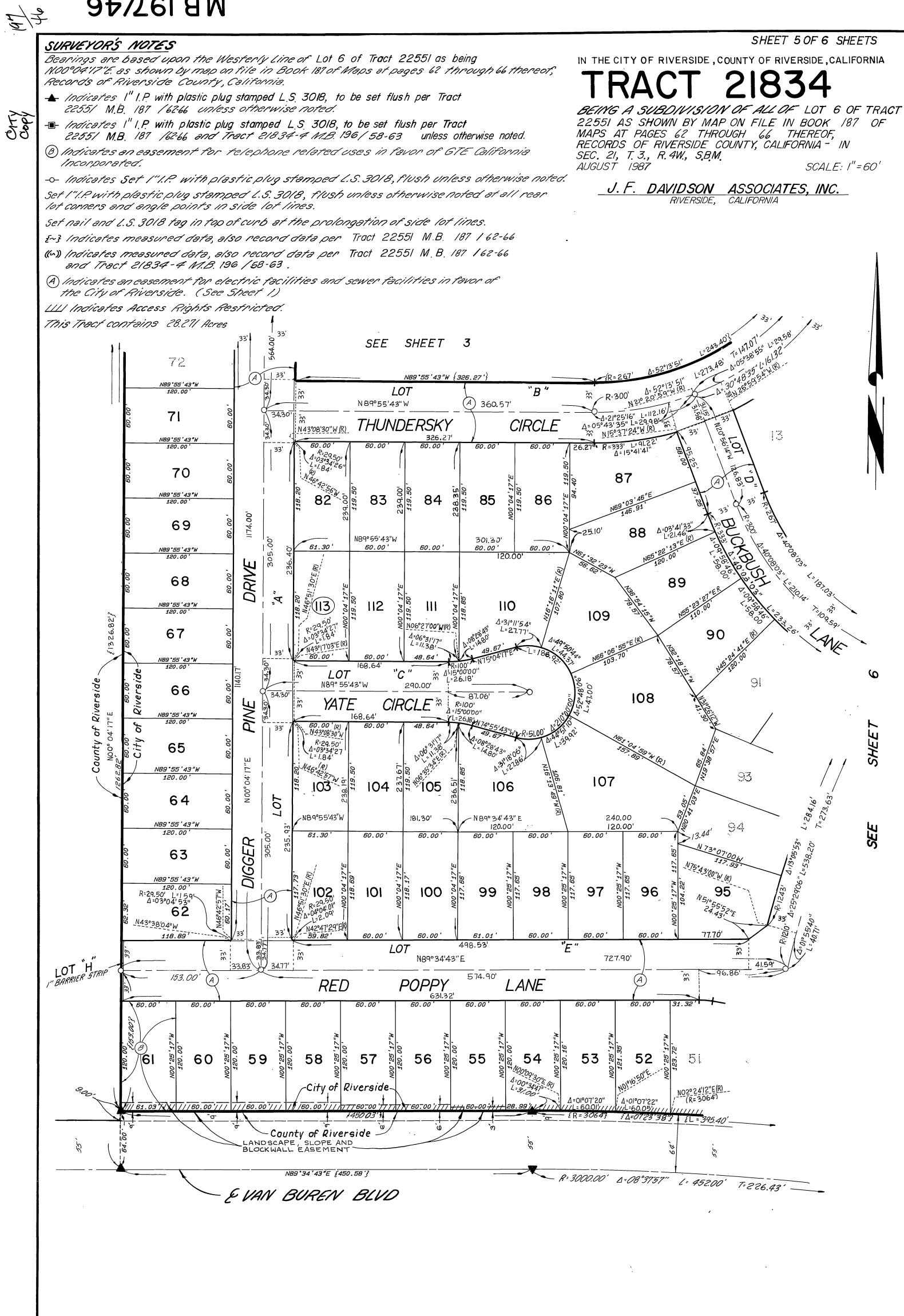




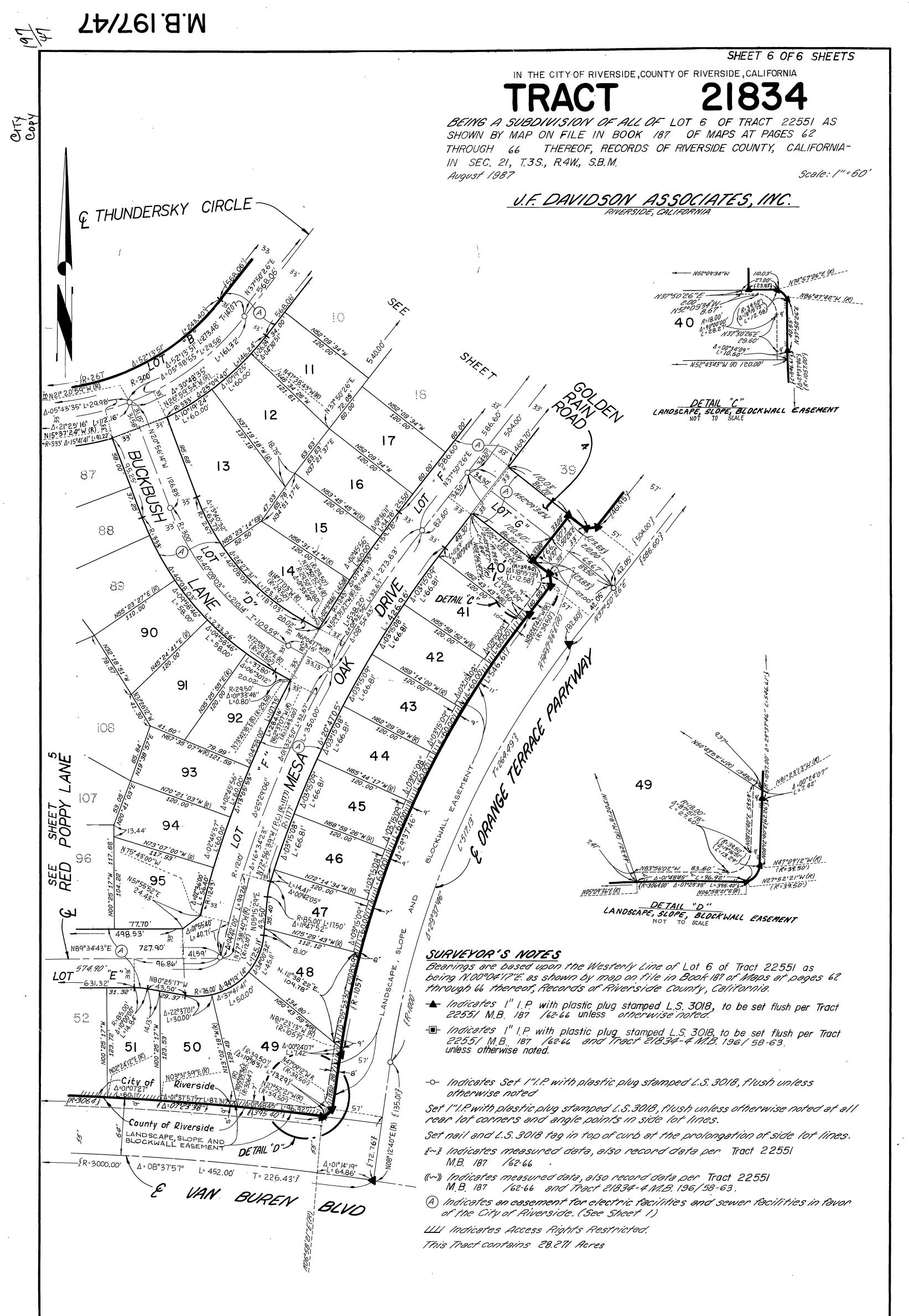




# 97/701.8.M







, **,** 

•

W.O. 88 10979

