## **→** N S

DIVISION OF IN BOOK 103 PORTIONS OF PARCELS 1,2, & 3 OF PAGES 1 THROUGH 5, INCLUSIVE, OF OF RIVERSIDE COUNTY, CALIFORNIA. MAP NO. RECORDS

CHURCH ENGINEERING, JANUARY, 1988 INC

> SHEET 9F 6 SHEETS

FILED THIS 33 MAY OF LEED 1990.
AT 8:30 K. M. IN BOOK 214 OF MAPS.
AT PAGES HO-45 AT THE REQUEST OF THE CLERK OF THE BOARD.
FEE: CONERLY. COUNTY RECORDER
BY OF THE BOARD.
INSURANCE COMPANY

ENGINEER'S STATEMENT:

I HEREBY STATE THAT I AM A REGISTERE CALIFORNIA AND THAT THIS MAP CONSISTIN A SURVEY MADE UNDER MY SUPERVISION DUR MONUMENTS SHOWN HEREON ACTUALLY EXIST OR WILL BE IN ACCORDANCE WITH THE TERM MONUMENTS WILL BE SUFFICIENT TO ENABLE SURVEY IS TRUE AND COMPLETE AS SHOWN. TRED CIVIL ENGINEER OF THE STATE OF THE STATE OF THE OF THE STATE OF THE OF THE STATE OF THE OF THE SURVEY TO BE RETRACED. THIS

HE.

WE HEREBY STATE THAT WE ARE THE OWNERS OF THE LAND INCLUDED WITHIN THE SUBDIVISION SHOWN HEREON; THAT WE ARE THE ONLY PERSONS WHOSE CONSENT IS NECESSARY TO PASS A CLEAR TITLE TO SAID LAND; THAT WE CONSENT TO THE MAKING AND RECORDING OF THIS SUBDIVISION MAP AS SHOWN WITHIN THE DISTINCTIVE BORDER LINE. WE HEREBY DEDICATE TO PUBLIC USE FOR STREET AND PUBLIC UTILITY PURPOSES LOTS "A" THROUGH "D". INCLUSIVE.

AS A CONDITION OF DEDICATION OF LOT "A", LAKEPOINTE DRIVE,
AS A CONDITION OF DEDICATION OF LOTS 44 AND 45 ABUTTING THIS HIGHWAY DURING SUCH TIME WILL HAVE NO RIGHTS OF ACCESS EXCEPT THE GENERAL EASEMENT OF TRAVEL. ANY CHANGE OF ALIGNMENT OR WIDTH THAT RESULTS IN THE VACATION VACATED, ALSO EXCEPTING THE 40.00 WIDE ACCESS OPENING IN LOT "45 AS SHOWN ON THIS MAP.

WE ALSO HEREBY DEDICATE TO THE COUNTY OF RIVERSIDE LOTS "E" AND "F", ONE FOOP BARRIER STRIP, FOR ROAD AND ACCESS CONTROL.

WE ALSO HEREBY DEDICATE TO THE COUNTY OF RIVERSIDE LOTS "E" AND "F", ONE FOOP WE ACCESS CONSTRUCTION AND MAINTENANCE OF STORM DRAIN FACILITIES.

WILLIAM G. CHURCH. R.C.E. 14488
MY REGISTRATION EXPIRES MARCH 31. 1993. 

SURVEYOR'S

LAKE BY:

HILLS 130 ASSOCIATES, WOODCREST DEVELOPMENT GENERAL PARTNER,

A CALIFORNIA OF RIVERSIDE.

GENERAL , INC. A

PARNERSHIF CALIFORNI/

ס ≺

, AB

VICE PF

PRESIDENT

BY:

8

The

MUMON ASS'T SECRETARY

THIS MAP CONFORMS WITH THE REQUIREMENT ORDINANCES. I HEREBY STATE THAT IH MY DIRECTION AND FOUND TO BE SUBSTANTENTALIVE MAP OF TRACT NO. 23.40. AS BOARD OF SUPERVISORS ON JUNE 7. 1971. IREMENTS OF THE SUBDIVISION MAP ACT AND LAT THIS MAP HAS BEEN EXAMINED BY ME OR UN STANTIALLY THE SAME AS IT APPEARED ON THE AS FILED. AMENDED AND APPROVED BY THE 7. 1988. THE EXPIRATION DATE BEING JUNE IS MAP IS TECHNICALLY CORRECT.

DATED

CE 1210

BOARD OF SUPERVISORS STATEMENT:

THE COUNTY OF RIVERSIDE, STATE OF CHEREBY APPROVES THE TRACT MAP AND A HEREON FOR PUBLIC ROAD AND PUBLIC UCOUNTY MAINTAINED ROAD SYSTEM. THE ACCEPTED. CAL ACC ACC HE : LIFORNIA, BY IT'S BOARD OF SUPERVISO CEPTS THE OFFERS OF DEDICATION MADE CLITY PURPOSES, AND AS PART OF THE STORM DRAIN EASEMENTS ARE HEREBY NOT

IRUSTEE:

SECURITY PACIFIC NA
UNDER DEED OF TRUST
OF OFFICIAL RECORDS

TIONAL BANK, RECORDED \_\_\_

➣

NATIONAL

BAN 1

686 1KING

AS INSTE

ATION. RUMENT

TRUSTEE

ACKNOWLEDGEMENT:

CALIFORNIA)

ВΥ:

Q

6

70

VICE

PRESIDENT

BY:

Bours 1887 SEC

FULL

SERVICE

INC

≻

CALIFORN

CORP

PARTNER.

VI 92

PRESIDENT

윘 OF OF CALIFORNIA

ATTEST:
GERALD A.
CLERK OF Mu 90 h

В,

ON THIS DAY OF CHARACTER. 1989. BEFORE ME. 30 E.

A NOTARY PUBLIC IN AND FOR SAID STATE, PERSONALLY APPEARED FOR ME ON THE BASIS OF SATISFACTORY EVIDENCE) TO BE THE VICE PRESIDENT AND ASS'T SECTETARY. RESPECTIVELY, OF WOODCREST DEVELOPMENT OF RIVERSIDE, INC., THE CORPORATION THAT EXECUTED THE WITHIN INSTRUMENT AND KNOWN TO ME (OR PROVED TO ME ON THE BASIS OF SATISFACTORY EVIDENCE) TO BE THE PERSONS WHO EXECUTED THE WITHIN INSTRUMENT ON BEHALF OF SAID CORPORATION, SAID CORPORATION BEING KNOWN TO ME (OR PROVED TO ME ON THE BASIS OF SATISFACTORY EVIDENCE) TO BE THE PERSONS WHO EXECUTED THE CORPORATION EXECUTED THE WITHIN INSTRUMENT AND ACKNOWLEDGED TO ME THAT SUCH CORPORATION EXECUTED THE SAME AS SUCH GENERAL PARTNER AND THAT SUCH GENERAL PARTNER AN

XVI VIS IVO H I

I HEREBY CERTIFY DATE, THERE ARE STATE, COUNTY, M TAXES:

MUNICIPAL (

CORDING TO THE OR LOCAL TAX

HE RECORDS OF THIS OFFICE, AS PROPERTY SHOWN ON THE WITHIN (ES OR SPECIAL ASSESSMENTS COL

DLLECTED AS

COLLECTOR,

ဟ

CERTIFICATE:

NOTARY PUBLIC IN AND FOR SAID ST (PRINTED NAME) MY PRINCIPAL PLACE OF BUSINESS I MY COMMISSION EXPIRES //-13

SAID STATE

WITNESS MY HAND

NOTARY

ACKNOWLEDGEMENT:

유

CALIFORNIA)

R. WAYNE WATTS COUNTY TAX COLLECTOR

JKUMBULLY DEPUTY

I HEREBY CERTIFICATE:

I HEREBY CERTIFY THAT A BOND IN THE SUM OF \$ . HAS BEEN EXECUTED AND FILED WITH THE BOARD OF SUPERVISORS OF THE COUNTY OF RIVERSIDE, C'ALIFORNIA. CONDITIONED UPON THE PAYMENT OF ALL TAXES, STATE, COUNTY, MUNICIPAL OR LOCAL, AND ALL SPECIAL ASSESSMENTS COLLECTED AS TAXES WHICH AT THE TIME OF FILING OF THIS MAP WITH THE COUNTY RECORDER ARE A LIEN AGAINST SAID PROPERTY BUT NOT YET PAYABLE AND SAID BOND HAS BEEN DULY ARROVED BY THE BOARD OF SUPERVISORS.

DATED:
GERALD A. MALONEY
CLERK OF THE BOARD OF S SUPERVISORS

PEPUTY

ELECTION BY DEFER PAYMENT OF DRAINAGE FEES

NOTICE OF ELECTION BY LAND DIVIDER TO D
NOTICE IS HEREBY GIVEN THAT THIS PROPER
AREA DRAINAGE PLAN WHICH WAS ADOPTED BY
COUNTY OF RIVERSIDE PURSUANT TO SECTION
66483. ET. SEQ. OF THE GOVERNMENT CODE
FEES FOR SAID DRAINAGE AREA. ERIY IS LOCATED IN THE SOUTHWEST RIVERSIDE BY THE BOARD OF SUPERVISORS OF THE ON 10-25 OF ORDINANCE 460 AND SECTION E AND SAID PROPERTY IS SUBJECT TO

NOTICE IS FURTHER GIVEN THAT, PURSUANT TO SECTION 10.25 OF ORDINANCE 460, THE LAND DIVIDER HAS ELECTED TO DEFER PAYMENT OF THE DRAINAGE FEE TO THE TIME OF ISSUANCE OF A GRADING OR BUILDING PERMIT FOR SAID PARCELS AND THAT THE OWNER OF EACH PARCEL, AT THE TIME OF ISSUANCE OF EITHER A GRADING OR BUILDING PERMIT, SHALL BE REQUIRED TO PAY THE FEE REQUIRED AT THE RATE IN EFFECT AT THE TIME OF ISSUANCE OF THE ACTUAL PERMIT.

STIOS REPORT:

ON THIS 18 DAY OF AUGUST. 1989, BEFORE ME, BEVELLY D'AMOLE A NOTARY PUBLIC IN AND FOR SAID STATE, PERSONALLY APPEARED THOMAS FALLES.

AND WILLIAM SEITZ. PERSONALLY KNOWN TO ME (OR PROVED TO ME ON THE BASIS OF SATISFACTORY EVIDENCE) TO BE THE VICE PRESIDENT AND VICE OR PROVED TO ME ON THE BASIS OF SATISFACTORY EVIDENCE) TO BE THE PERSONS WHO EXECUTED THE WITHIN INSTRUMENT ON BEHALF OF SAID CORPORATION AND ACKNOWLEDGED TO ME THAT SUCH CORPORATION EXECUTED THE SAME.

STATE OF

CALIFORNIA)

SS

ACKNOWLEDGEMENT:

A PRELIMINARY SOILS REPORT AS REQUIRED BY THE HEALTH WAS PREPARED ON AND SAFETY CODE OF CALIFORNIA OF

BΥ: GeoSo1

SIGNATURE OMISSIONS

PURSUANT TO SECTION 66436 OF THE FOLLOWING OWNERS OF EASE! MENTS AND IVISION MAP ACT. THE SIGNATURES OF OR OTHER INTERESTS HAVE BEEN OMITTED

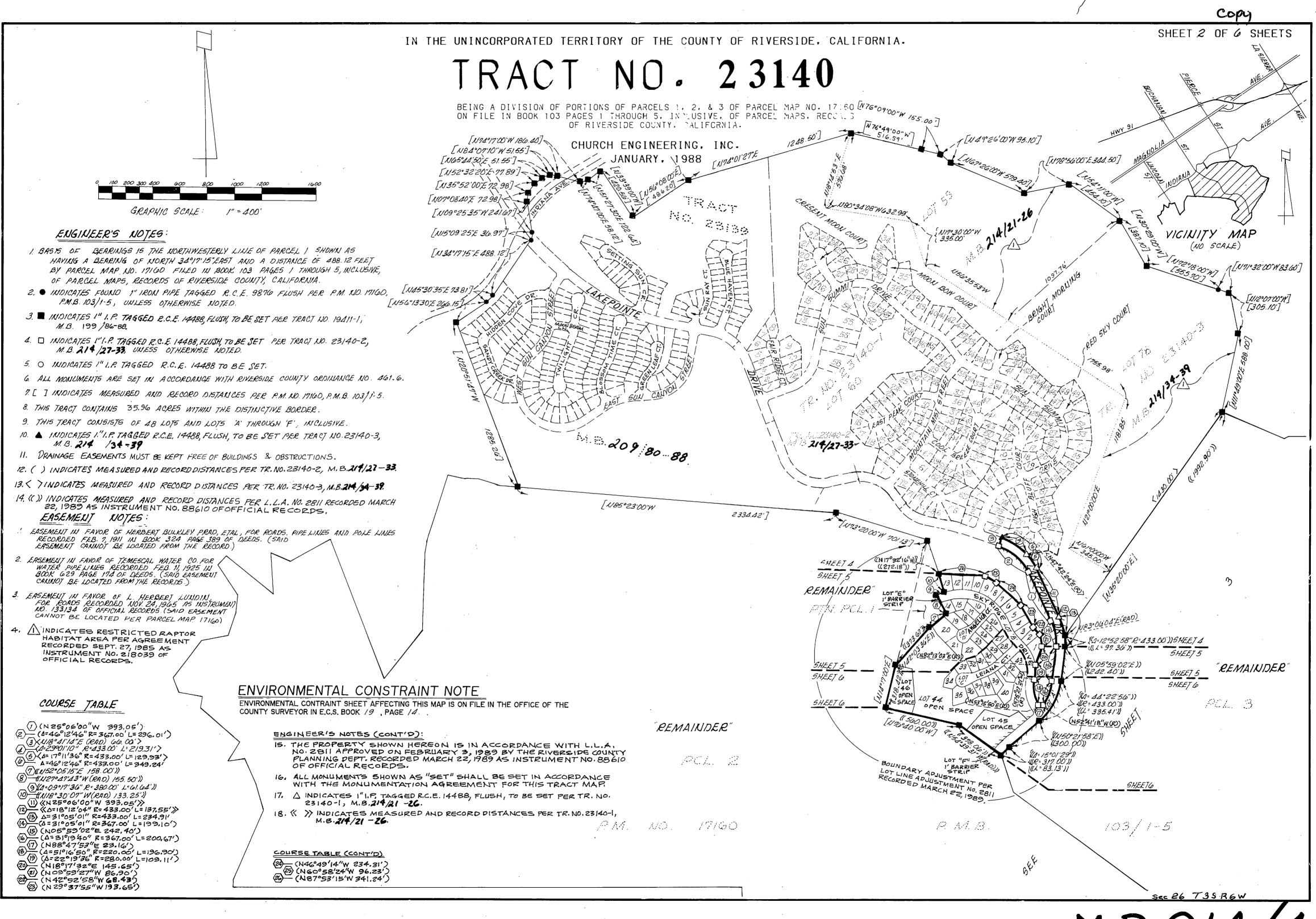
HERBERT BULKLEY, ET AL AND POLE LINE PURPOSES 389 OF DEEDS, RECORDS OF RIVERSIDE F AN EASEMENTS FOR ROADS, PIPE LINES EBRUARY 7, 1911 IN BOOK 324, PAGE COUNTY, CALIFORNIA.

HÉRBERT OVEMBER 2: ECORDS OF RIVER SI S AS INSTRUMENT |
IDE COUNTY, CAL ⊒ZΨ. 214

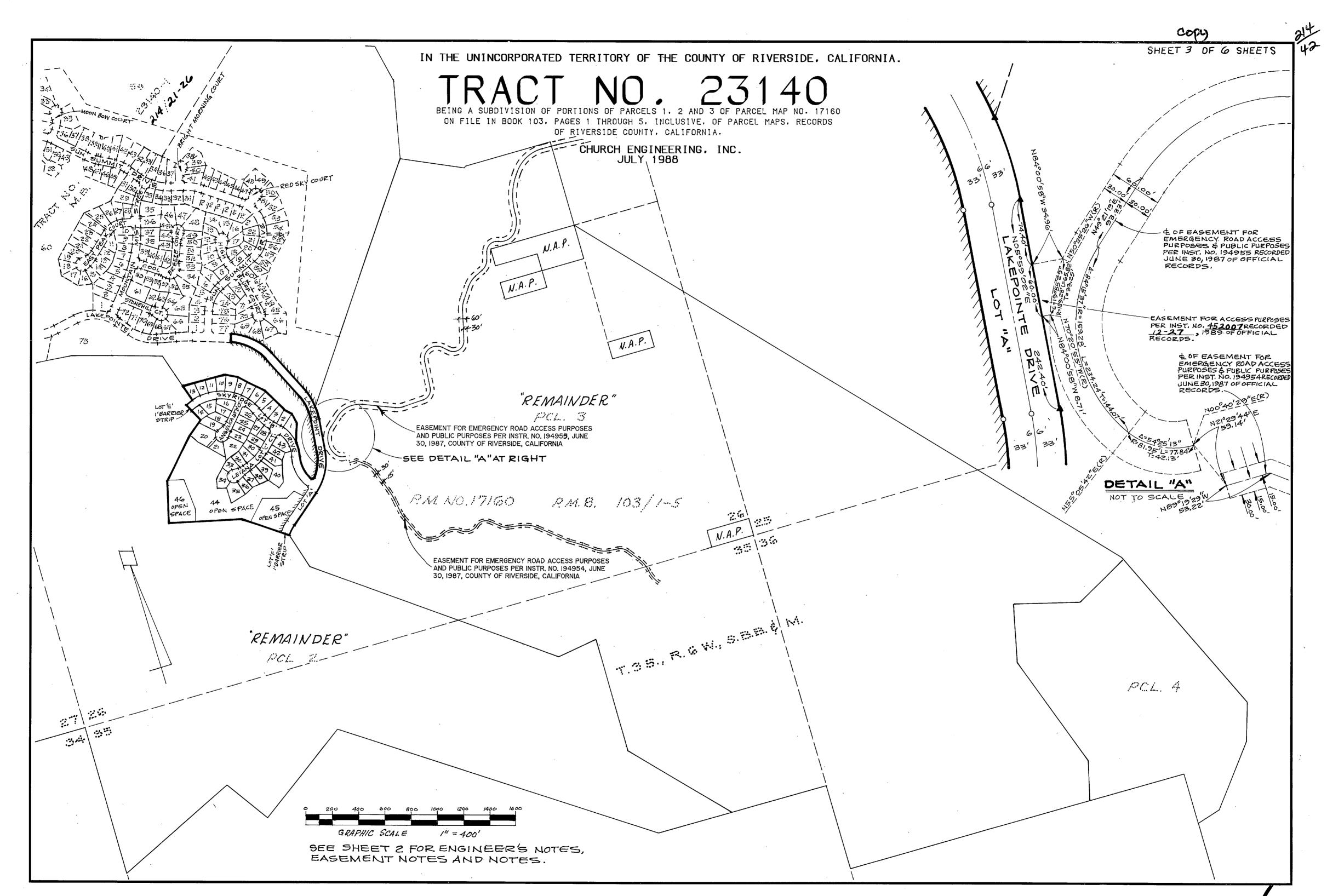
NOTARY PUBLIC JA NOTARY PUBLIC JA (PRINT MY PRINCIPAL PLA MY COMMISSION EX NTED NAME)
LACE OF BUSINESS
EXPIRES STATE W<sub>S</sub> IN OR AN

WITNESS

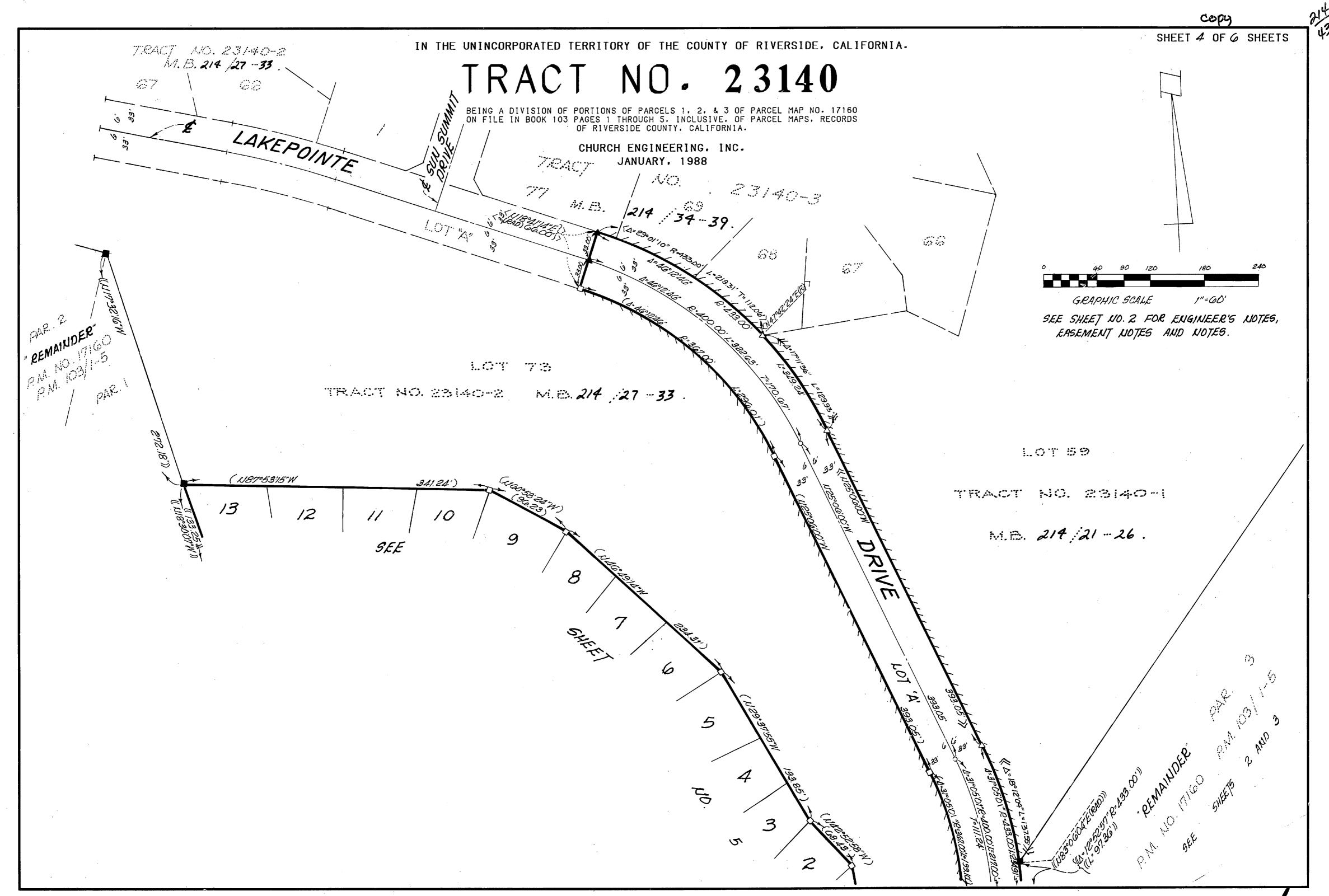
SEMENT FOR ROAD PURPOSES RECORDED
133134 OF OFFICIAL RECORDS,
ORNIA.



MB214/41

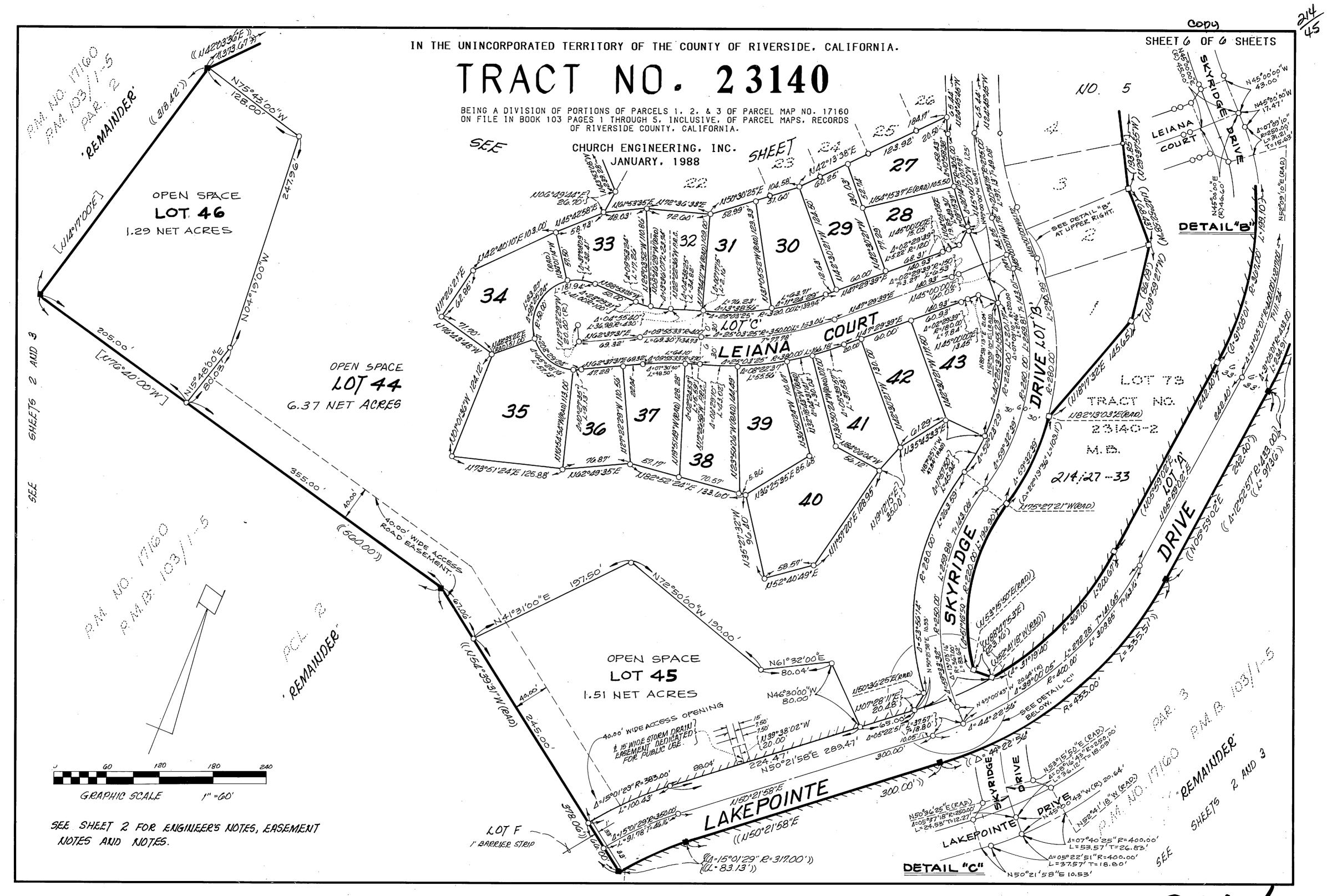


MB214/42



MB 214/43

MB214/44



MB 214/45