# M.B. 297 / 69

2/09

らし

1	IN THE CITY OF	RIVERSIDE, RIVE	ERSIDE COUNTY, S	TATE OF CALIFORNIA		SHEET 1 OF 7 SHEETS
(	TR,	4 <i>CT</i>	NO. 2	8930		FILED THIS DAY OF OCT , 2000.
. 1	PORTIONS OF LOTS 3 AN 4 IN BLOCK 36, THE S AS GENTIAN AVENUE AN BEING THE ALESSANDRO 13 THEREOF, OF MAPS, IN	SOUTHERLY ON ND AN UNNAM TRACT, AS S RECORDS OF	NE-HALF OF AN 1ED STREET KNO SHOWN BY MAP	UNNAMED STREE OWN AS COLE AV ON FILE IN BOO NO COUNTY, CAL	T KNOWN ENUE, ALL K 6 PAGE	AT <b>8:00 A</b> .M. IN BOOK <b>297</b> OF TRACT MAPS, AT PAGE <b>69-75</b> . AT THE REQUEST OF THE RIVERSIDE CITY CLERK. NO. <b>2000 - 402580</b> FEE <b>18.00</b> GARY ORSO, COUNTY ASSESSOR, CLERK AND RECORDER BY: <b>1990</b> , DEPUTY
OWNER'S STATEMENT	ENGINEERS RIVERSIDE, CA			DECEM		SUBDIVISION GUARANTEE: FIRST AMERICAN TITLE COMPANY
	RS OF THE LAND INCLUDED WITHIN THE SUBDIVISI		<u>_</u> <u>C</u>	ITY CLERK'S CERTIFIC	CATE	
HEREON; THAT WE ARE THE ONLY PERSONS	WHOSE CONSENT IS NECESSARY TO PASS A CLE WHOSE CONSENT IS NECESSARY TO PASS A CLE ING AND RECORDING OF THIS TRACT MAP AS SHO	AR TITLE TO	TH	E FINAL TRACT MAP NO. 28930		S, BE, AND THE SAME IS HEREBY ACCEPTED AS,
WE HEREBY RESERVE FOR PRIVATE STREET	AND PRIVATE UTILITY PURPOSES, LOTS "A" THROU	CH "I"		T'S "K" AND "M" AND "N" ARE RPOSES.	HEREBY ACCEPTED F	OR PUBLIC STREET AND PUBLIC UTILITY
INCLUSIVE, AND LOT "L".	PUBLIC STREET AND PUBLIC UTILITY PURPOSES, L		"5"			"6' P.U.E.", "5'X24' P.U.E.", "5'X27' P.U.E., STRUCTION AND MAINTENANCE OF ELECTRIC
AND "M" AND "N".			AN			IE PASSAGE OF AIRCRAFT OVER LOTS 1 THROUGH EBY ACCEPTED.
INCLUSIVE AND LOT "L".	PUBLIC UTILITY PURPOSES, LOTS "A" THROUGH "N		FO	R OPEN SPACE PURPOSES.	·	OUGH 192, INCLUSIVE, ARE HEREBY ACCEPTED
	RSIDE FOR CONSTRUCTION AND MAINTENANCE OF NCLUSIVE, AND THE EASEMENT DESIGNATED AS 15		EAS THE	SEMENT AND 13' SEWER EASEM E SANITARY SEWER FACILITIES.	IENT ARE HEREBY ACC	EASEMENT DESIGNATED AS 15' SEWER CEPTED FOR CONSTRUCTION AND MAINTENANCE OF
SAID LAND IN IT'S NATURAL CONDITION, TO D	RSIDE FOR PUBLIC PURPOSES, TO PRESERVE AND BE KEPT FREE OF BUILDINGS, STRUCTURES, MATE DEPOSIT, THE AREA DESIGNATED AS "OPEN SPACE S DO NOT INCLUDE ANY RIGHT OF ACCESS AND T NSIBILITY FOR MAINTENANCE THEREOF.	RIALS, LOT" LOTS		E EASEMENT DESIGNATED AS 20 D MAINTENANCE OF THE STORM		MENT IS HEREBY ACCEPTED FOR CONSTRUCTION
	JDING, BUT NOT LIMITED TO THE UNITED STATES J OF FLIGHT FOR THE PASSAGE OF AIRCRAFT OVER J L.		CLE	ERK OF THE CITY OF RIVERSIDE		ID MAP BY SIGNING HER NAME THERETO AS CITY
WE HEREBY RESERVE LOTS O, P, Q, AND R,	INCLUSIVE, FOR PRIVATE WALL AND LANDSCAPE	PURPOSES.	THE	ERETO.		
WE HEREBY DEDICATE TO THE CITY OF RIVER DRAIN FACILITIES, THE EASEMENT DESIGNATED	RSIDE FOR CONSTRUCTION AND MAINTENANCE OF D AS 20' STORM DRAIN EASEMENT.	STORM		IEREBY CERTIFY THAT THE FOREGO Y COUNCIL OF THE CITY OF RIVER	SIDE THE <u>/ D M</u> DAY OF .	October, 2000.
	OT 158 AND LOT 159 AND LOTS 161 THROUGH a 1 FOR PRIVATE WALL AND LANDSCAPE PURPOSES.	164,				K OF THE CITY OF RIVERSIDE, CALIFORNIA.
CONSTRUCTION, OPERATION, REPAIR AND MAIL	RN MUNICIPAL WATER DISTRICT LOT 13 FOR THE INTENANCE OF SEWER AND WATER FACILITIES RESE AND LOT OWNERS WITHIN THIS TRACT AN EASEMEI PURPOSES.	ERVING TO NT FOR	<u>c</u>	ITY ENGINEER'S STAT		out pricol
	ERSIDE FOR CONSTRUCTION AND MAINT FACILITIES. THE EASEMENTS DEDICATED ** 6'X27'FUE.*,"5'X37'F.U.E."		IS Al	' SUBSTANTIALLY THE SAME AS PPROVED BY THE CITY OF RIVE.	IT APPEARED ON THE RSIDE PLANNING COM	MAP; THAT THE SUBDIVISION AS SHOWN HEREON TENTATIVE MAP OF TRACT 28930 WHICH WAS MISSION ON NOVEMBER 30, 1999 AND ANY S OF THE SUBDIVISION MAP ACT(DIVISION 2 OF
	AL WATER DISTRICT FOR CONSTRUCTION AND OPER TER SYSTEM FACILITIES, LOTS "A" THROUGH "J" A		TI AI SA FA	TLE 7 OF THE CALIFORNIA GOVE PPLICABLE AT THE TIME OF APF ATISFIED THAT THE MAP IS TECH ACILITIES AS SHOWN ON THE MA	ERNMENT CODE) AND PROVAL OF THE TENTA HNICALLY CORRECT; T AP HAVE BEEN APPRO	OF TITLE 18 OF THE RIVERSIDE MUNICIPAL CODE ATIVE MAP HAVE BEEN COMPLIED WITH; THAT I AM HAT THE EASEMENTS FOR SEWER AND DRAINAGE OVED; THAT PLANS FOR DRAINS, DRAINAGE WORKS
ORANGE CREST HILLS, L.P., A WAS BY COMMUNITIES SOUTHIVEST DEVELOP A WASHINGTON CORPORATION, IT'S GEA FIRST REPUSAL, RECORDED SANUARY	MENT & CONSTRUCTION COMPANY, VERAL PARTNEZ, UNIDER RIGHT 'OF 17, 1999 AS INSTRUMENT No 6243 OF O.F		AI AI DI AI SU	ND SEWERS SUFFICIENT TO PRO PPROVED; THAT A COMPLETE SE EPARTMENT OF PUBLIC WORKS LL IMPROVEMENTS HAVE BEEN (	DTECT ALL LOTS IN TH ET OF PLANS COVERIN AND THAT THE SAME COMPLETED IN ACCOR AN AGREEMENT WITH	HE SUBDIVISION FROM THE FLOOD HAVE BEEN NG ALL IMPROVEMENTS HAS BEEN FILED WITH THE HAVE BEEN CHECKED AND APPROVED; AND THAT DANCE WITH THE APPROVED PLANS OR THAT THE THE CITY OF RIVERSIDE COVERING COMPLETION OF
/ Manop Kenny	President, CA Division	1				RICHARD D. McGRATH, CITY ENGINEER R.C.E. 31952 (EXPIRES 12–31–2000)

WOODSIDE AUTUMN RIDGE, INC., A CALIFORNIA GORPORATION

BY: Richard D. Mc Grath DATE: 8-29-00 WESTERN MUNICIPAL WATER DISTRICT OF RIVERSIDE COUNTY ACCEPTANCE STATEMENT NOTARY ACKNOWLEDGMENT THIS IS TO CERTIFY THAT THE INTEREST IN REAL PROPERTY CONVEYED WITHIN THE OWNER'S STATEMENT HEREON DATED AUGUST 4,2000 , FROM WOODSIDE HOMES TO WESTERN STATE OF CALIFORNIA } S.S. MUNICIPAL WATER DISTRICT OF RIVERSIDE COUNTY, A POLITICAL CORPORATION AND/OR COUNTY OF RW GOVERNMENTAL AGENCY IS HEREBY ACCEPTED AND CONSENTS TO ITS RECORDATION. ON JAL 24 DEE FORE ME, Rachellem. Same Ma NOTARY PUBLIC, PERSONALLY APPEARED . TIM MC GINNIS DATE: \_\_\_\_\_\_ 2000 , PERSONALLY KNOWN TO ME (OR <u>PROVED TO ME ON THE BASIS OF SATISFACTORY</u> EVIDENCE) TO BE THE PERSON(S) WHOSE NAME(S) IS/<del>ARE</del> SUBSCRIBED TO THE WITHIN INSTRUMENT AND ACKNOWLEDGED TO ME THAT HE/<del>SHE/THEY</del> EXECUTED THE SAME IN HIS/<del>HER/THE</del>IR AUTHORIZED CAPACITY(JES), AND THAT BY HIS/THE/THEIR SIGNATURE ON THE INSTRUMENT THE PERSON(S), OR THE ENTER HEAD OF WHICH THE FERENCIES OF STRUMENT BY: JEFFREY D. SIMS, P.E. CIVIL ENGINEER WESTERN MUNICIPAL WATER DISTRICT OF RIVERSIDE COUNTY ENTITY UPON BEHALF OF WHICH THE PERSON(S) ACTED, EXECUTED THE INSTRUMENT. ROCHELLE M. SROMALLA WITNESS MY HAND AND OFFICIAL SEAL WATER FACILITIES STATEMENT Commission # 1212420 Notary Public - California I HEREBY CERTIFY THAT THE SUBDIVIDER NAMED ON THIS MAP HAS POSTED SECURITIES Orange County SIGNATURE ACCEPTABLE WITH THE WESTERN MUNICIPAL WATER DISTRICT OF RIVERSIDE COUNTY (DISTRICT) My Comm. Expires Mar 6, 2003 ADEQUATE TO FUND CONSTRUCTION OF REQUIRED WATER FACILITIES. ONCE FIRE HYDRANTS, WATER PIPELINES AND APPURTENANCES, ANY REQUIRED OFFSITE FACILITIES, AND SERVICE NOTARY ACKNOWLEDGMENT LATERALS HAVE BEEN INSTALLED AND ACCEPTED BY THE DISTRICT, AND REQUIRED FEES PAID, on 8-17-00 BEFORE ME Aranda L. Roulier Thomas D. Poncioy STATE OF CALIFORNIA COUNTY OF RIVERSIDE S.S. THE DISTRICT WILL SUPPLY WATER TO EACH LOT CREATED BY THIS SUBDIVISION. THE EASEMENTS AND RIGHT-OF-WAYS SHOWN ARE SUFFICIENT FOR ALL REQUIREMENTS OF WATER DISTRIBUTION. A NOTARY PUBLIC, PERSONALLY APPEARED \_ , PERSONALLY KNOWN TO ME (OR PROVED TO ME ON THE BASIS OF SATISFACTORY EVIDENCE) TO BE THE PERSON(S) WHOSE NAME(S) IS/ARE SUBSCRIBED TO THE WITHIN INSTRUMENT AND ACKNOWLEDGED TO ME THAT HE/SHE/THEY EXECUTED THE SAME IN HIS/HER/THER AUTHORIZED CAPACITY(IES), AND THAT BY HIS/HER/THEIR SIGNATURE(S) ON THE INSTRUMENT THE PERSON(S), OR THE ENTER UPON BELIALE OF WHOLE THE PERSON(S) ADTED THE INSTRUMENT THE PERSON(S). BY: \_ DATED: \_\_\_\_\_ \_\_\_\_ 2000 JEFFREY D. SIMS, P.E. CITY TREASURER'S CERTIFICATE ENTITY UPON BEHALF OF WHICH THE PERSON(S) ACTED, EXECUTED THE INSTRUMENT. I HEREBY CERTIFY THAT ACCORDING TO THE RECORDS OF THIS OFFICE AS OF THIS DATE, THE REAL PROPERTY SHOWN ON THIS MAP IS NOT SUBJECT TO ANY SPECIAL ASSESSMENTS, BONDS, AND/OR LIENS AMANDA L ROULIER WITNESS MY HAND AND OFFICIAL SEAL Commission # 1230384 Notary Public - California Imanda d' Keuls Oralge County SIGNATURE CFD 86-1. My Comm. Expires, Jul 29, 2003 CITY TREASURER UTILITIES CERTIFICATE BY: MR Hannen I HEREBY CERTIFY THAT THE SUBDIVIDER NAMED ON THIS MAP HAS DEPOSITED WITH THE CITY OF RIVERSIDE, PUBLIC UTILITIES DEPARTMENT, SUFFICIENT FUNDS OR MADE THE REQUIRED ARRANGEMENTS AND PROVISIONS FOR THE INSTALLATION OF ELECTRIC FACILITIES NECESSARY TO PROVIDE SERVICE TO ALL PARCELS AS SHOWN ON THIS MAP; AND THAT THE PUBLIC TAX COLLECTOR'S STATEMENT I HEREBY STATE THAT ACCORDING TO THE RECORDS OF THIS OFFICE, AS OF THIS DATE, THERE ARE NO LIENS AGAINST THE PROPERTY SHOWN ON THE WITHIN MAP FOR UNPAID STATE, COUNTY, MUNICIPAL, OR LOCAL TAXES OR SPECIAL ASSESSMENTS COLLECTED AS TAXES; EXCEPT TAXES OR SPECIAL ASSESSMENTS UTILITIES EASEMENTS SHOWN ARE SUFFICIENT FOR ALL REQUIREMENTS OF THE ELECTRIC DIVISION OF THE DEPARTMENT OF PUBLIC UTILITIES OF THE CITY OF RIVERSIDE. ARRANGEMENTS FOR WATER FACILITIES MUST BE MADE WITH WESTERN MUNICIPAL WATER DISTRICT. COLLECTED AS TAXES THAT ARE NOW A LIEN BUT ARE NOT YET PAYABLE WHICH ARE ESTIMATED TO BE \$ 96,000 DATED: 8-4 2000 PAUL McDONNELL COUNTY TAX COLLECTOR DATED: AUG 7 2000 SIGNATURE OMISSIONS TAX BOND STATEMENT I HEREBY STATE THAT A BOND IN THE SUM OF **\$ GLOCO.** HAS BEEN EXECUTED AND FILED WITH THE BOARD OF SUPERVISORS OF THE COUNTY OF RIVERSIDE, CALIFORNIA, CONDITIONED UPON THE PAYMENT OF ALL TAXES, STATE, COUNTY, MUNICIPAL, OR LOCAL AND ALL SPECIAL ASSESSMENTS COLLECTED AS TAXES WHICH AT THE TIME OF FILING OF THIS MAP WITH THE COUNTY RECORDER ARE A LIEN AGAINST SAID PROPERTY BUT NOT YET PAYABLE AND SAID BOND HAS BEEN DULY APPROVED BY SAID BOARD OF PURSUANT TO SECTION 66436 OF THE SUBDIVISION MAP ACT, THE SIGNATURES OF THE FOLLOWING OWNERS OF EASEMENTS AND/OR OTHER INTERESTS HAVE BEEN OMITTED; AN EASEMENT FOR THE HEREINAFTER SPECIFIC PURPOSE AND INCIDENTAL PURPOSES, IN FAVOR OF THE 2. EASTERN MUNICIPAL WATER DISTRICT, IN INSTRUMENTS RECORDED MARCH 4, 1955, IN BOOK 1702 PAGE 467 OF OFFICIAL RECORDS OF RIVERSIDE COUNTY, CALIFORNIA. SAID EASEMENT IS FOR PIPELINES, CONDUITS, INGRESS AND EGRESS, AND CANNOT BE LOCATED FROM RECORDS. SUPFRVISORS. 3. AN EASEMENT FOR THE HEREINAFTER SPECIFIC PURPOSE AND INCIDENTAL PURPOSES, IN FAVOR OF THE 10/11 DATED: CASH TAX BOND 2000 COUNTY OF RIVERSIDE, IN INSTRUMENT RECORDED MAY 29, 1970 AS INSTRUMENT NO. 50422 OF OFFICIAL RECORDS OF RIVERSIDE COUNTY, CALIFORNIA. SAID EASEMENT IS FOR SLOPES, DRAINAGE AND PUBLIC DATED 2000 UTILITIES. 5. AN EASEMENT FOR THE HEREINAFTER SPECIFIC PURPOSE AND INCIDENTAL PURPOSES, IN FAVOR OF THE PAUL McDONNELL GERALD A. MALONEY CITY OF RIVERSIDE, IN INSTRUMENT RECORDED MAY 1, 1989 AS INSTRUMENT NO. 139126 OF OFFICIAL RECORDS OF RIVERSIDE COUNTY, CALIFORNIA. SAID EASEMENT IS FOR DRAINAGE FACILITIES, INGRESS AND CLERK OF THE BOARD OF SUPERVISORS COUNTY TAX COLLECTOR EGRESS. ( rozan O 6. PERMANENT EASEMENTS AND RIGHTS OF WAY FOR THE HEREINAFTER SPECIFIC PURPOSE AND INCIDENTAL PURPOSES, IN FAVOR OF THE CITY OF RIVERSIDE, CALIFORNIA, IN INSTRUMENT RECORDED DEPUTY NOVEMBER 1, 1989 AS INSTRUMENT NO. 381396 OF OFFICIAL RECORDS OF RIVERSIDE COUNTY, CALIFORNIA. SURVEYOR'S STATEMENT SAID EASEMENT IS FOR SLOPE PURPOSES, AERIAL AND UNDERGROUND TELEPHONE, TELEGRAPH AND LAND COMMUNICATION STRUCTURES. ROWELL ADATE I HEREBY STATE THAT I AM A LICENSED LAND SURVEYOR OF THE STATE OF CALIFORNIA AND 8. ANY PRIVATE EASEMENTS OR LESSOR RIGHTS IN, TO, OR OVER PORTIONS OF COLE AVENUE AND THAT THIS MAP CONSISTING OF SEVEN(7) SHEETS CORRECTLY REPRESENTS A TRUE AND COMPLETE SURVEY MADE UNDER MY SUPERVISION DURING DECEMBER OF 1999; THAT ALL MONUMENTS OF THE CHARACTER AND LOCATION SHOWN ARE IN PLACE OR WILL BE IN PLACE WITHIN ONE YEAR FROM THE RECORDING DATE OF THIS MAP; AND THAT SAID MONUMENTS GENTIAN AVENUE THAT WERE NOT AFFECTED BY THE PROCEEDINGS VACATING SAID AVENUE'S AS THE SAME WAS VACATED BY INSTRUMENT RECORDED JULY 3, 1996 AS INSTRUMENT NO. 248049 OF OFFICIAL RECORDS ลิ OF RIVERSIDE COUNTY, CALIFORNIA. ls 5390 9. AN EASEMENT FOR THE HEREINAFTER SPECIFIC PURPOSE AND INCIDENTAL PURPOSES, IN FAVOR OF ARE SUFFICIENT TO ENABLE THE SURVEY TO BE RETRACED. EXP. 9-30-00 ALBERTSON'S INC., A DELAWARE CORPORATION, IN INSTRUMENT RECORDED JULY 12, 1996 AS INSTRUMENT NO. 261228 OF OFFICIAL RECORDS OF RIVERSIDE COUNTY, CALIFORNIA. SAID EASEMENT IS FOR OFFSITE

DRAINAGE CHANNEL. 10. MINERAL RIGHTS IN FAVOR OF MARY H. TRAUTWEIN, ET AL, IN DEED RECORDED APRIL 29, 1963 AS

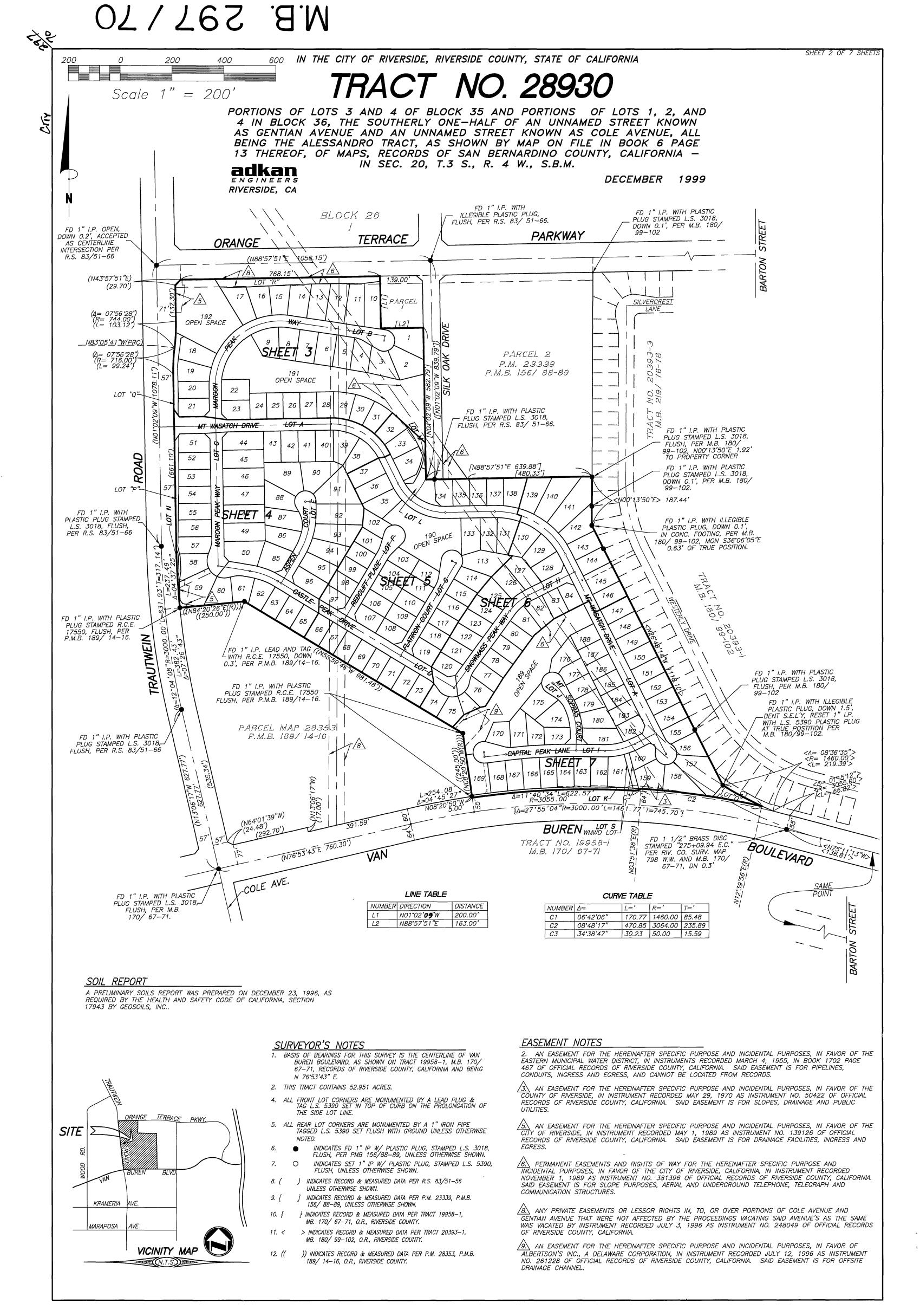


AF

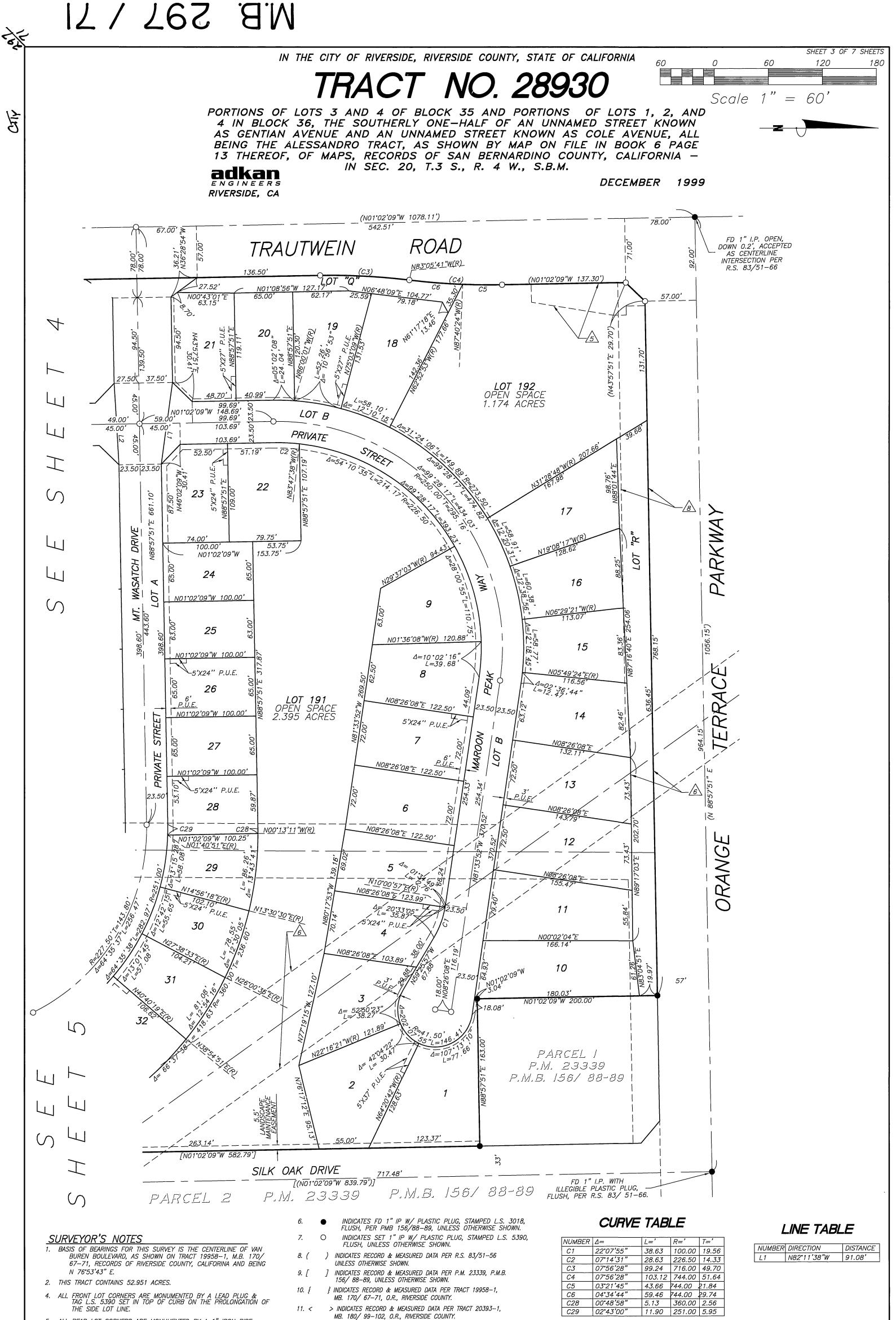
1

2000

DATED: 7/19







5. ALL REAR LOT CORNERS ARE MONUMENTED BY A 1" IRON PIPE

NOTED.

TAGGED L.S. 5390 SET FLUSH WITH GROUND UNLESS OTHERWISE

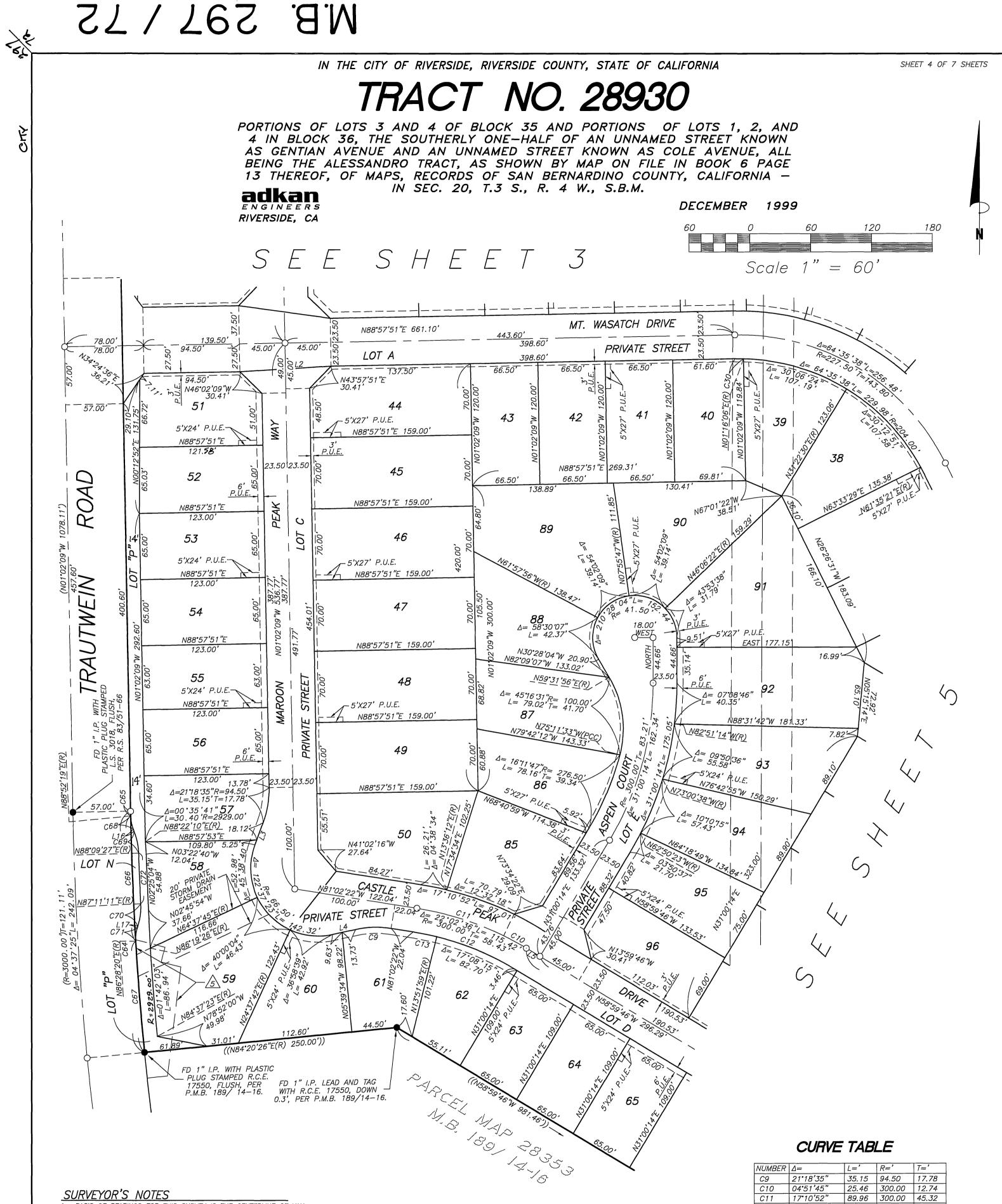
12. ((

)) INDICATES RECORD & MEASURED DATA PER P.M. 28353, P.M.B.

189/ 14-16, O.R., RIVERSIDE COUNTY.

NUMBER	DIRECTION	DISTANCE
L1	N82*11'38"W	91.08'





# SURVEYOR'S NOTES

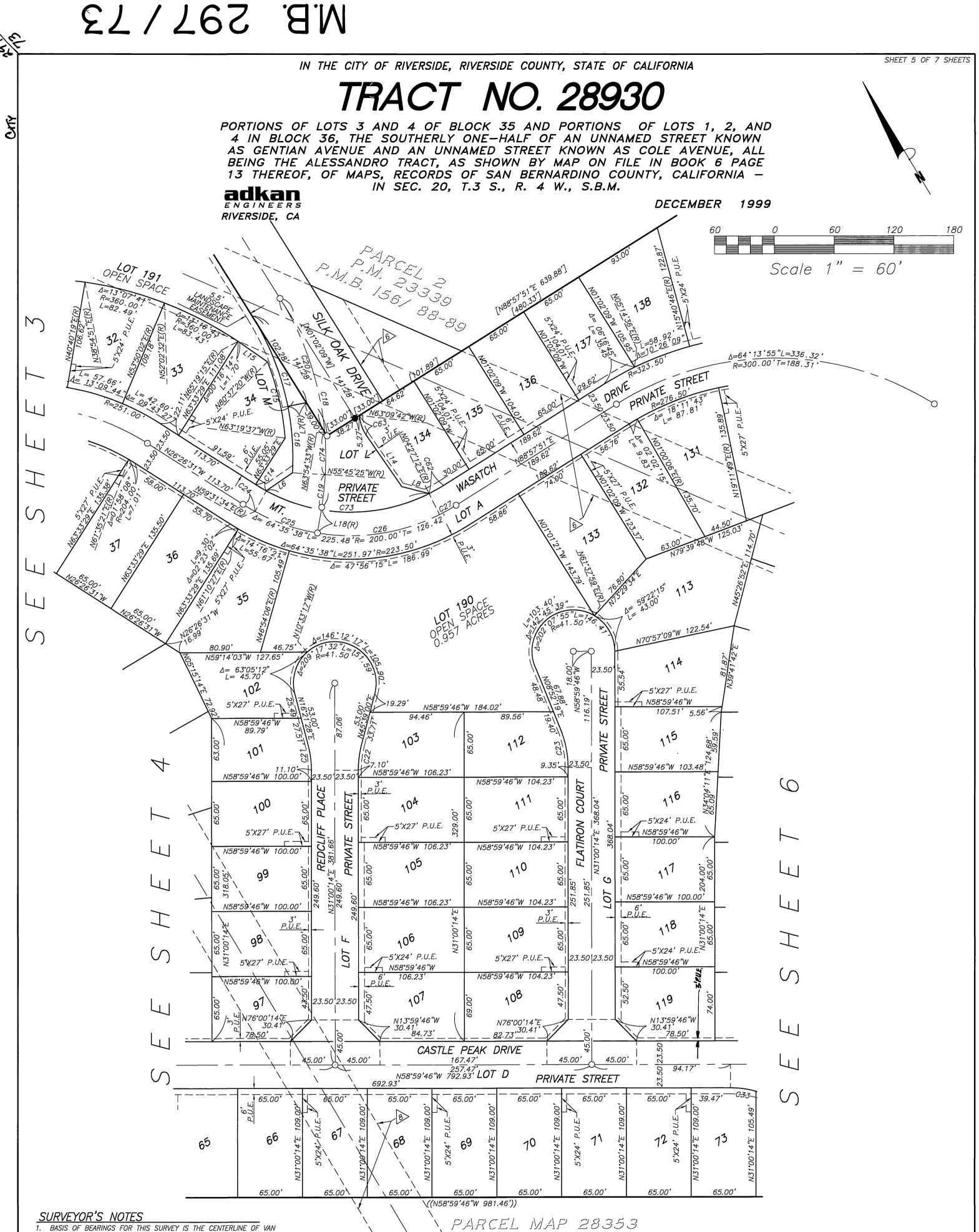
- BASIS OF BEARINGS FOR THIS SURVEY IS THE CENTERLINE OF VAN BUREN BOULEVARD, AS SHOWN ON TRACT 19958-1, M.B. 170/ 67-71, RECORDS OF RIVERSIDE COUNTY, CALIFORINA AND BEING N 76°53'43" E.
- 2. THIS TRACT CONTAINS 52.951 ACRES.
- 4. ALL FRONT LOT CORNERS ARE MONUMENTED BY A LEAD PLUG & TAG L.S. 5390 SET IN TOP OF CURB ON THE PROLONGATION OF THE SIDE LOT LINE.
- 5. ALL REAR LOT CORNERS ARE MONUMENTED BY A 1" IRON PIPE TAGGED L.S. 5390 SET FLUSH WITH GROUND UNLESS OTHERWISE NOTED.
- INDICATES FD 1" IP W/ PLASTIC PLUG, STAMPED L.S. 3018, 6. FLUSH, PER PMB 156/88-89, UNLESS OTHERWISE SHOWN.
- INDICATES SET 1" IP W/ PLASTIC PLUG, STAMPED L.S. 5390, 0 7. FLUSH, UNLESS OTHERWISE SHOWN.
- ) INDICATES RECORD & MEASURED DATA PER R.S. 83/51-56 8. ( UNLESS OTHERWISE SHOWN.
- ] INDICATES RECORD & MEASURED DATA PER P.M. 23339, P.M.B. 9. [ 156/ 88-89, UNLESS OTHERWISE SHOWN.
- { INDICATES RECORD & MEASURED DATA PER TRACT 19958-1. 10. { MB. 170/ 67-71, O.R., RIVERSIDE COUNTY.
- 11. < > INDICATES RECORD & MEASURED DATA PER TRACT 20393-1, MB. 180/ 99-102, O.R., RIVERSIDE COUNTY.
- )) INDICATES RECORD & MEASURED DATA PER P.M. 28353, P.M.B. 12. (( 189/ 14-16, O.R., RIVERSIDE COUNTY.

NUMBER	Δ=	L='	<i>R=</i> '	T='
C9	21°18'35"	35.15	94.50	17.78
C10	04*51'45"	25.46	300.00	12.74
C11	17•10'52"	89.96	300.00	45.32
C12	22*02'36"	106.38	276.50	53.85
C13	04*54'21"	23.67	276.50	11.84
C30	02*18'15"	8.20	204.00	4.10
C64	04 <b>*</b> 37 <b>'</b> 25"	237.49	2943.00	118.81
C65	00°05'32"	4.74	2943.00	2.37
C66	<i>02*23'58"</i>	123.25	2943.00	61.64
C67	<i>02*07'54"</i>	109.50	2943.00	54.76
C68	20'44'25"	13.03	36.00	6.59
C69	20.01'33"	22.37	64.00	11.30
C70	20'07'19"	22.48	64.00	11.36
C71	20'50'10"	13.09	36.00	6.62
C72	00*58'16"	49.76	2936.00	24.88

# LINE TABLE

NUMBER	DIRECTION	DISTANCE
L2	N86 <b>'</b> 25'10"E	90.09'
L3	N20°16'26"E	23.37'
L4	N77 <b>°</b> 39'03"E	23.37'
L5	N58 <b>*</b> 59'33"W	15.76'
L16	N21*52'06"W	2.13'
L17	N17°18'30"E	1.95'





- BUREN BOULEVARD, AS SHOWN ON TRACT 19958-1, M.B. 170/ 67-71, RECORDS OF RIVERSIDE COUNTY, CALIFORINA AND BEING N 76°53'43" E.
- 2. THIS TRACT CONTAINS 52.951 ACRES.
- 4. ALL FRONT LOT CORNERS ARE MONUMENTED BY A LEAD PLUG & TAG L.S. 5390 SET IN TOP OF CURB ON THE PROLONGATION OF THE SIDE LOT LINE.
- 5. ALL REAR LOT CORNERS ARE MONUMENTED BY A 1" IRON PIPE TAGGED L.S. 5390 SET FLUSH WITH GROUND UNLESS OTHERWISE NOTED.
- INDICATES FD 1" IP W/ PLASTIC PLUG, STAMPED L.S. 3018, 6. . FLUSH, PER PMB 156/88-89, UNLESS OTHERWISE SHOWN.
- 0 INDICATES SET 1" IP W/ PLASTIC PLUG, STAMPED L.S. 5390, 7. FLUSH, UNLESS OTHERWISE SHOWN.
- 8. ( ) INDICATES RECORD & MEASURED DATA PER R.S. 83/51-56 UNLESS OTHERWISE SHOWN.
- INDICATES RECORD & MEASURED DATA PER P.M. 23339, P.M.B. 9. [ 156/ 88-89, UNLESS OTHERWISE SHOWN.
- } INDICATES RECORD & MEASURED DATA PER TRACT 19958-1, 10. } MB. 170/ 67-71, O.R., RIVERSIDE COUNTY.
- > INDICATES RECORD & MEASURED DATA PER TRACT 20393-1, 11. < MB. 180/ 99-102, O.R., RIVERSIDE COUNTY.
- )) INDICATES RECORD & MEASURED DATA PER P.M. 28353, P.M.B. 12. (( 189/ 14-16, O.R., RIVERSIDE COUNTY.


P.M.B. 189/ 14-16

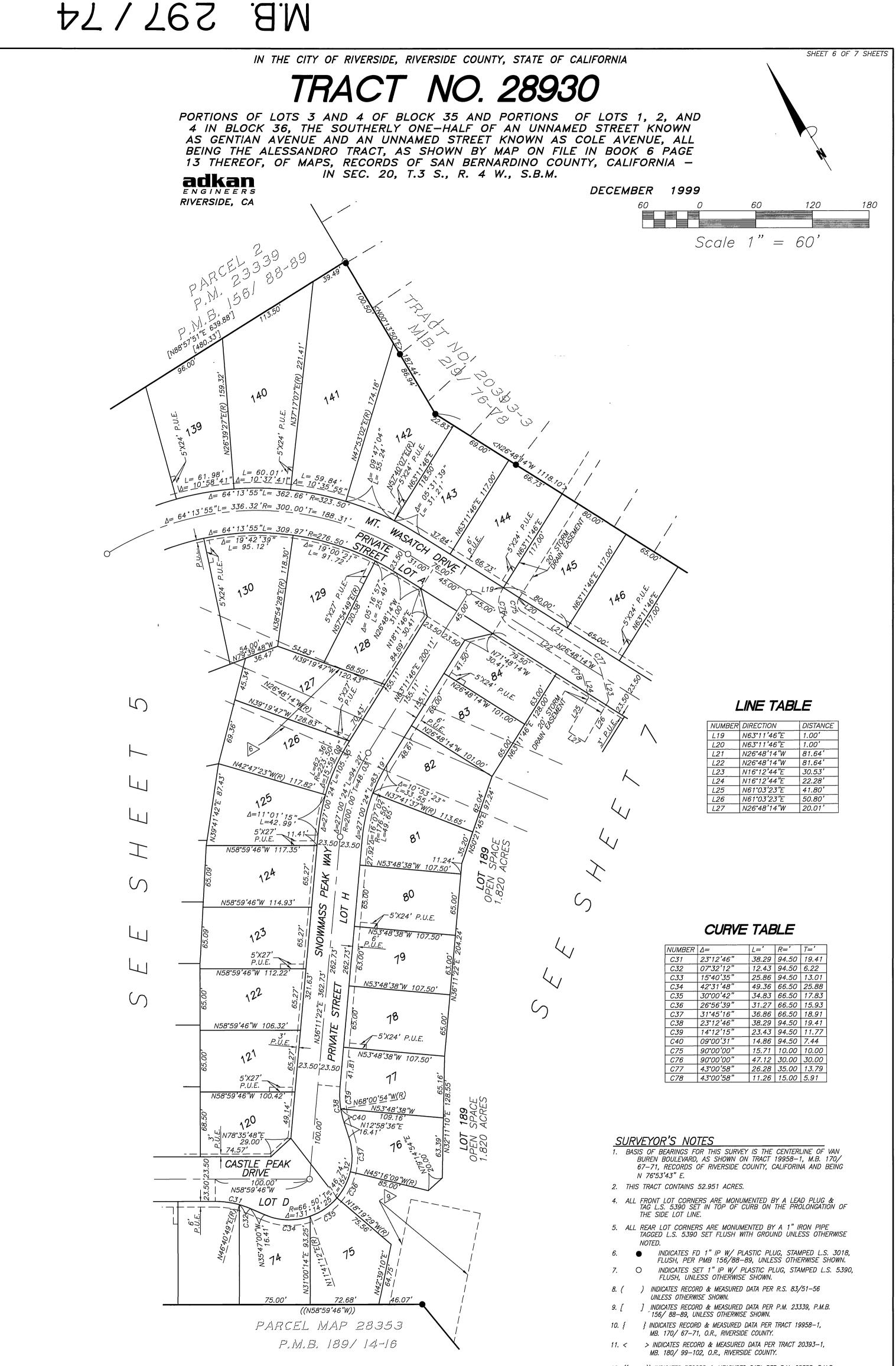
# CURVE TABLE

NUMBER	⊿=	L='	<i>R='</i>	<i>T='</i>
C14	04 <b>°</b> 01'55"	12.42	176.50	6.21
C15	17 <b>°</b> 17 <b>'</b> 43"	78.48	260.00	39.54
C16	14•19'08"	66.73	267.00	33.54
C17	20 <b>°</b> 57'36"	97.67	267.00	49.39
C18	41 <b>°</b> 32'50"	217.54	300.00	113.80
C19	06•16'06"	32.82	300.00	16.43
C20	35•16'44"	184.72	300.00	95.39
C21	14 <b>·</b> 38'46"	25.56	100.00	12.85
C22	14 <b>·</b> 38'46"	25.56	100.00	12.85
C23	22 <b>°</b> 07'55"	38.63	100.00	19.56
C24	04 <b>°</b> 01 <i>`</i> 55″	14.07	200.00	7.04
C25	19 <b>°</b> 00'53"	66.37	200.00	33.49
C26	36 <b>°</b> 03'30"	125.87	200.00	65.10
C27	05 <b>°</b> 29'21"	19.16	200.00	9.59
• C33	15 <b>*</b> 40'35"	25.86	94.50	13.01
C62	05 <b>°</b> 29'21"	16.91	176.50	8.46
C63	30 <b>°</b> 33'28"	21.33	40.00	10.93
C73	55 <b>°</b> 04'22"	169.65	176.50	92.02
C74	08°09'08"	42.69	300.00	21.38

# LINE TABLE

NUMBER	DIRECTION	DISTANCE
L6	N86*34`32"E	31.81'
L7	N70°04'33"W	18.92'
L8	N44 <b>°</b> 37 <b>'</b> 59"W	28.16'
L14	N03°43'10"W	62.30'
L15	N24°24'31 "W	34.11'
L18	N40°30'41 "E	26.05'





ÈS

NUMBER	DIRECTION	DISTANCE
L19	N63°11'46"E	1.00'
L20	N63•11'46"E	1.00'
L21	N26 <b>°</b> 48'14"W	81.64'
L22	N26 <b>°</b> 48'14"W	81.64'
L23	N16'12'44"E	30.53'
L24	N16•12'44"E	22.28'
L25	N61 <b>°</b> 03'23"E	41.80'
L26	N61°03'23"E	50.80'
L27	N26°48'14"W	20.01'

NUMBER	Δ=	L='	R='	<i>T=</i> ′
C31	23°12'46"	38.29	94.50	19.41
C32	07'32'12"	12.43	94.50	6.22
C33	15 <b>°</b> 40'35"	25.86	94.50	13.01
C34	42 <b>·</b> 31'48"	49.36	66.50	25.88
C35	30°00'42"	34.83	66.50	17.83
C36	26 <b>*</b> 56'39"	31.27	66.50	15.93
C37	31°45'16"	36.86	66.50	18.91
C38	23°12'46"	38.29	94.50	19.41
C39	14•12'15"	23.43	94.50	11.77
C40	09 <b>°</b> 00'31"	14.86	94.50	7.44
C75	90°00'00"	15.71	10.00	10.00
C76	90°00'00"	47.12	30.00	30.00
C77	43°00'58"	26.28	35.00	13.79
C78	43 <b>°</b> 00'58"	11.26	15.00	5.91

- )) INDICATES RECORD & MEASURED DATA PER P.M. 28353, P.M.B. 12. (( 189/ 14-16, O.R., RIVERSIDE COUNTY.



