DOC 2004-0757758

Page 1 of 5
Recorded in Official Records
County of Riversice

Gary L. Orso Assessor, County Clerk & Recorder



Recording requested by:

Chicago Title Company

DOCUMENTARY TRANSFER TAX = \$0.00

When recorded mail to: **SURVEYOR, CITY OR RIVERSIDE** PUBLIC WORKS DEPARTMENT City Hall, 3900 Main Street Riverside. California 92522

М	s	υ	PAGE	SIZE	DA	PCOR	NOCOR	SMF	MISC.
			9						
									HH
A	R	Ļ			COPY	LONG	REFUND	NCHG	EXAM

FOR RECORDER'S OFFICE USE ONLY

Project: P04-0277 PARCEL A

APN:189-160-010

Address: 6110 Wilderness Ave

TRA: 009-050

CO-P04-0277

)

CITY OF RIVERSIDE CERTIFICATE OF COMPLIANCE

Property Owner(s): WILLIAM J. MORTLAND and ANDREA A. MORTLAND Trustees of the

William and Andrea Mortland Family Trust Dated May 11, 1994

ANDREA MORTLAND, as Trustee of the Sean R. Mortland Irrevocable

Trust dated December 28, 1993

ANDREA MORTLAND, as Trustee of the Damon C. Mortland Irrevocable

Trust dated December 28, 1993

ANDREA MORTLAND, as Trustee of the Alfred W. Averyt III Irrevocable

Trust dated December 28, 1993

Pursuant to Section 66499.35(a) of the Government Code of the State of California, and Section 18.39 of the Riverside Municipal Code, the real property located in the City of Riverside, County of Riverside, State of California, as described in **Exhibit "A"** attached hereto and incorporated herein by this reference, complies with the applicable divisions of the California Subdivision Map Act and Title 18 of the Riverside Municipal Code and is hereby issued this Certificate of Compliance.

THIS CERTIFICATE RELATES ONLY TO ISSUES OF COMPLIANCE OR NONCOMPLIANCE WITH THE SUBDIVISION MAP ACT AND LOCAL ORDINANCES ENACTED PURSUANT THERETO INCLUDING TITLE 18 OF THE RIVERSIDE MUNICIPAL CODE, THE PARCEL

DESCRIBED HEREIN MAY BE SOLD, LEASED, OR FINANCED WITHOUT FURTHER COMPLIANCE WITH THE SUBDIVISION MAP ACT OR ANY LOCAL ORDINANCE ENACTED PURSUANT THERETO.

THE ISSUANCE OF THIS CERTIFICATE OF COMPLIANCE DOES NOT SUPERSEDE, MODIFY, OR AFFECT ANY REQUIREMENTS OF THE BUILDING OR ZONING REGULATIONS OF THE CITY OF RIVERSIDE. DEVELOPMENT OF THE PARCEL MAY REQUIRE ISSUANCE OF A PERMIT OR PERMITS, OR OTHER GRANT OR GRANTS OF APPROVAL.

ZONING ADMINISTRATOR CITY OF RIVERSIDE

KEN GUTIERREZ

PLANNING DIRECTOR

PRINCIPAL PLANNER

DATE

John A Dwiecki

GENERAL ACKNOWLEDGEMENT OPTIONAL SECTION 'State of California CAPACITY CLAIMED BY SIGNER County of Riverside () Attorney-in-fact On Sept. 2 2004, before me Francisca () Corporate Officer(s) Title A Notary Public in and for said State, personally appeared Title () Guardian/Conservator () Individual(s) () Trustee(s) personally known to me - OR - proved to me on the basis of satisfactory evidence to be the person(s) whose name(s) is/are subscribed to the () Other within instrument and acknowledged to me that he/she/they executed the same in his/her/their authorized capacity(iee), and that by his/her/their signature(s) on the instrument the person(s), or the entity upon behalf of which the person(s) acted, executed the instrument. () Partner(s) FRANCISCA ANDRADE () General Commission # 1416252 Notary Public - California () Limited WITNESS my hand and official seal. **Riverside County** Comm. Expires May 6, 2007 The party(ies) executing this document is/are representing:



GARY L. ORSO COUNTY OF RIVERSIDE ASSESSOR-COUNTY CLERK-RECORDER

Recorder P.O. Box 751 Riverside, CA 92502-0751 (909) 486-7000

http://riverside.asrclkrec.com

NOTARY CLARITY

Under the provisions of Government Code 27361.7, I certify under the penalty of perjury that the notary seal on the document to which this statement is attached reads as follows:

Name of Notary:	Francisca Andrade
Commission #:	1416252
Place of Execution:	Riverside County, California
Date Commission Expir	es: May 6, 2007
Date:	September 22, 2004
Signature:	Steven J. Halle Lin
Print Name:	Steven J. Gallagher

EXHIBIT "A"

THE WESTERLY 362 FEET OF LOT 19 IN BLOCK 33 OF TRACT NO. 5 OF RIVERVIEW ADDITION, IN THE CITY OF RIVERSIDE, COUNTY OF RIVERSIDE, STATE OF CALIFORNIA, AS SHOWN ON FILE IN BOOK 7 PAGE 7 OF MAPS, RIVERSIDE COUNTY RECORDS.

EXCEPTING THAT PORTION LYING SOUTHEASTERLY OF THE NORTHWESTERLY RIGHT OF WAY LINE OF THE PARCEL OF LAND CONVEYED TO THE UNITED STATES OF AMERICA, BY A DOCUMENT RECORDED FEBRUARY 11, 1943 AS INSTRUMENT NO. 687 IN BOOK 570 PAGE 291 OF OFFICIAL RECORDS.

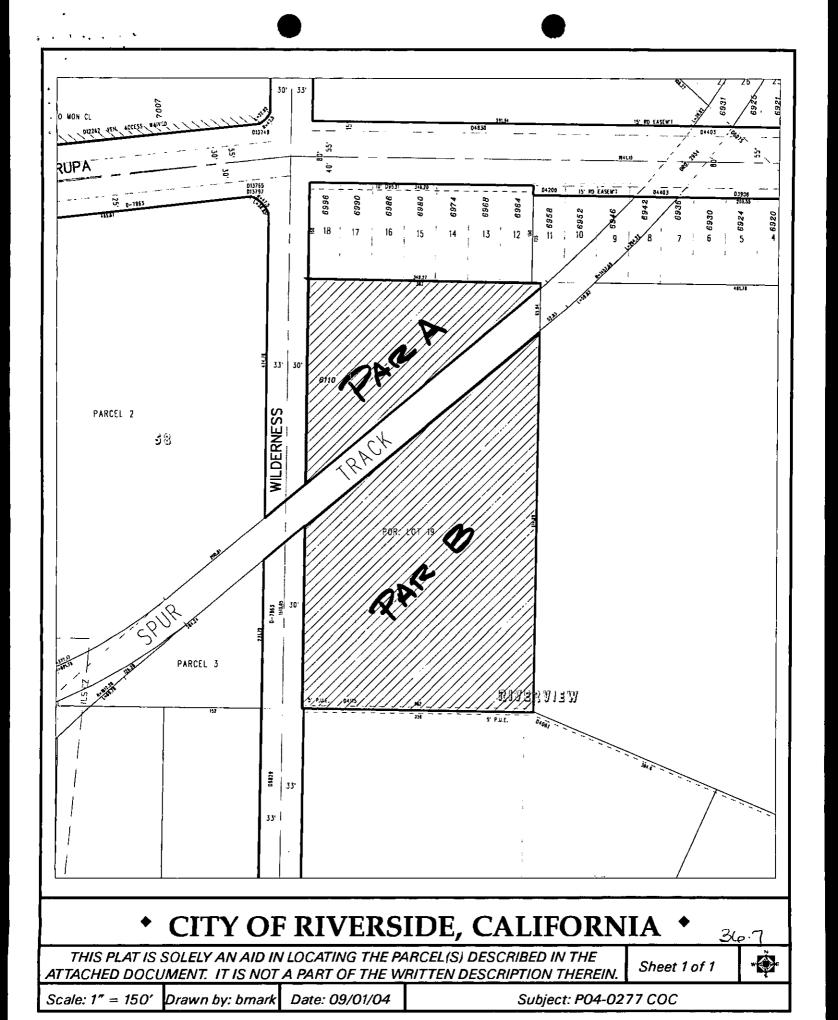
PREPARED BY: Mullin

MINOR W. SMITH, PLS 6856

Exp. 9 36 00 P. No. 6356


DESCRIPTION APPROVAL

CO-PO4-0277



Recording requested by:

Chicago Title Company



DOCUMENTARY TRANSFER TAX = \$0.00

When recorded mail to: SURVEYOR, CITY OR RIVERSIDE PUBLIC WORKS DEPARTMENT City Hall, 3900 Main Street Riverside, California 92522

						- :	-		-	
-	М	s	U_	PAGE	SIZE	DA	PCOR	NOCOR	SMF	MISC.
		\		(0						
										MA
Į	Α	R	L			COPY	LONG	REFUND	NCHG	EXAM

FOR RECORDER'S OFFICE USE ONLY

Project: P04-0277 PARCEL B

APN:189-160-011

Address: 6110 Wilderness Ave

TRA: 009-050

CO-P04-0277

CITY OF RIVERSIDE CERTIFICATE OF COMPLIANCE

Property Owner(s):

WILLIAM J. MORTLAND and ANDREA A. MORTLAND Trustees of the

William and Andrea Mortland Family Trust Dated May 11, 1994

ANDREA MORTLAND, as Trustee of the Sean R. Mortland Irrevocable

Trust dated December 28, 1993

ANDREA MORTLAND, as Trustee of the Damon C. Mortland Irrevocable

Trust dated December 28, 1993

ANDREA MORTLAND, as Trustee of the Alfred W. Averyt III Irrevocable

Trust dated December 28, 1993

Pursuant to Section 66499.35(a) of the Government Code of the State of California, and Section 18.39 of the Riverside Municipal Code, the real property located in the City of Riverside, County of Riverside, State of California, as described in Exhibit "A" attached hereto and incorporated herein by this reference, complies with the applicable divisions of the California Subdivision Map Act and Title 18 of the Riverside Municipal Code and is hereby issued this Certificate of Compliance.

THIS CERTIFICATE RELATES ONLY TO ISSUES OF COMPLIANCE OR NONCOMPLIANCE WITH THE SUBDIVISION MAP ACT AND LOCAL ORDINANCES ENACTED PURSUANT THERETO INCLUDING TITLE 18 OF THE RIVERSIDE MUNICIPAL CODE. THE PARCEL DESCRIBED HEREIN MAY BE SOLD, LEASED, OR FINANCED WITHOUT FURTHER COMPLIANCE WITH THE SUBDIVISION MAP ACT OR ANY LOCAL ORDINANCE ENACTED PURSUANT THERETO.

THE ISSUANCE OF THIS CERTIFICATE OF COMPLIANCE DOES NOT SUPERSEDE, MODIFY, OR AFFECT ANY REQUIREMENTS OF THE BUILDING OR ZONING REGULATIONS OF THE CITY OF RIVERSIDE. DEVELOPMENT OF THE PARCEL MAY REQUIRE ISSUANCE OF A PERMIT OR PERMITS, OR OTHER GRANT OR GRANTS OF APPROVAL.

ZONING ADMINISTRATOR CITY OF RIVERSIDE

KEN GUTIERREZ

PLANNING DIRECTOR

PRINCIPAL PLANNER

John A SWICKI

GENERAL ACKNOWLEDGEMENT	OPTIONAL SECTION	
State of California ss County of Riverside	CAPACITY CLAIMED BY SIGNER	
On Sept. 2 2014, before me Francisca Andrada (name)	() Attorney-in-fact() Corporate Officer(s)Title	
A Notary Public in and for said State, personally appeared	Title	
John A. Swiecki Name(s) of Signer(s)	() Guardian/Conservator () Individual(s)	
personally known to me - OR - proved to me on the basis of satisfactory evidence to be the person(s) whose name(s) is/are subscribed to the within instrument and acknowledged to me that he/she/they executed the same in his/her/their authorized capacity(ies), and that by his/her/their	() Trustee(s) () Other	
FRANCISCA ANDRADE Commission # 1416252 Notary Public - California Riverside County My Comm. Expires May 6, 2007	() Partner(s) () General	
- WITNESS my hand and official seal Junior Signature	() Limited The party(ies) executing this document is/are representing:	



GARY L. ORSO COUNTY OF RIVERSIDE ASSESSOR-COUNTY CLERK-RECORDER

Recorder P.O. Box 751 Riverside, CA 92502-0751 (909) 486-7000

http://riverside.asrcikrec.com

NOTARY CLARITY

Under the provisions of Government Code 27361.7, I certify under the penalty of perjury that the notary seal on the document to which this statement is attached reads as follows:

Name of Notary:	Francisca Andrade
Commission #:	1416252
Place of Execution: _	Riverside County, California
Date Commission Expire	es: May 6, 2007
Date:	September 22, 2004
Signature:	Jewer Hallegen
Print Name:	Steven I Callagher

EXHIBIT "A"

THE WESTERLY 362 FEET OF LOT 19 IN BLOCK 33 OF TRACT NO. 5 OF RIVERVIEW ADDITION, IN THE CITY OF RIVERSIDE, COUNTY OF RIVERSIDE, STATE OF CALIFORNIA, AS SHOWN ON FILE IN BOOK 7 PAGE 7 OF MAPS, RIVERSIDE COUNTY RECORDS.

EXCEPTING THE SOUTHERLY 1251.94 FEET THEREOF;

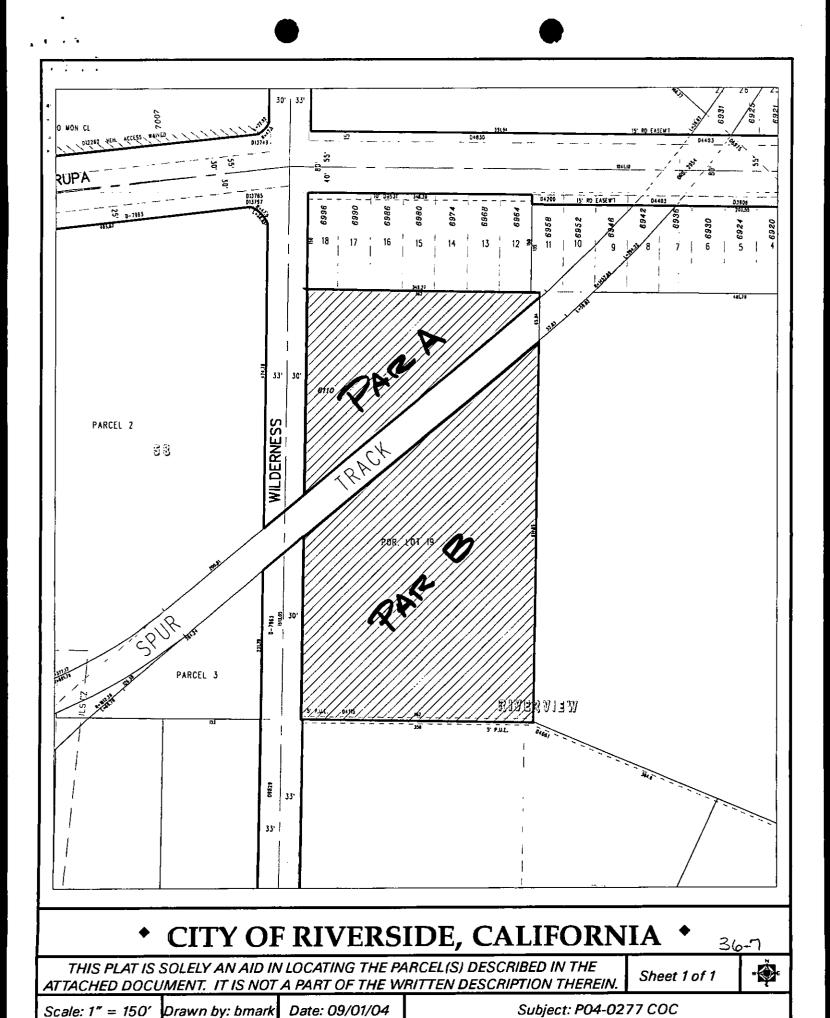
ALSO EXCEPTING THAT PORTION LYING NORTHWESTERLY OF THE SOUTHEASTERLY RIGHT OF WAY LINE OF THE PARCEL OF LAND CONVEYED TO THE UNITED STATES OF AMERICA, BY A DOCUMENT RECORDED FEBRUARY 11, 1943 AS INSTRUMENT NO. 687 IN BOOK 570 PAGE 291 OF OFFICIAL RECORDS.

PREPARED BY:

MINOR W. SMITH, PLS 6856

CHARLING APPROPRIE

CD-PO4-0277



CO-PO4-0277