SURVE YOR'S

CERTIFICATE

Surveyor's Act at the request of Riverside County Flood Control & , 1962. This record correctly represents a survey made by me or under my in conformance with the requirements of the Land of survey is excluded from the Subdivision Map Act by August 'a' of Section 11535. Water Conservation District in subparagraph direction

the rights of way of a portion ir Channel and the Highgrove The purpose of this map is to delineate certain parcels Santa Ana River Channel and the H Ghannel in San Bernardino County. of land included within to of the Santa Ana River Storm Channel in San B

COUNTY SURVEYOR'S CERTIFICATE

This map has been examined for conformance with the requirements of the Land Surveyor's Act this 2nd day of 2014 1964.

County of San Bernardino, California J. W. ABBEY, County Surveyor allen

NOTES

Indicates Set Monuments 4" Round concrete with Brass Tag marked R.C.F.C. & W.C.D. unless otherwise noted.

þ

Indicates monument found

The basis of bearing is the center line of the Riverside Rialto Road (N13°40'30"W) as shown on R.S. 8 page 4 BASIS OF BEARINGS -

INDICATES RIVERSIDE COUNTY FLOOD CONTROL 8 WATER CONSERVATION DISTRICT RIGHT OF San Bernardino County.

STATE OF CALIFORNIA SS:

Survey of San Bernardino County Records.

IN WITNESS WHEREOF, I have hereunto my official seal, this 2 nd day of

O TA CO 4 4 A STORY Φ N V N = 2

SURVEY

The same

SAN BERNARDINO

44, 46, 50, 52 AND 53 OF THE BANDINI SAN BERNARDINO COUNTY. SHOWN ON M.B. 3 PAGE 24 PORTION OF LOTS DONATION AS BEING

SEPTEMBER 1963

September 1

WAY PARCEL NUMBERS.

COUNTY

4.0

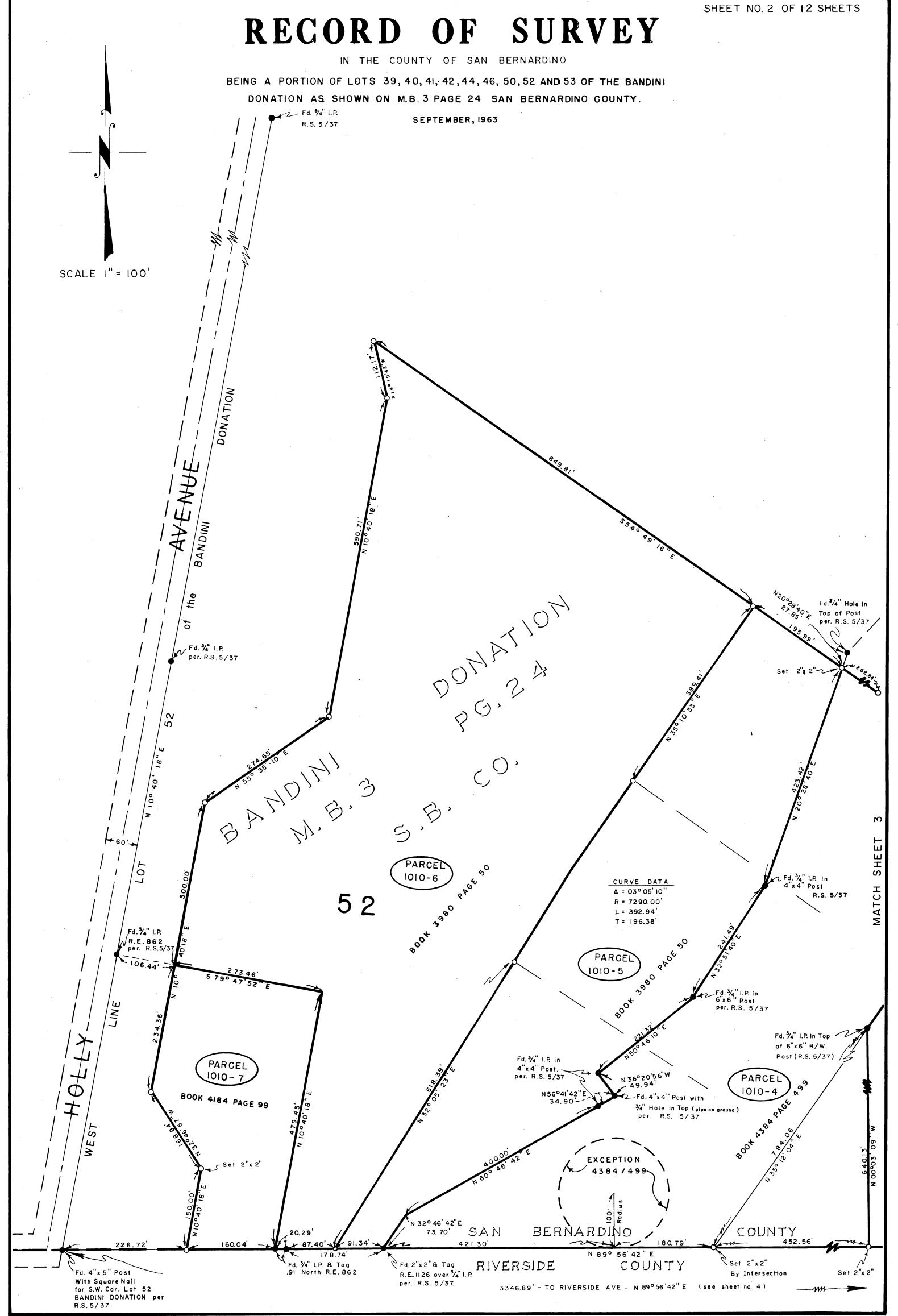
RIVERSIDE

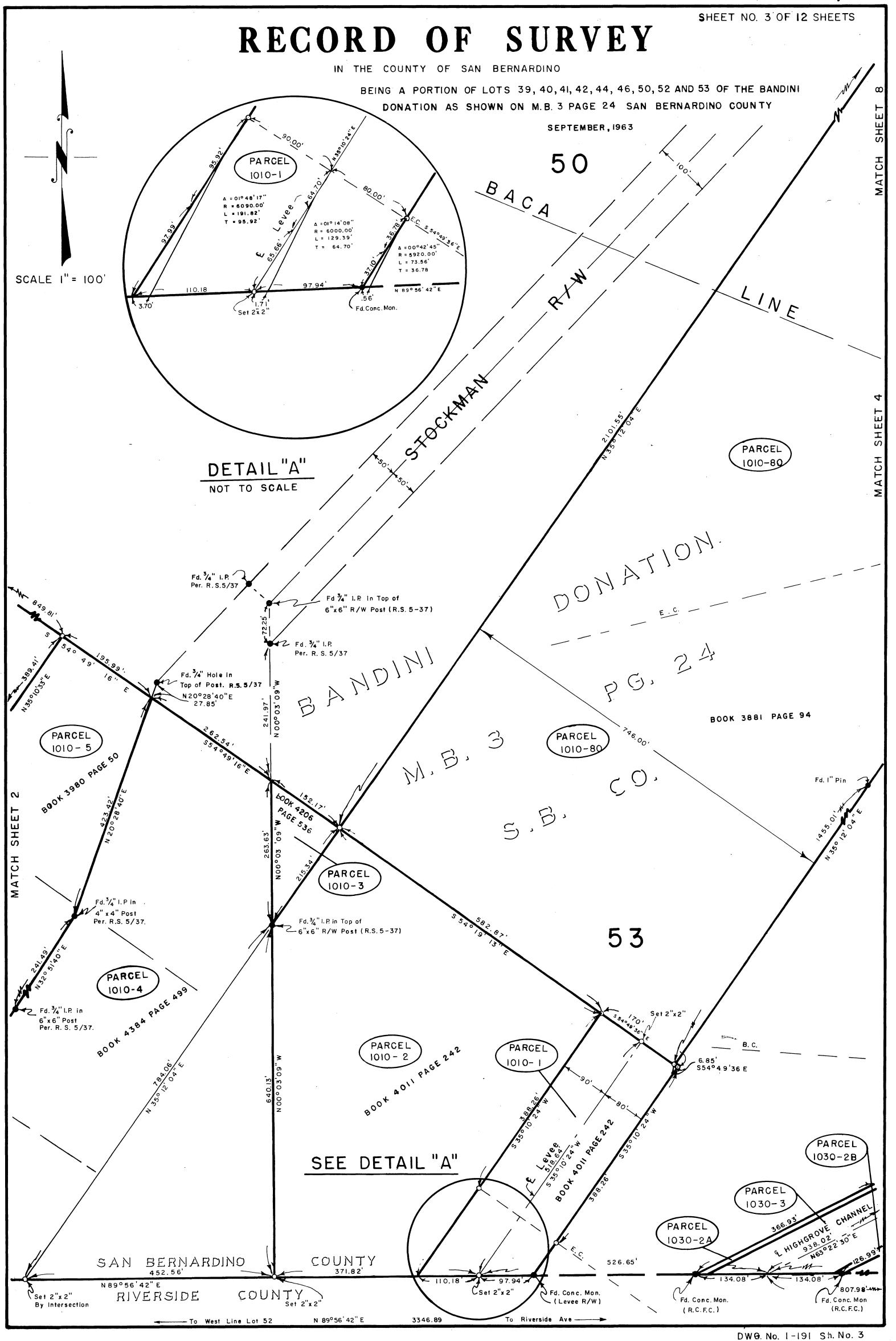
The same

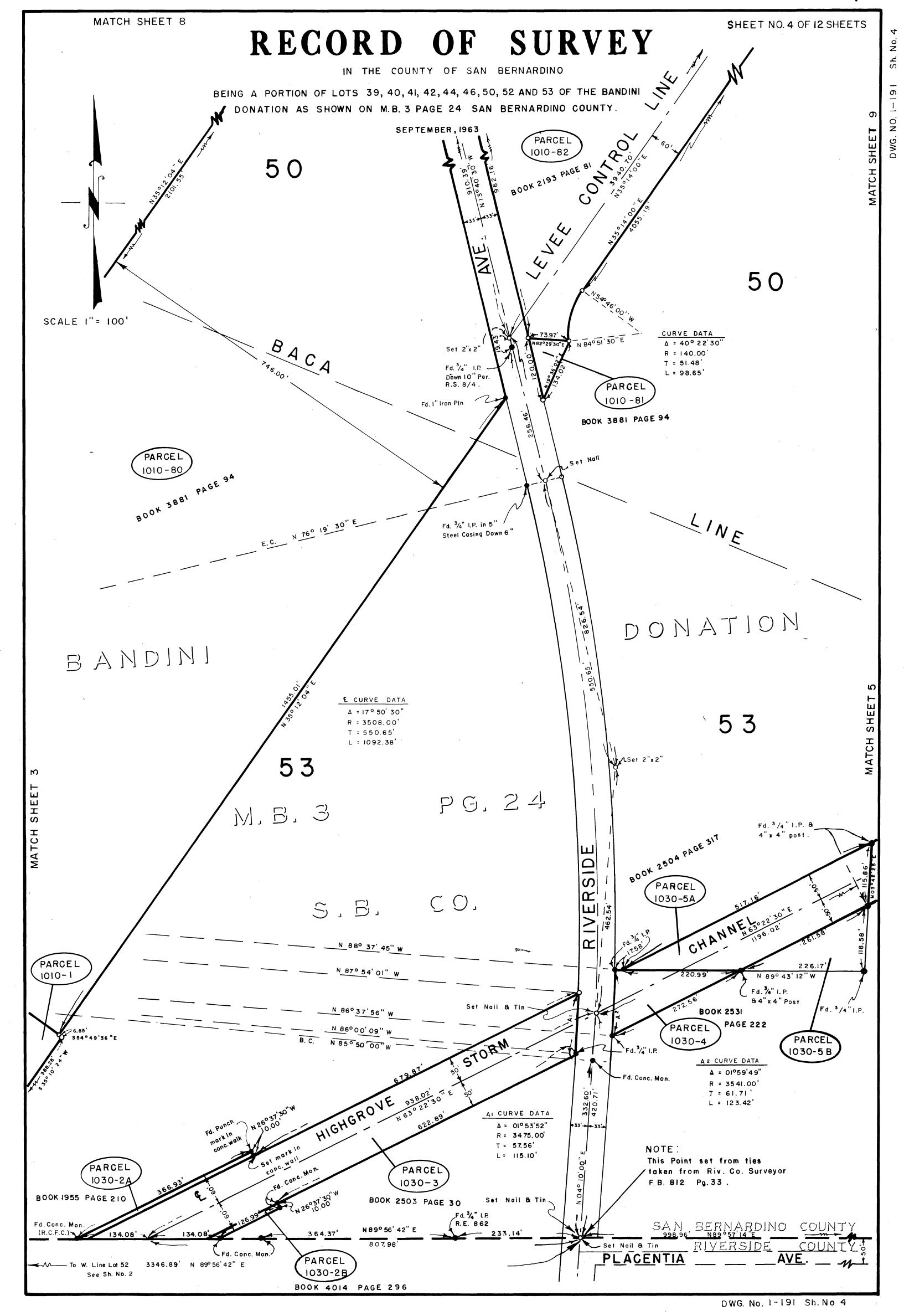
I, J.W. ABBEY, County Surveyor, in and for the County of San Bernardino, do hereby certify that this map is a true and correct copy of the map recorded in Book 22 Pages 36 to 47 Records of set my hand and affixed

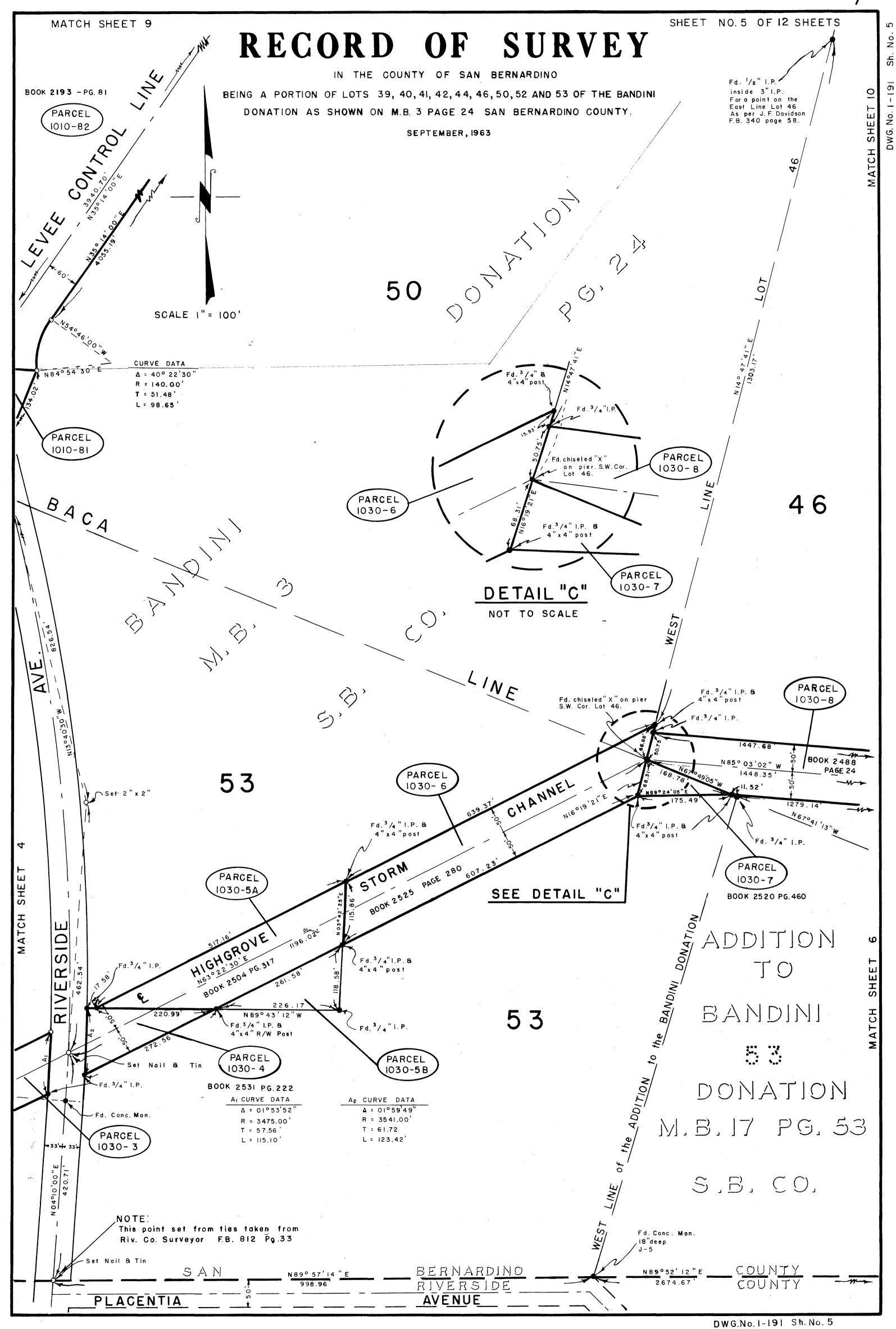
J. W. Abbey, County Surveyor B Ex-Officio

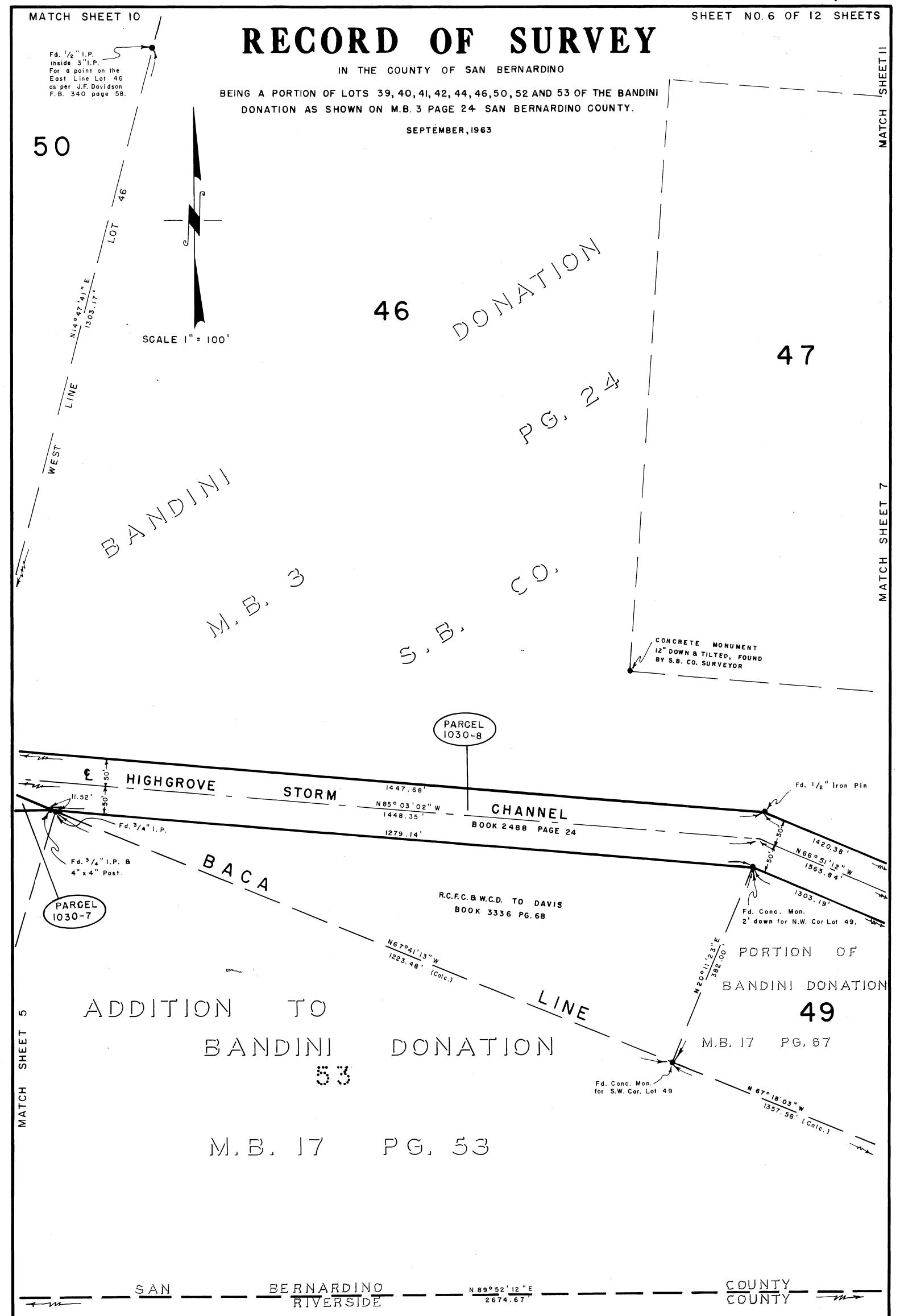
Sh. No. I DWG. No. 1-191

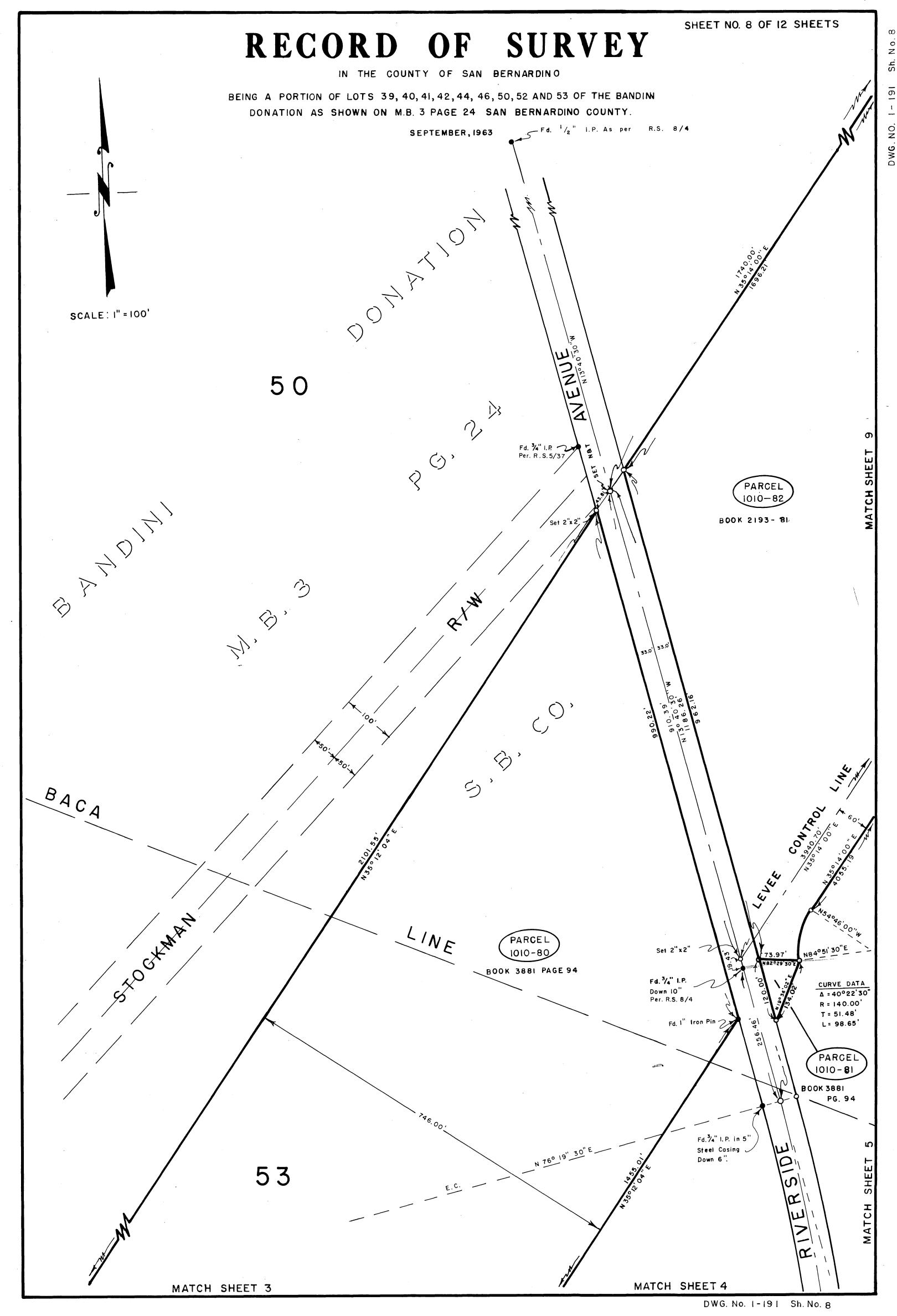


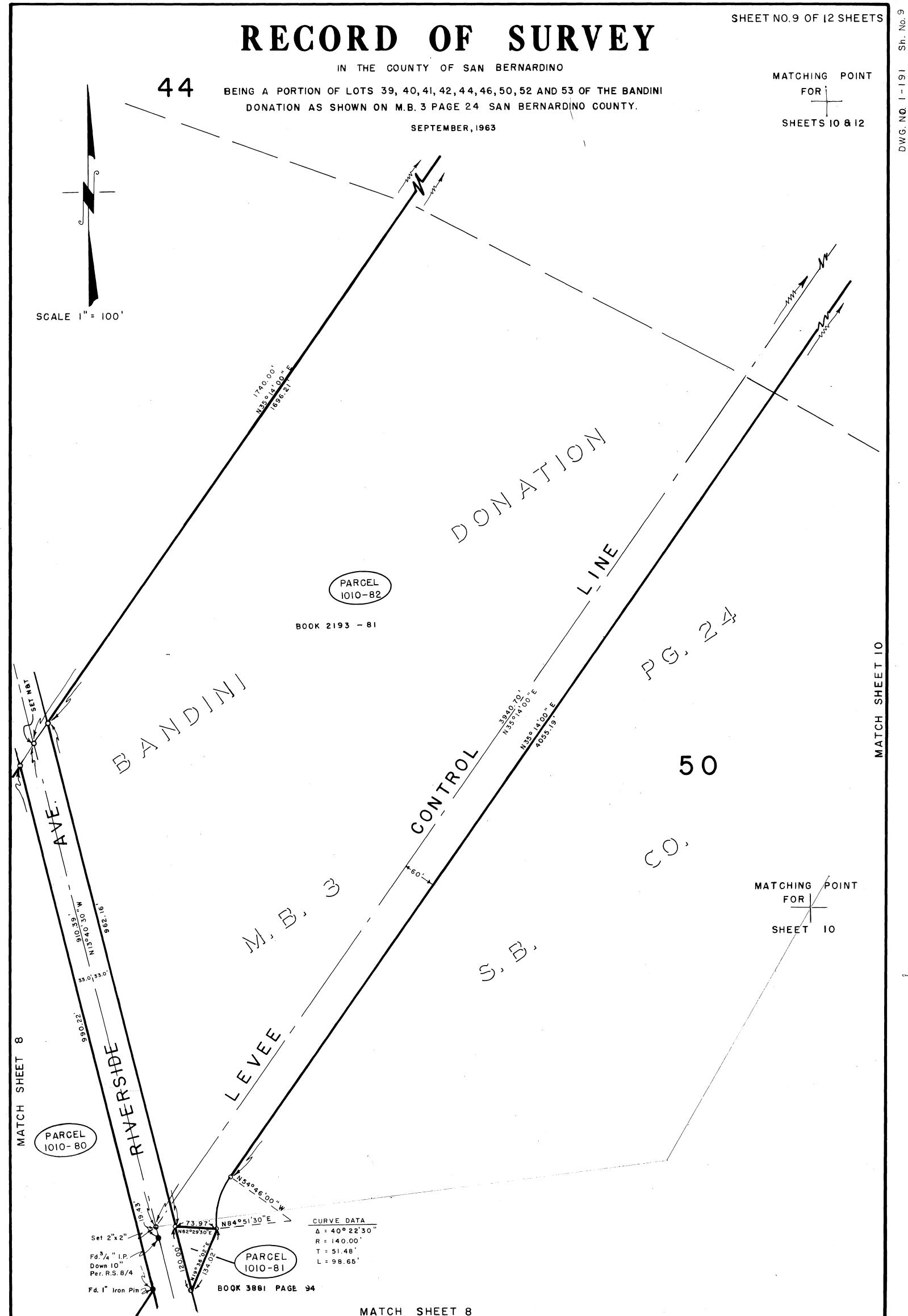


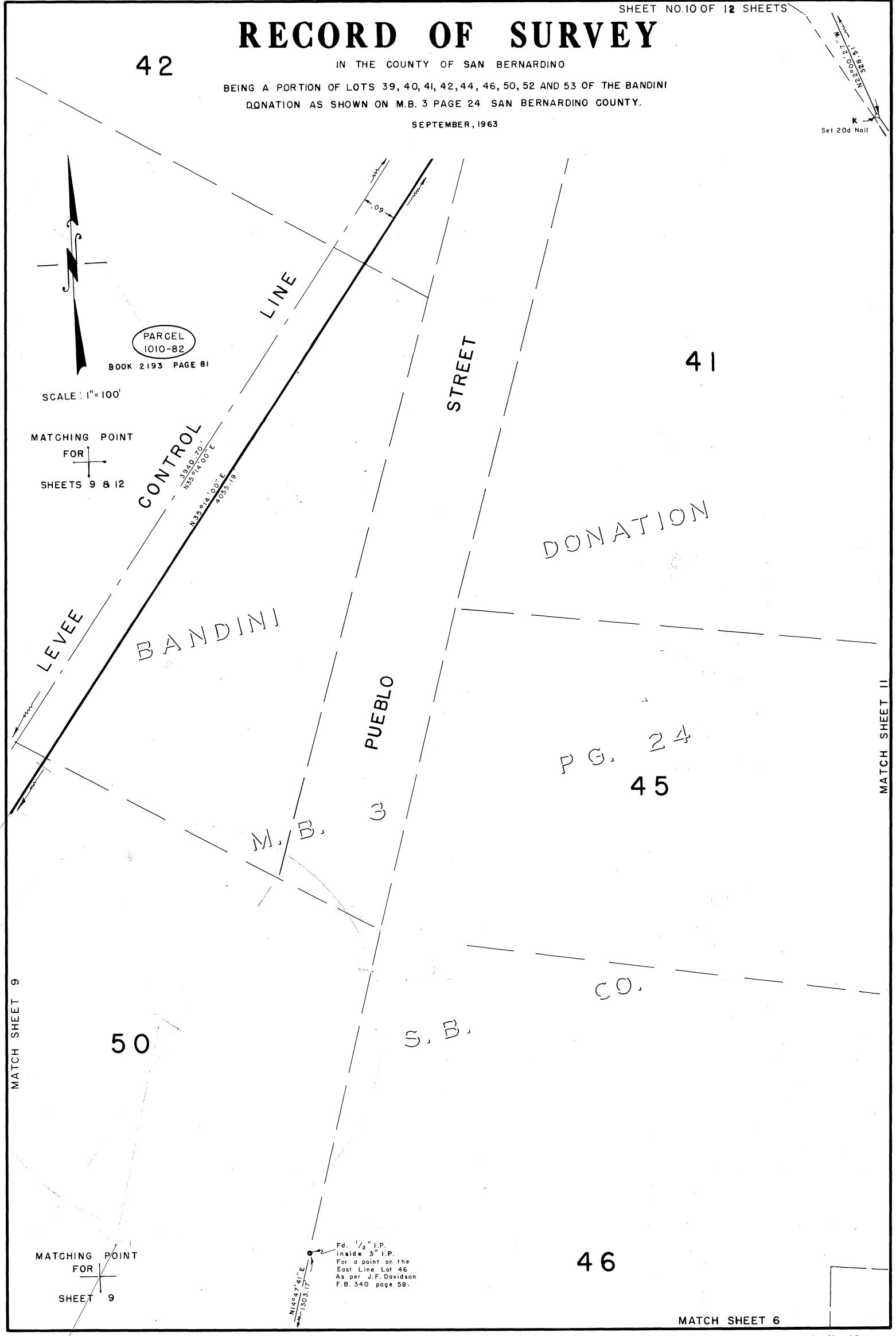












DWG No. 1-191 Sh. No. 10

DWG. No. 1-191 Sh. No. 11

i. ji